Welcome aboard

We provide public transit services by subway/elevated rapid transit train service (the 'L' system) and bus service throughout Chicago and many neighboring communities.

This map and guide focuses on the Downtown Chicago area. It generally shows routes that run all day and/or in seasons where the city sees its most visitors. Many hotels and major attractions are highlighted.

For a complete system map that includes all year-round services, including rush-hour and commuter services, see our full Bus & 'L' train map.

All maps and service information are also available on our website at transitchicago.com.

Information in other languages

¡Le damos la bienvenida! Si desea información en su idioma sobre cómo utilizar el transporte público, visite nuestro sitio web

Witaj! Aby dowiedzieć się, jak korzystać z transportu publicznego w swoim języku, odwiedź naszą stronę

欢迎您!请访问我们的网站,以您的母语查阅公交系统 的搭乘信息

Maligayang pagdating! Bisitahin ang aming website para sa impormasyon sa pagsakay sa pampublikong sasakyan

Willkommen! Für Informationen zum öffentlichen Nahverkehr in Ihrer Sprache besuchen Sie bitte unsere Webseite

ようこそ! 公共交通機関のご乗車方法の案内を日本語 でご覧になるには、ウェブサイトをご覧ください

ยินดีต้อนรับ! โปรดเยียมชมเว็บไซต์ของเราสำหรับข้อมลการใช้ระบบขนส่ง สาธารณะเป็นภาษาของคณ

transitchicago.com/languages

Detailed transit information and customer service

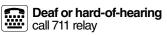
All CTA buses are accessible:

CTA buses "kneel" (lower) on request and have ramps at the front doors; anyone can ask for the ramp or bus to kneel.











Riding the 'L' (trains)

Riding 'L' trains and buses

The 'L' system consists of eight train lines that cross the city with fast, frequent daily service. The system is centered on downtown and has more than 140 stations serving many neighborhoods across the city and both major airports, directly.

All services run daily (except Purple Line Express service between Howard and Downtown Chicago), generally early morning through late evening. Free transfer is available between all 'L' lines, marked with linked dots on maps:

At all stations, staff are on duty to help you. Customer Assistance/Help Point call buttons are located near turnstiles and on platforms.

Maps are posted in each railcar and station to help you plan your trip; timetables are also posted in stations. Stations have signs at entrances to tell you what lines are available and to guide you to your train.





Howard

Trains are marked on the front and sides with their destination, and train and transfer information is announced on board.



Where to find 'L' lines that run downtown

95th

Some lines run via elevated tracks, some through subways:

Red Line	State Street Subway
	•

Blue Line Dearborn Street Subway

Brown Line Loop elevated

Green Line Loop elevated (along Wabash & Lake)

Orange Line Loop elevated

Purple Line Exp Loop elevated (see schedule)

Pink Line Loop elevated

Riding the bus

CTA buses stop at marked stops or stops with shelters throughout the city with blue and white bus stop signs.

Signs list the routes that stop there and a general description of where each route goes and the general times when buses run for each route listed on the sign.

When a bus approaches, be sure to check the sign on the front of the bus

to verify it's the route you want and it's going to the correct destination (drivers can also help answer questions about whether they will reach your stop). To board, flag the bus down and pay as you enter in the front.

cta bus stop

65 Grand

Paving fare

Fare on CTA buses and at 'L' stations is paid using our fare system, called Ventra. You can pay for yourself and up to 6 other people with any contactless credit card, cards loaded into Pay apps or a Ventra Card. Disposable Ventra Tickets are also available from vending machines in stations and select off-CTA locations like major regional rail (Metra, etc.) terminals. See Quick Fares for basic fare info.

Don't have a farecard or ticket? Contactless payments accepted at the fare reader—use a bankcard or Pay app for regular per-ride fares!

Accessibility

All CTA buses are accessible to people with disabilities, and more than 100 (>70%) of 'L' stations are accessible and marked as such on route and system maps. More at: transitchicago.com/accessibility

Get live arrivals with our trackers

Using our Bus Tracker or Train Tracker can help take the wait out of your trip and get the most of your time in the city. Information is available on our mobile-friendly website, in transit apps (including our Ventra app), on request by text message and on digital signs at many stations and stops:

4 95th Red Line	Due
26 103rd/Stony Island	6 min
60 Cicero/24th PI	7 min



'L' service overview

Quick reference

Line/route	Weekdays	Saturday	Sunday/hol.
Red Line Howard-Dan Ryan via downtown subway	All times	All times	All times
Blue Line O'Hare ⅓–Forest Park via downtown subway	All times	All times	All times
Brown Line Kimball-downtown via Loop elevated	early morning- late evening	early morning- late evening	early morning late evening
Green Line Harlem-Ashland/63rd- Cottage Grove via downtown	early morning- late evening	early morning- late evening	early morning late evening
Orange Line Midway 4-downtown via Loop elevated	early morning- late evening	early morning- late evening	early morning late evening
Purple Line Linden–Howard local shuttle service	early morning- late evening	early morning- late evening	early/mid morning- late evening
Purple Line Express Linden-downtown express, via Loop elevated	Weekday rush periods, only	At all other time Howard betwee shuttle and Red	en Purple Line
Pink Line 54th/Cermak–downtown, via Loop elevated	early morning- late evening	early morning- late evening	early morning late evening
Yellow Line Dempster-Skokie-Howard shuttle service	early morning- mid/late evening	early morning- mid/late evening	early morning mid/late evening

Use trip planners or visit transitchicago.com/schedules for detailed schedule information, alerts and other service details.

Quick fares

Fare type	Full	Reduced
'L' train fare	\$2.50	\$1.25
'L' train fare from O'Hare	5.00	1.25
Bus fare*	2.25	1.10
Transfers up to 2 add'l rides on CT. within 2 hours of a new far	A free	free
1-Day Pass (24 hrs)	5	
3-Day Pass (72 hrs)	15	

- Download the Ventra app to manage your Ventra Card's balance and passes. You can even add a Ventra Card to your device!
- Most above fares and passes are available with Ventra Cards. Regular per-ride fares also valid when using contactless ii).
- Vending machines in every CTA 'L' station sell new Ventra Cards and also limited-use/disposable tickets (Single-trip, 1-Day, etc.).
- 1 *If using cash/coin directly on bus, full fare is \$2.50 or \$1.10 reduced—exact change required, transfers not available.
- Visit transitchicago.com/fares for full details on CTA fares, special fare programs (reduced, student, etc.) and more.

From the Loop

Attraction	Take bus or train:
Art Institute, Chicago Cultural Ctr.	Short walk from most buses and all rail lines
Chinatown	Red Line train (toward 95th/Dan Ryan) in the State Street Subway south to Cermak-Chinatown & or bus 62 South on State
DuSable Museum	4 south on Michigan (starts at Randolph)
Huntington Bank Pavilion at Northerly Island Park	146 south on State or 130 (Memorial Day weekend thru Labor Day) east on Jackson
Garfield Park Conservatory	Green Line train (toward Harlem) on the Loop 'L' west to Conservatory-Central Park Drive &
Guaranteed Rate Field (White Sox)	Red Line train (toward 95th/Dan Ryan) in the State Street subway south to Sox-35th & or Green Line train (toward Cottage Grove or Ashland/63rd) south to 35th-Bronzeville-IIT &
360 Chicago (formerly Hancock Observatory)	10, 146, or 147 north on State; 151 north John on Dearborn; norh on Michigan
Lincoln Park Zoo	151 north on Dearborn or 156 north on LaSalle
McCormick Place Wintrust Arena (Chicago Sky)	3 south on Michigan or Green Line (toward Cottage Grove or Ashland/63rd) south to Cermak-McCormick Place &
Museum Campus**	146 south on State, or 130 (Memorial Day weekend thru Labor Day) east on Jackson
Museum of Science & Industry	6 or 10 south on State or 28 (weekday rush hour east on Jackson. Check schedules online for 10 and 28 hours
Navy Pier	29 north on State or 124 east on Washington
North Michigan Avenue	10, 146, or 147 north on State, 151 north on Dearborn, or 3 north on Michigan
River North & Old Town areas	22 or 36 north on Dearborn
Soldier Field (Bears, Chicago Fire)	146 south on State
Union Station	7, 126, or 151 west on Adams
United Center (Bulls, Blackhawks)	19 or 20 west on Madison
Willis (Sears) Tower	7, 126 or 151 west on Adams
Wrigley Field (Cubs)	Red Line train (toward Howard) in the State Street subway north to Addison &

From North Michigan Avenue

Attraction	Take bus or train:
Art Institute, Chicago Cultural Ctr.	3* or 147 south on Michigan
Guaranteed Rate Field (White Sox)	Red Line train (toward 95th/Dan Ryan) in the State Street subway south to Sox-35th &
Lincoln Park Zoo	151 north on Michigan
McCormick Place Wintrust Arena (Chicago Sky)	3* south on Michigan
Museum Campus**	146 south on Michigan
Museum of Science & Industry	10 south on Michigan. Check schedules online for 10 and 28 hours. Otherwise, 6 west on Wacker at Michigan.
Navy Pier	66 east on Chicago or 29, 65 east on Illinois
Willis (Sears) Tower/Union Station	151 south on Michigan
State Street Shopping	10, 146, 151 or 157 south on Michigan
Soldier Field (Bears, Chicago Fire)	146 south on Michigan
Wrigley Field (Cubs)	Red Line train (toward Howard) in the State Street subway north to Addison &

* Starts at Superior

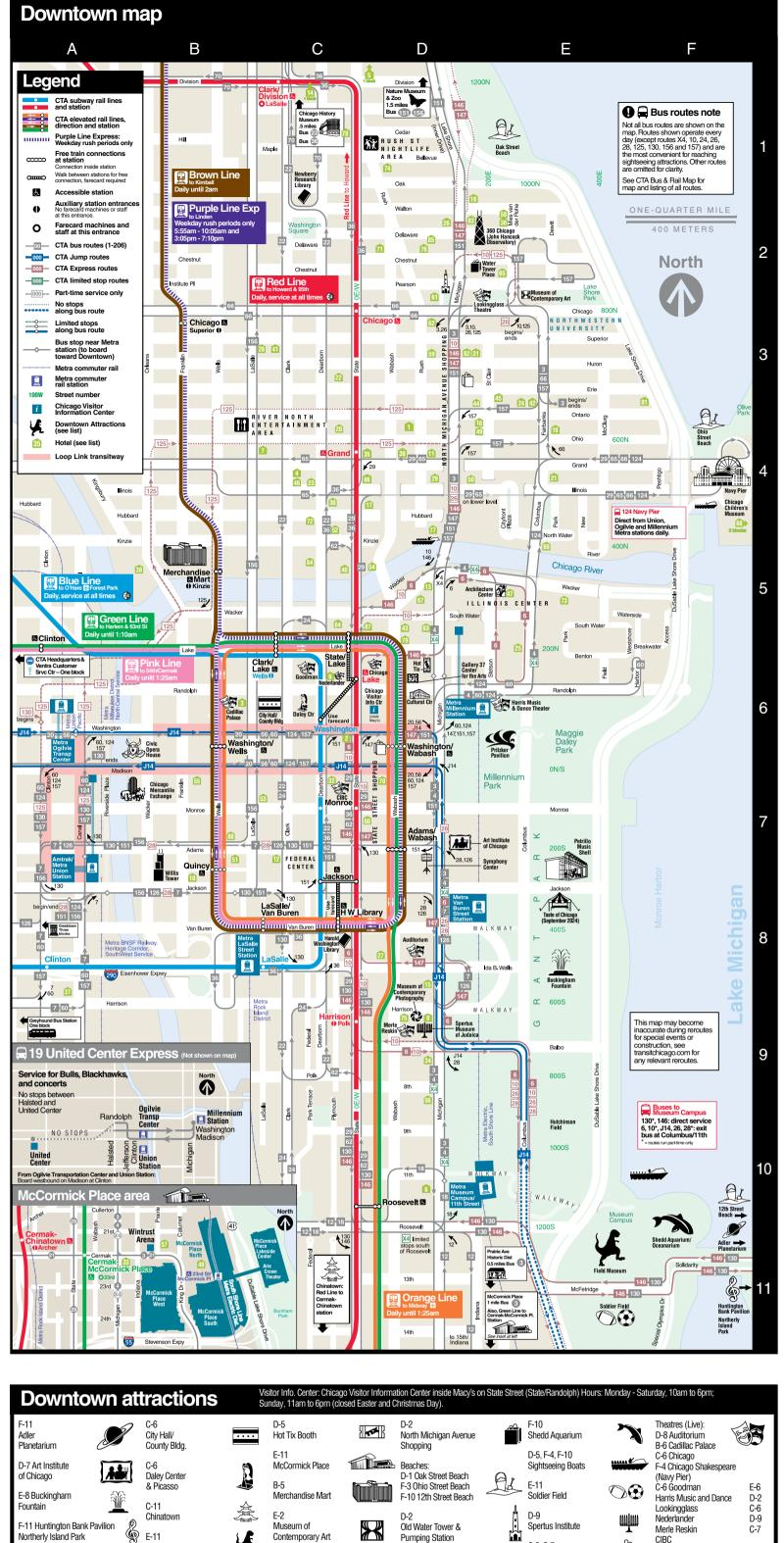
Downtown sightseeing by transit

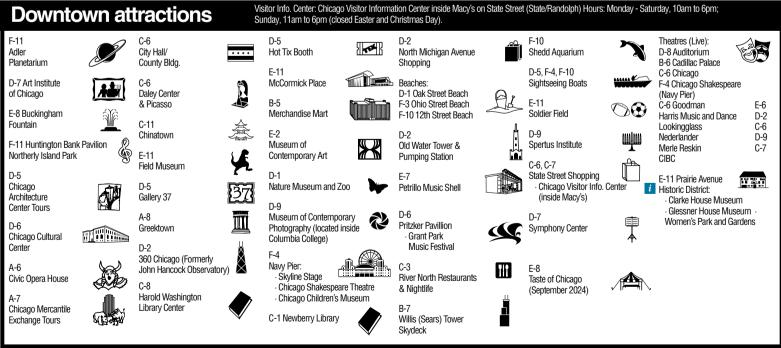
August 2024





^{**} Adler Planetarium/Field Museum/Shedd Aquarium/Soldier Field





Alphabetical list of downtown hotels 11 21C Museum Hotel Chicago, D-4 23 Fairfield Inn & Suites (Ilinois St.), C-4 45 Hyatt Centric Chicago Mag Mile, D-3 67 Royal Sonesta (Downtown), D-5 2 The Alise, C-6 24 Fairfield Inn & Suites (Ontario St.), E-3 46 Hyatt Place (River North), C-4 68 Sable at Navy Pier, F-4 3 Allegro Chicago, B-6 25 Fairmont Chicago, Millennium Park, E-6 471 Hyatt Regency Chicago, D-5 69 Sheraton Grand (Riverwalk), E-4 Aloft Hotels (River North), C-4 26 Four Seasons Hotel Chicago, D-2 48 Hyatt Regency McCormick Place, B-11 70 The Silversmith Hotel, D-7 6 Ambassador Chicago, D-1 27 HI Chicago Hostel, C-8 49 Inn of Chicago, D-4 Sofitel (Magnificent Mile), D-2 Best Western Grant Park Hotel, D-10 28 The Godfrey Hotel, C-3 10 InterContinental Chicago, D-4 72 SpringHill Suites Marriott (River North), C-5 Best Western River North Hotel, C-4 29 The Gwen, D-4 51 JW Marriott, B-7 73 Swissotel Chicago, E-5 8 The Blackstone Hotel, D-9 52 Kinzie Hotel, C-5 74 Thompson Hotel, C-1 30 Hampton Inn Suites Downtown (Illinois). C-4 75 Travelodge Downtown Hotel, D-9 Cambria Hotel Chicago Loop, C-6 31 Hampton Inn & Homewood Suites (Huron), D-3 53 The Kimpton Gray Hotel Chicago, C-7 10 Canopy by Hilton Chicago Central Loop, B-8 32 Hampton Inn Majestic, C-7 54 The Langham, D-4 Tremont Chicago Hotel, D-2 1 Chicago Marriott Downtown Hotel, D-4 33 Hampton Inn at McCormick Place, (See McCormick Place) 55 LaQuinta, B-7 77 Trump International Hotel & Tower Chicago, D-5 12 Club Quarters/Central Loop, B-7 78 Viceroy Hotel, C-1 34 Hilton Chicago, D-9 156 Le Méridien Essex Inn, D-9 13 Club Quarters/River Hotel, D-5 79 Virgin Hotels Chicago, D-4 35 Hilton Garden Inn (Mag Mile), C-4 Marriott Marquis Chicago, (see McCormick Pl.) 14 Claridge House, C-1 36 Hilton Suites Chicago Mag Mile, D-2 58 Millennium Knickerbocker Chicago Hotel, D-2 80 W Chicago City Center, B-7 15 Congress Plaza Hotel, D-8 1 Holiday Inn & Suites, A-8 69 Omni Chicago Hotel, D-3 81 W Chicago Lake Shore, F-3 16 Courtyard by Marriott Mag. Mile, D-3 38 Holiday Inn Chicago (Wolf Pt.), A-5 60 Palmer House Hilton, D-7 82 Warwick Allerton, D-3 17 Courtyard by Marriott Downtown/River North. C-4 83 The Westin Michigan Avenue, D-2 39 Homewood Suites by Hilton, D-4 611 Park Hyatt Chicago, D-2 84 The Westin River North, C-5 18 Doubletree Hilton Chicago Mag Mile, E-4 40 Hotel Chicago, C-5 62 The Peninsula Chicago, D-3 19 The Drake Hotel, D-1 41 Hotel Felix, C-3 63 The Pendry, D-5 85 Whitehall Hotel, D-2 Embassy Suites Chicago (River North), C-4 64 Renaissance Chicago Hotel, C-5 42 Hotel EMC2, D-3 86 The Wit, C-5 43 Hotel LZ Chicago By Lotte, D-5 21 Embassy Suites Chicago (Lakefront), E-4 65 The Ritz-Carlton Chicago, D-2

66 The Royal Sonesta (River North), C-4

44 Hotel St. Clair (Mag Mile), D-3

22 Eurostars Mag Mile Hotel, C-3