


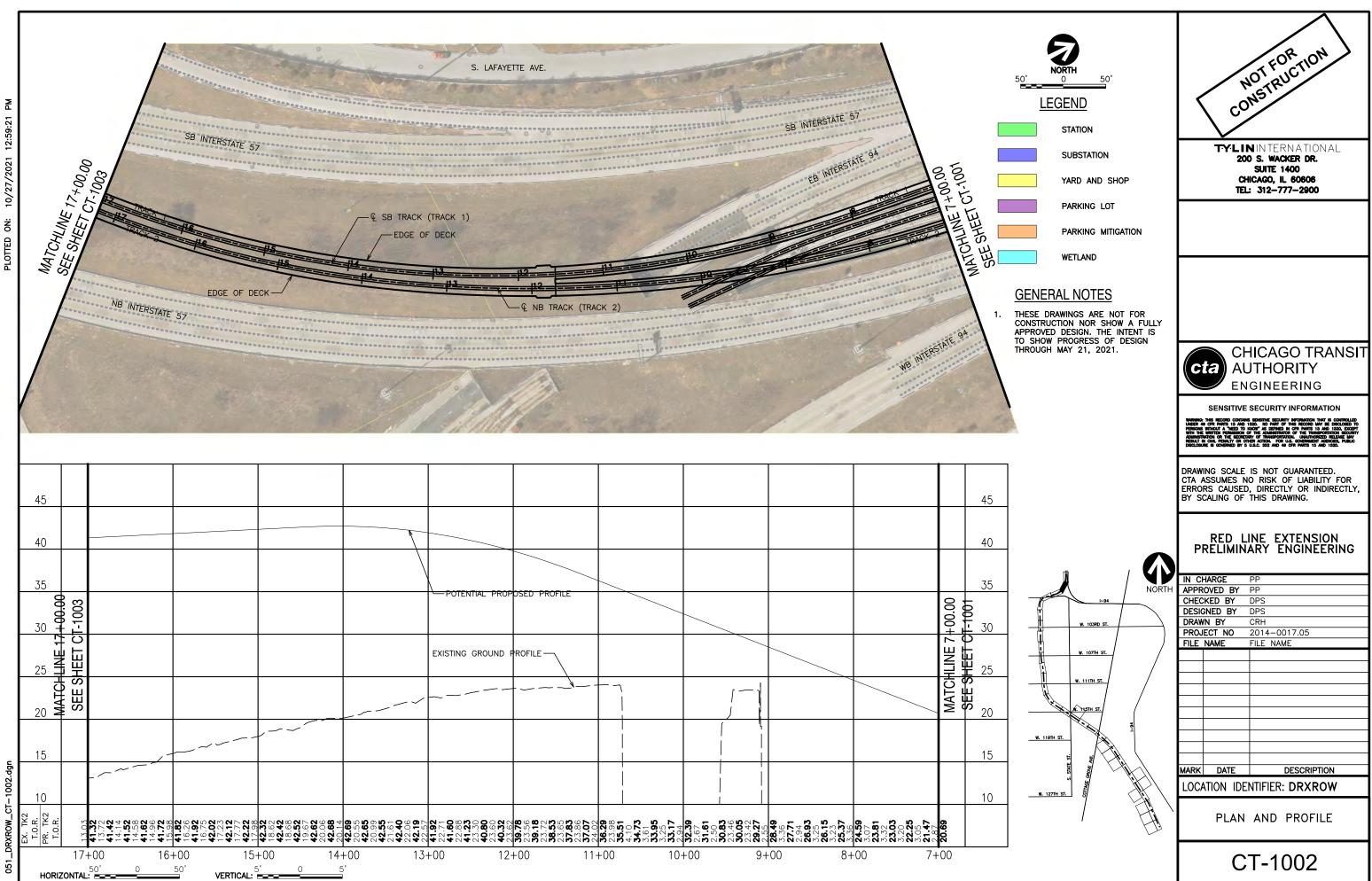
Attachment A - Plans and Profiles

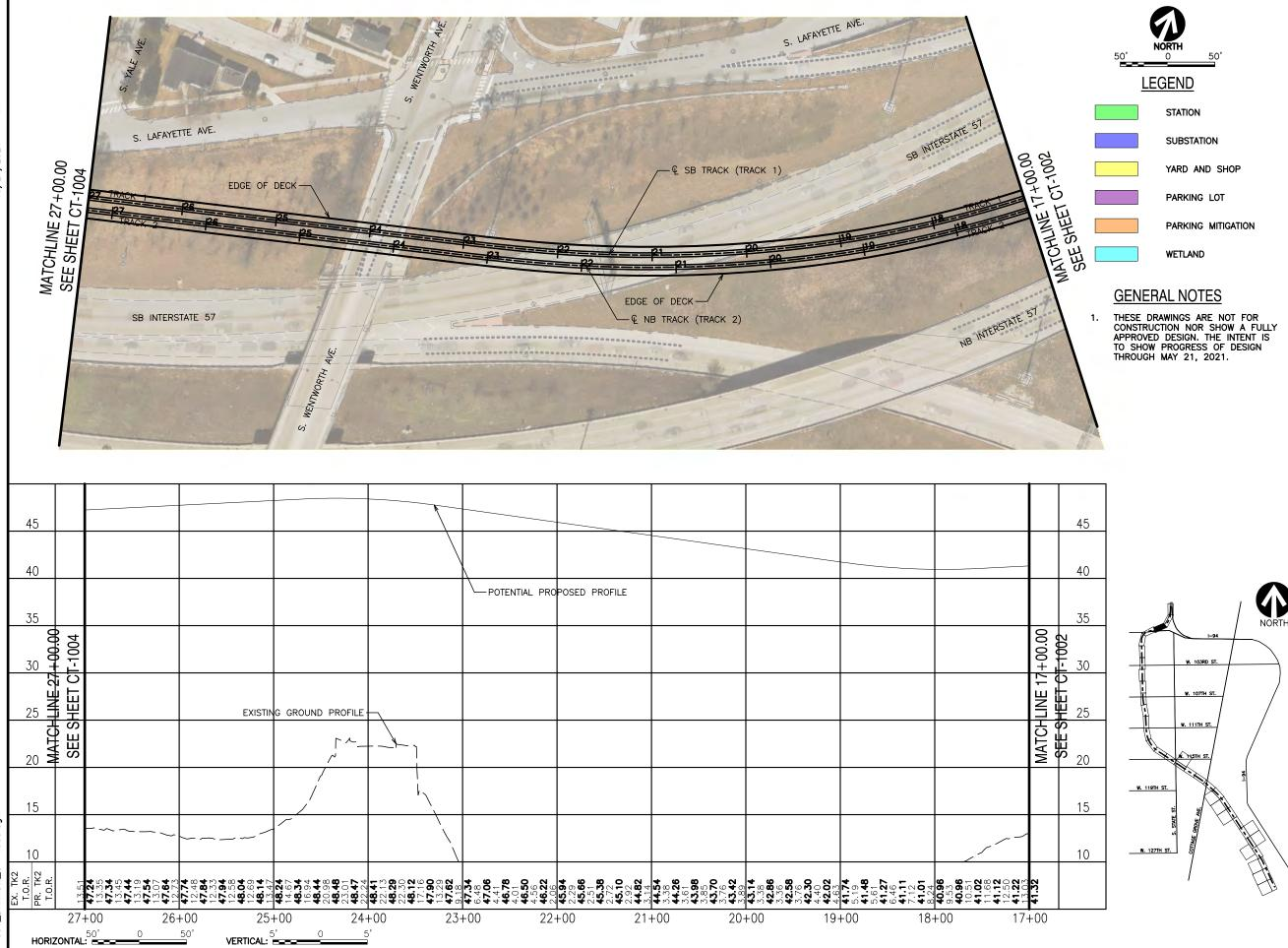




M 12:57:49 10/27/2021 ÿ PLOTTED

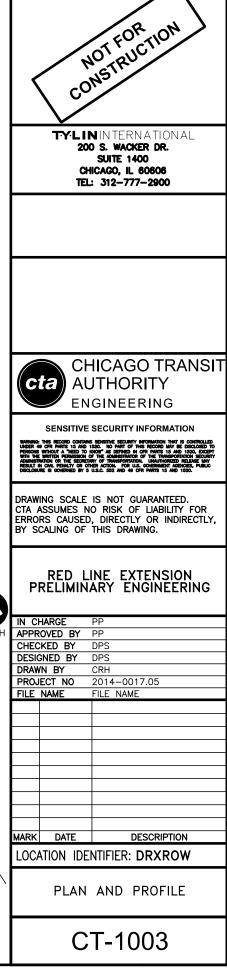


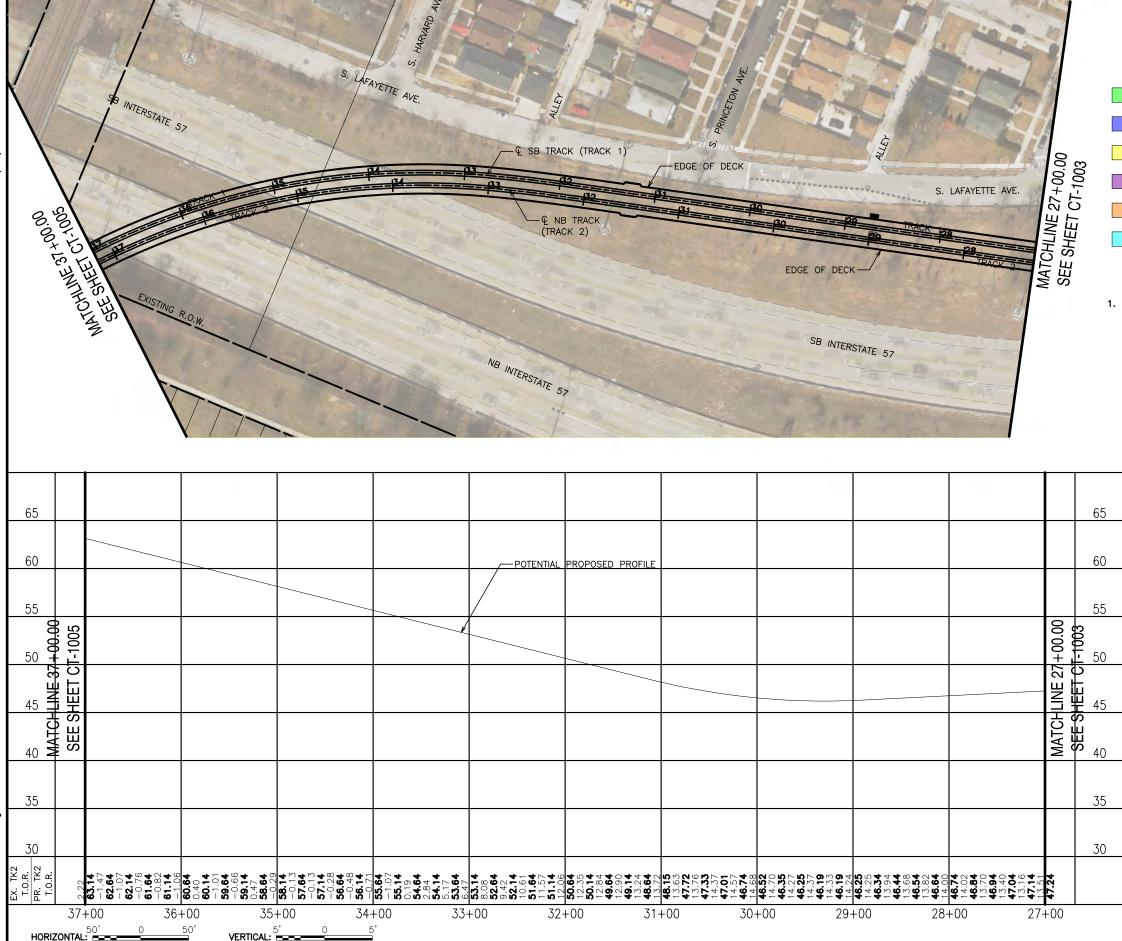




М 1:00:23 10/27/2021 ÿ PLOTTED (

1003.dgr 351





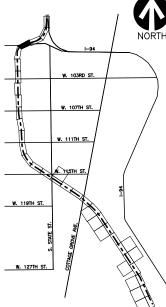
PLOTTED ON: 10/27/2021 1:01:08 PM

051_DRXROW_CT-1004.dgn



GENERAL NOTES

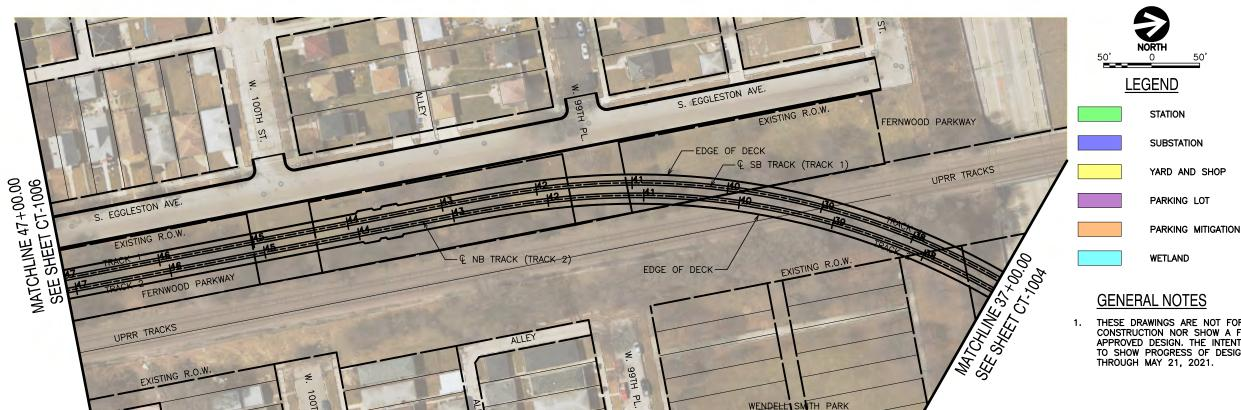




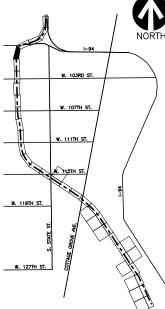


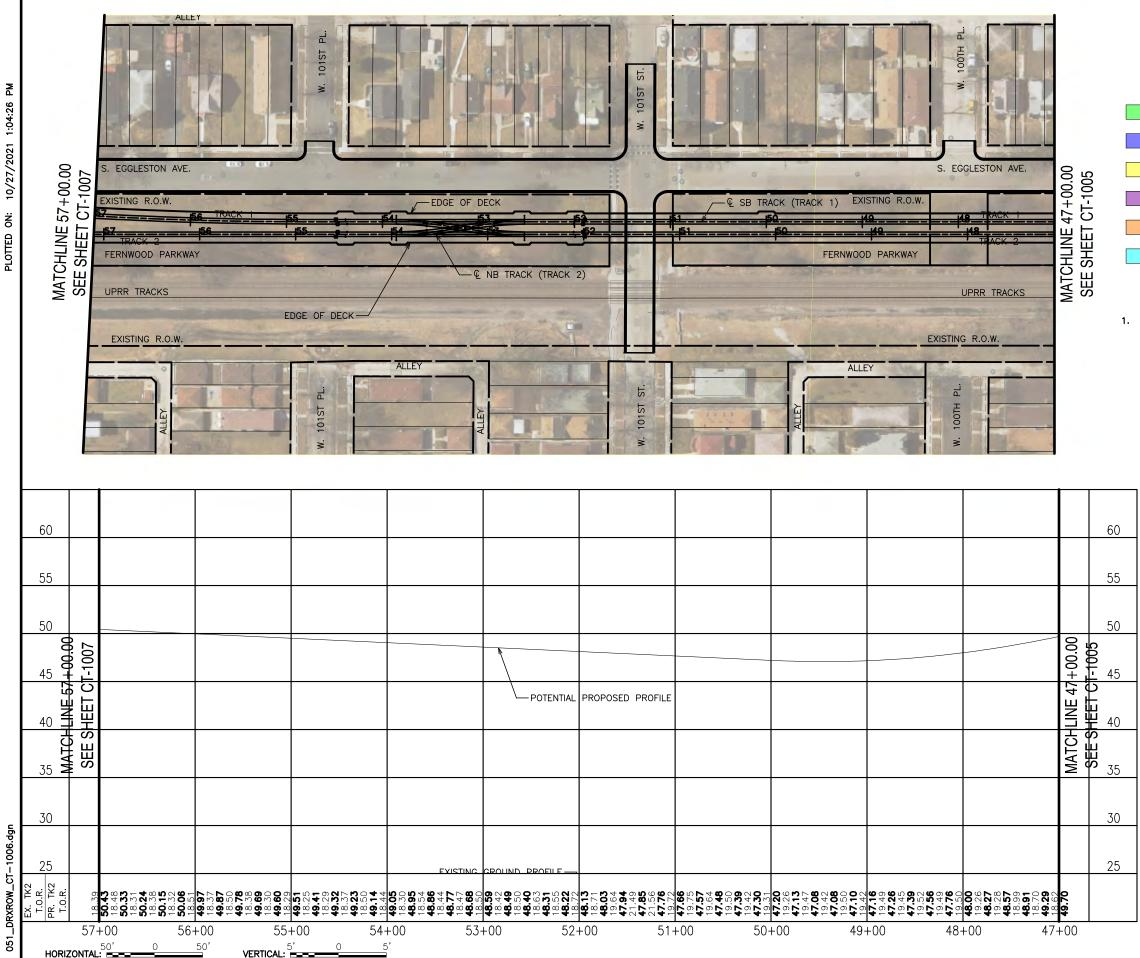
ALLEY ST. TOOTH													
70													70
65													65
60													60
55 -	T-1006											+00.00	1001- 55
50 F	HEET C					POTENTIAL	PROPOSED PROFILE						50 S
45 W	SEE SI											MATCH	45
40													40
35													35
EX. TK2 T.O.R. PR. TK2 T.O.R.	18.62	44 18.55 50.14 518.62 51.12 51.555	25.55 5.65 5.65 5.65 5.65 5.65 5.65 5.65	55.45 55.45 55.45 55.65 56.45 56.55 57.45 56.55 57.45 57.557	57.12 57.62 57.62 58.120	59.62 17.81 17.81 60.12 17.72 61.12 61.12 61.12 61.66 61.65	62.12 17.79 62.62 63.12 63.12 17.55 64.12 17.55 17.55	64.59 65.02 65.30 65.39 65.39 65.39 65.39 65.30 17.57 65.39 17.57 65.39 17.57 17.57 65.39 17.57 17.57 17.500	66.18 66.18 66.34 66.34 66.34 66.55 66.55 71 55 75 75 75 75 75 75 75 75 75 75 75 75	66.45 21.20 66.19 19.75 19.75 17.97 17.97 17.97	65.40 17.48 65.03 16.50 13.22 14.14 7.84 7.84 5.364	63.14	30
	47			+00 44								+00	

М 1:01:55 10/27/2021 Ň PLOTTED (









1:04:26 10/27/2021 ÿ PLOTTED

> 1006 351



GENERAL NOTES

THESE DRAWINGS ARE NOT FOR CONSTRUCTION NOR SHOW A FULLY APPROVED DESIGN. THE INTENT IS TO SHOW PROGRESS OF DESIGN THROUGH MAY 21, 2021.

W. 107TH ST

V. 111TH ST

1. 11,5TH S

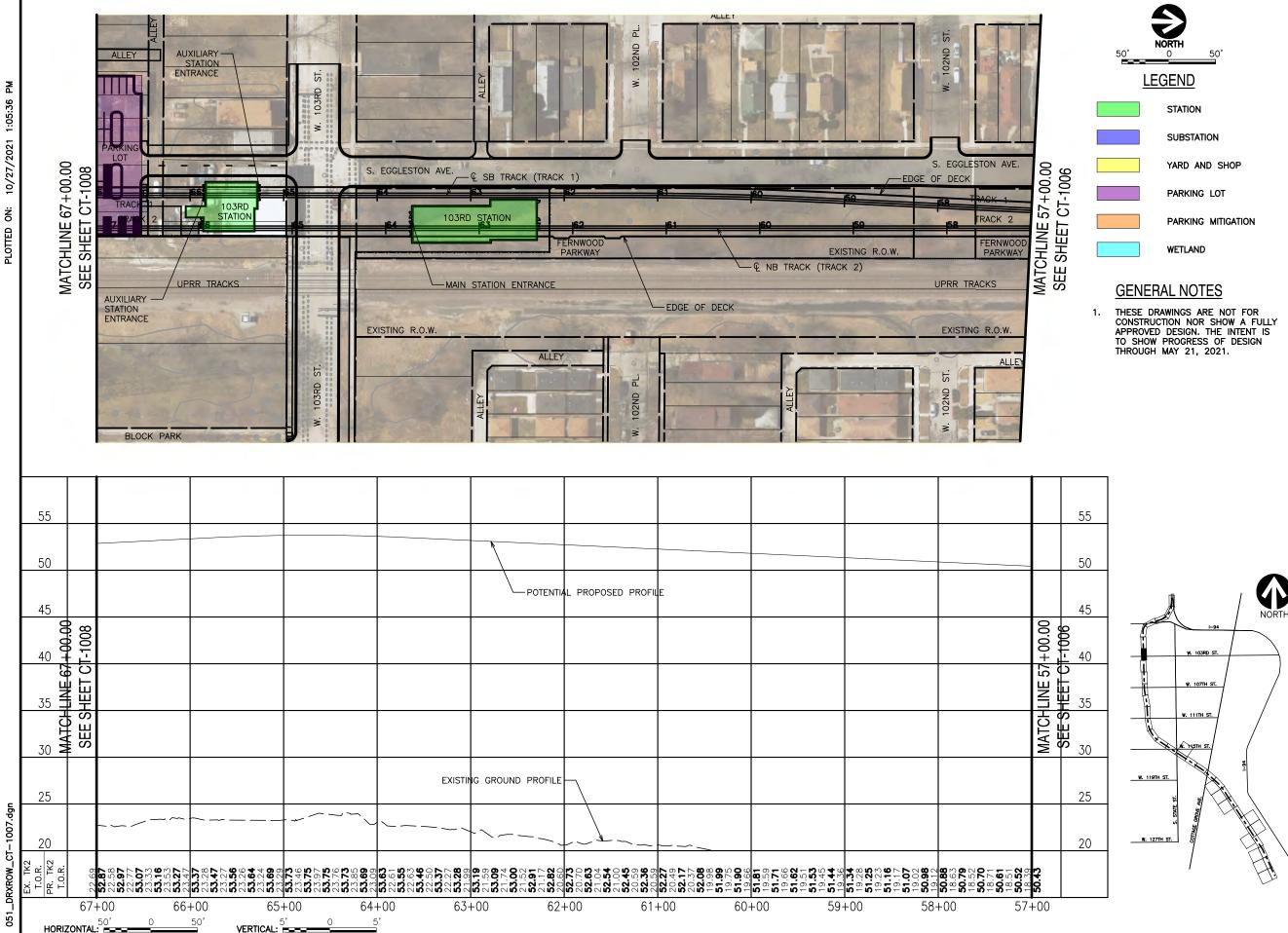
- H

× a

W. 119TH ST

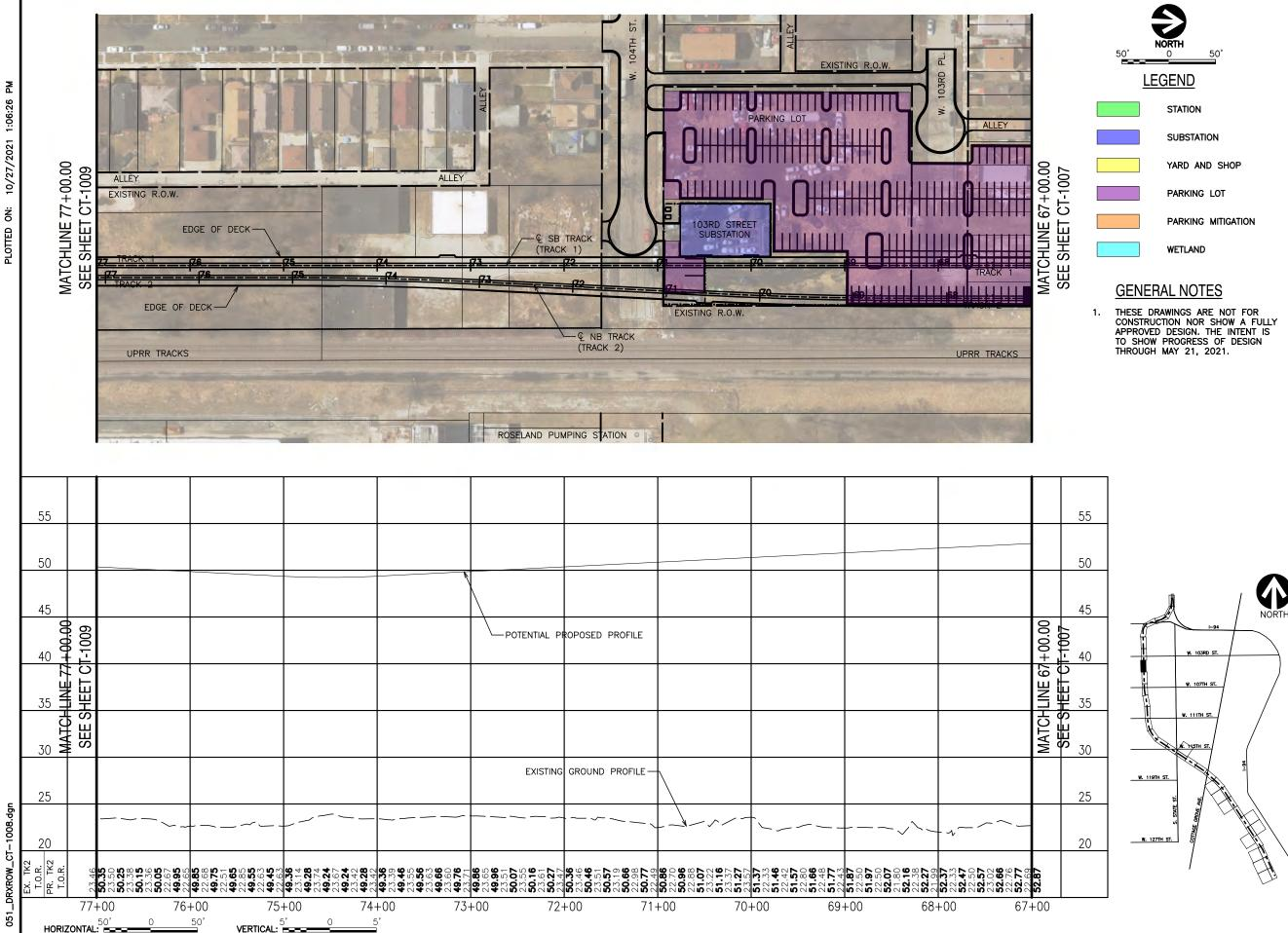
W. 127TH ST





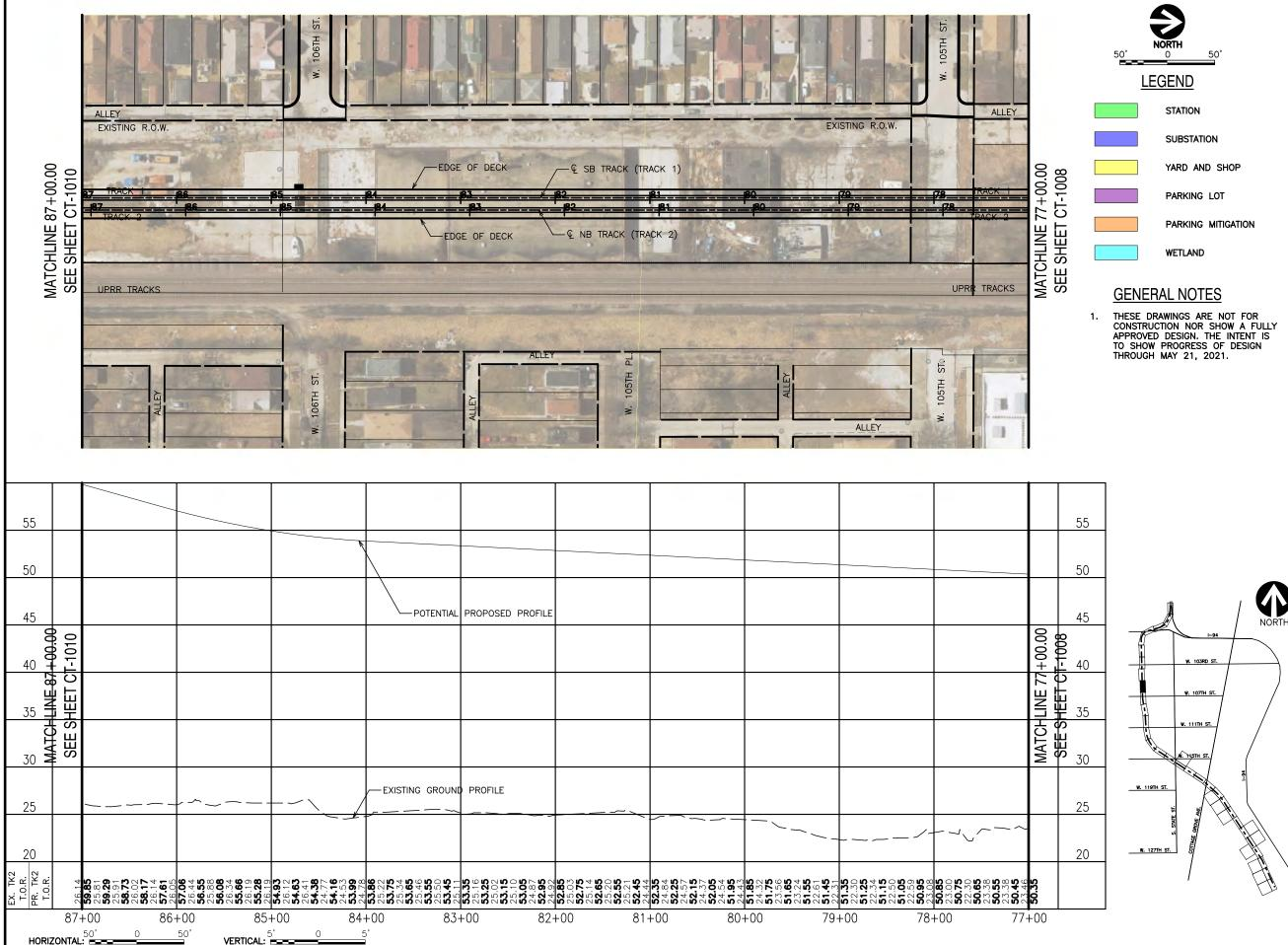
1:05:36 10/27/2021 ÿ PLOTTED





1:06:26 10/27/2021 ÿ PLOTTED



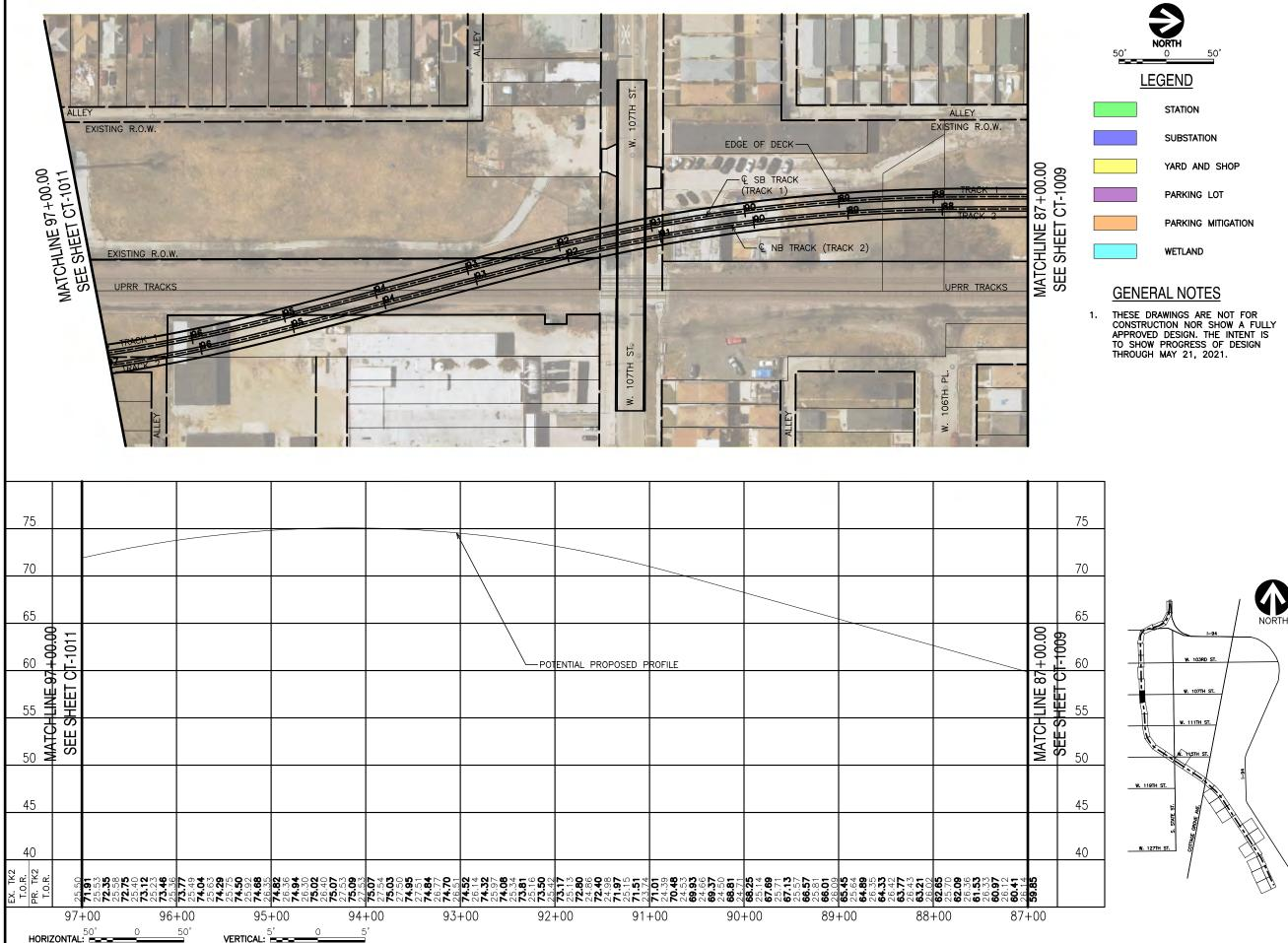


1:07:13 10/27/2021 ÿ PLOTTED

М

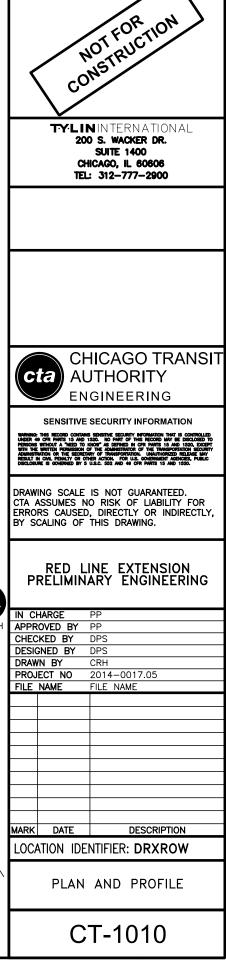
1009. 51

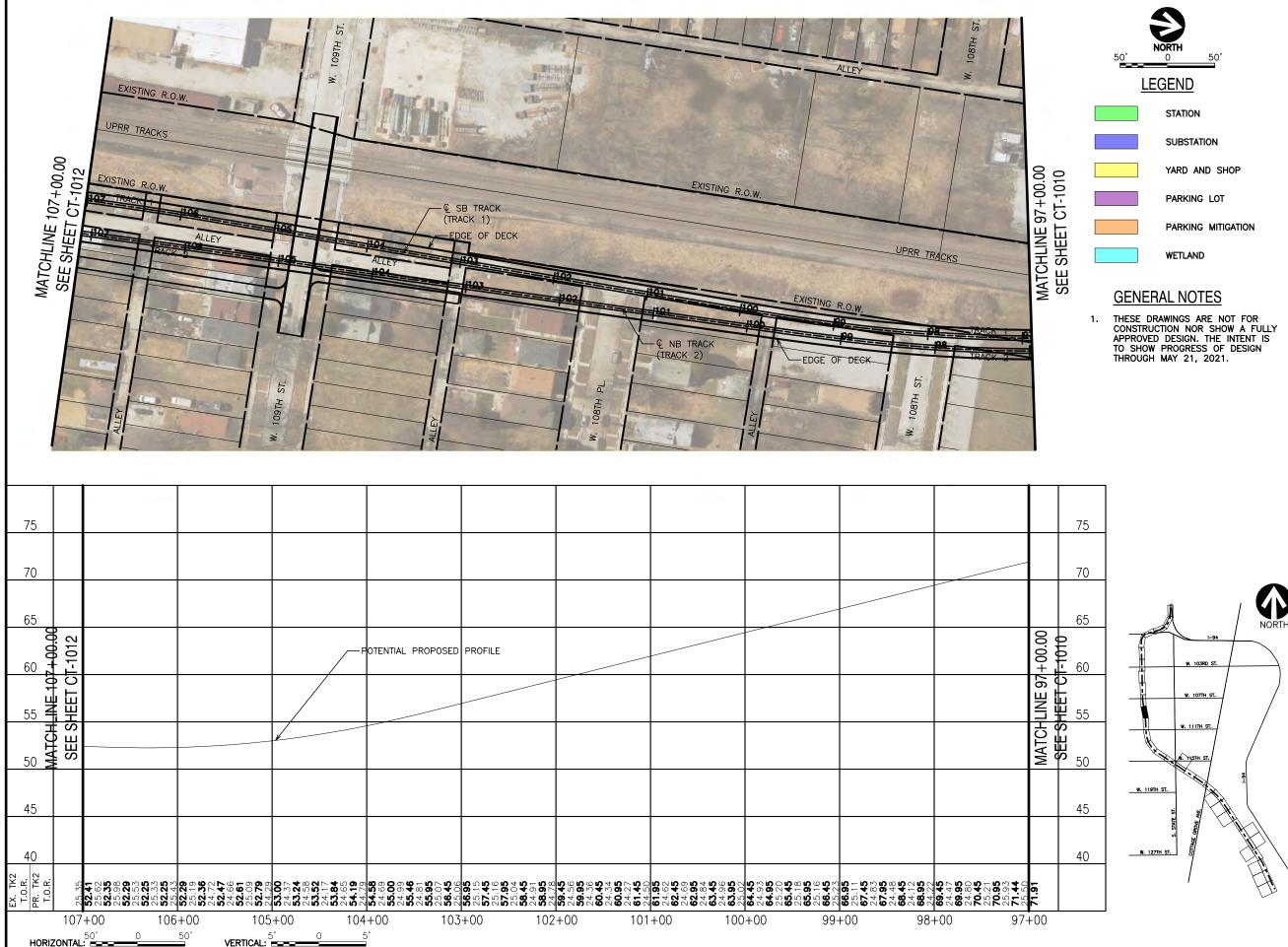




М 1:08:06 10/27/2021 ÿ PLOTTED (

-1010.dgn Ġ 51

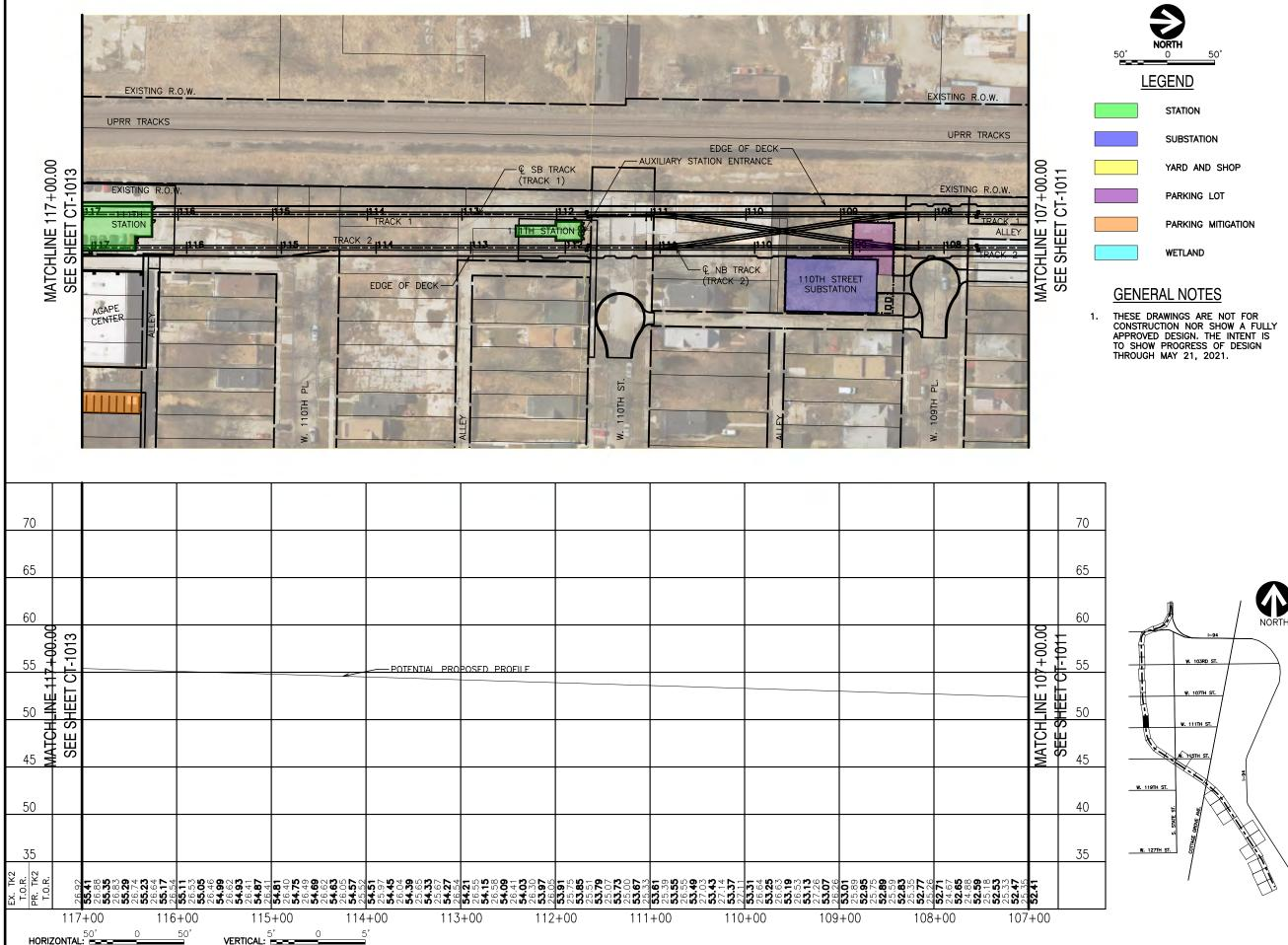




М 1:08:53 10/27/2021 Ň PLOTTED (

-1011.dgn 51



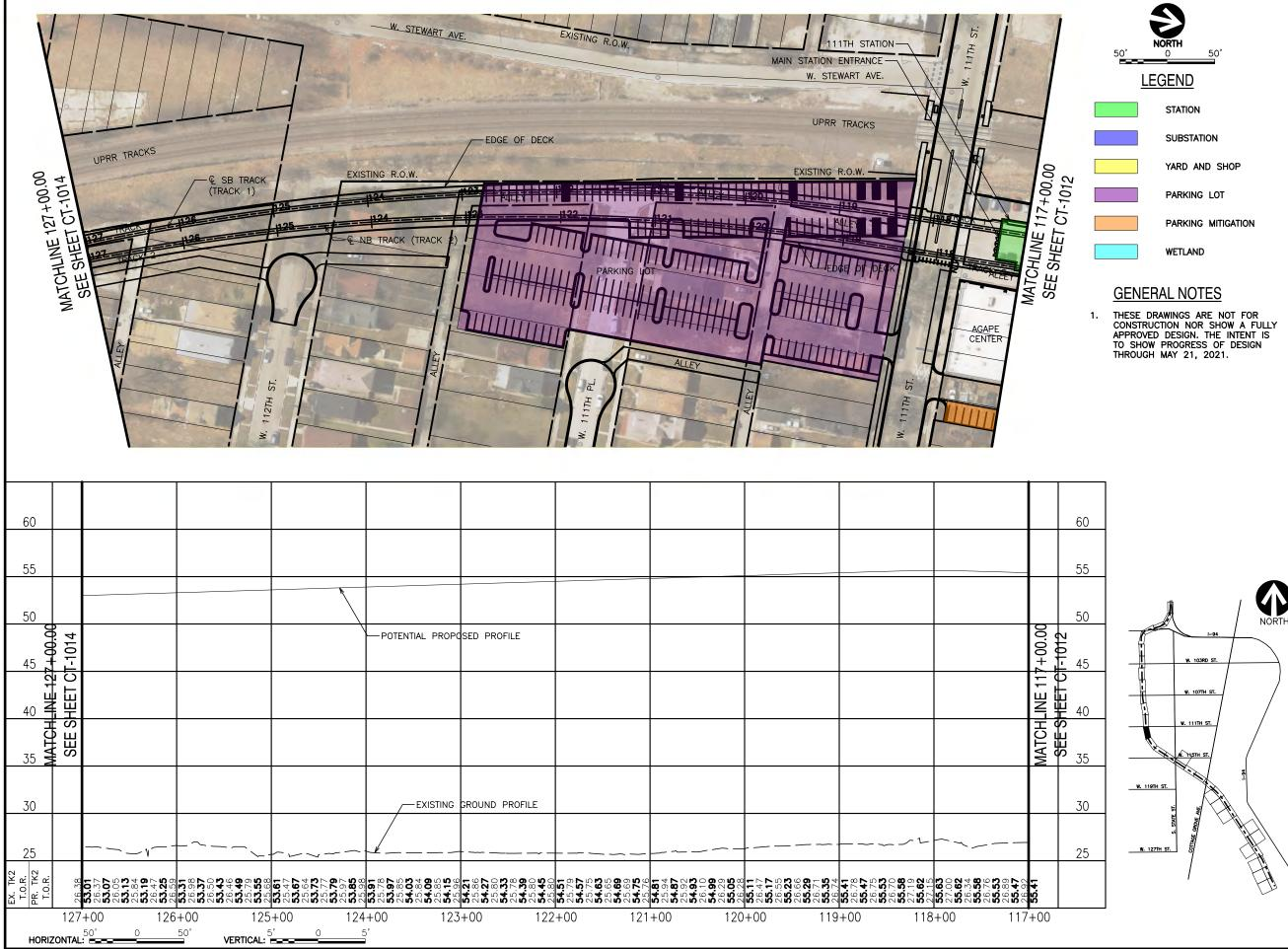


1:09:41 10/27/2021 ÿ PLOTTED

М

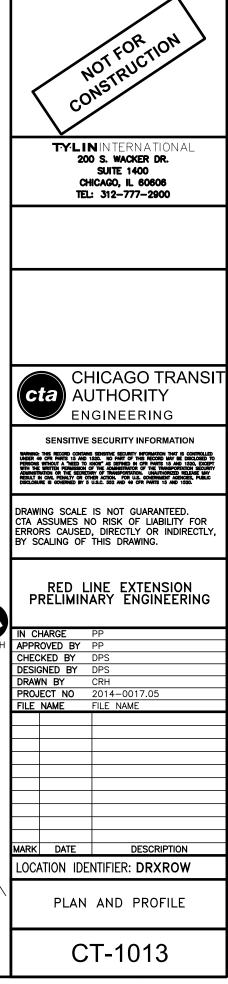
-1012.dgn Ч 351

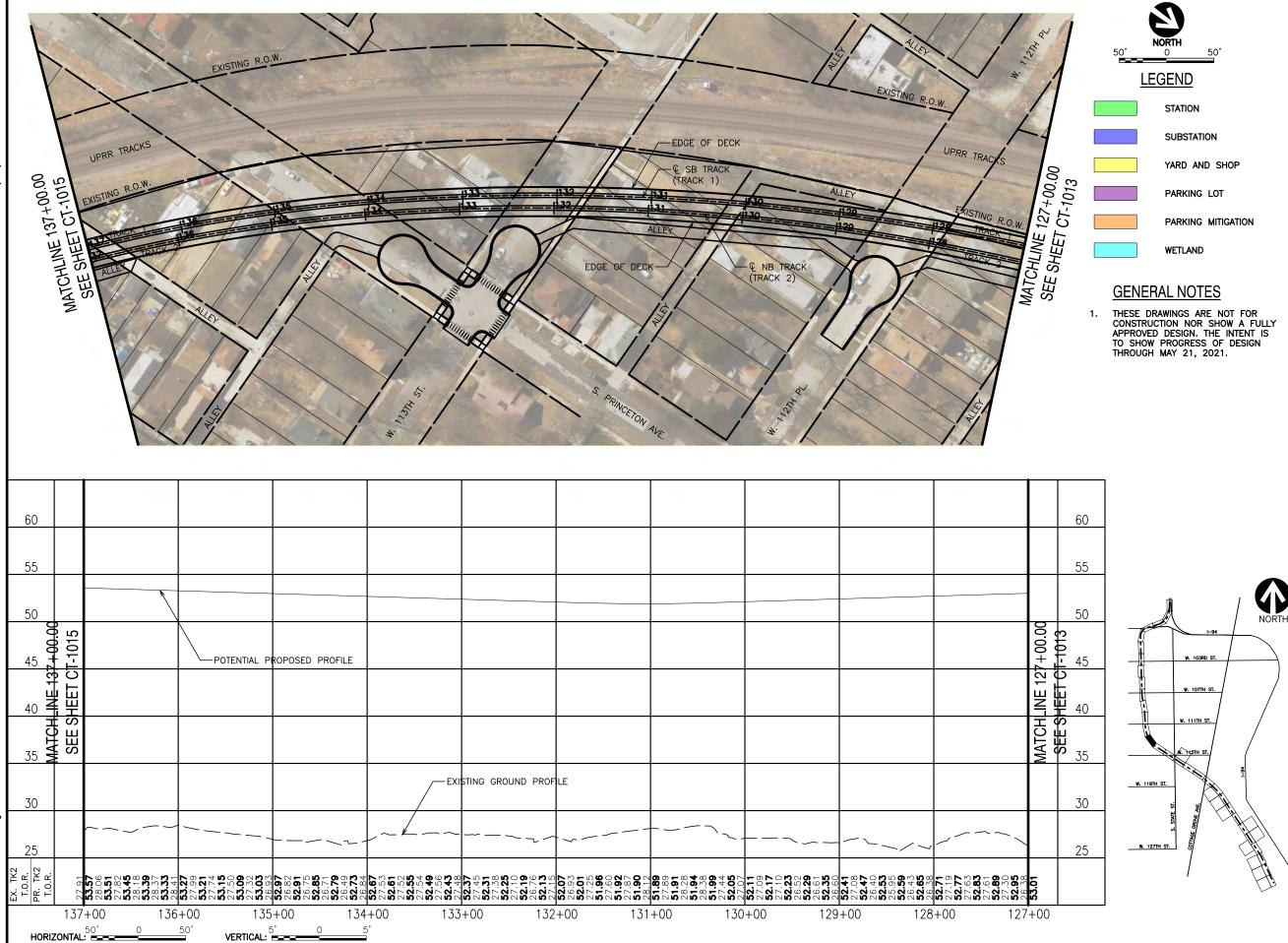




М 1:10:26 10/27/2021 ö PLOTTED (

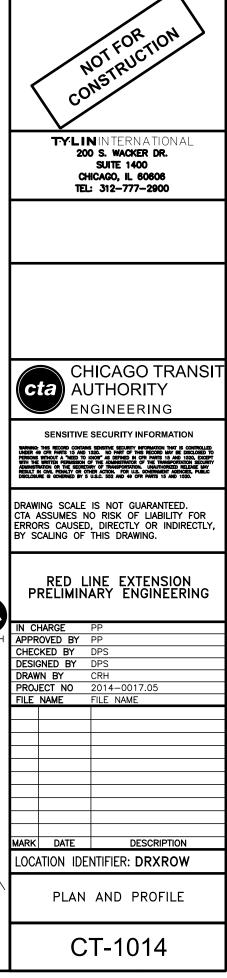
-1013.dgn 351






10/27/2021 1:11:13 PM ÿ PLOTTED

-1014.dgn 351





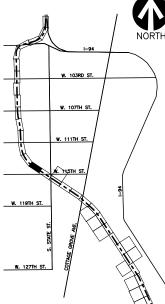
PLOTTED ON: 10/27/2021 1:14:19 PM

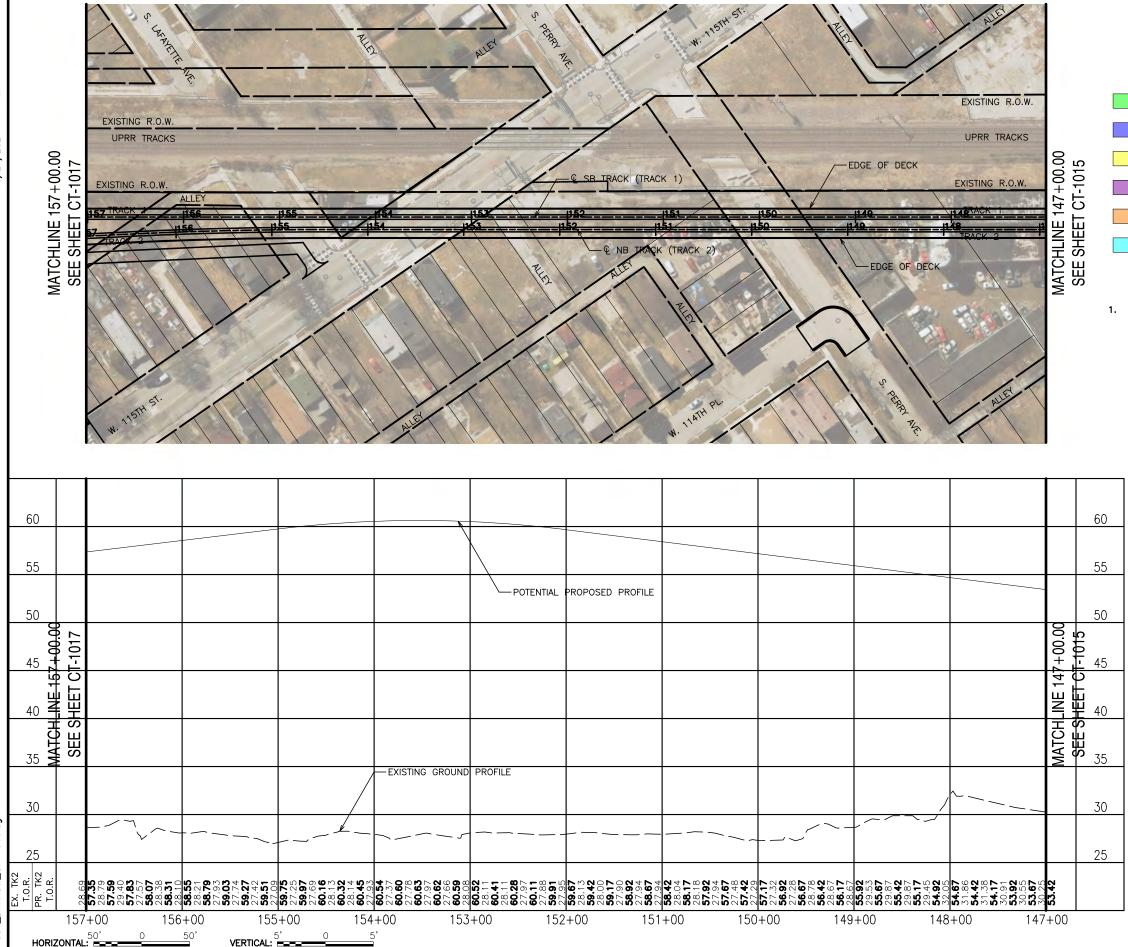
051_DRXROW_CT-1015.dgn



GENERAL NOTES





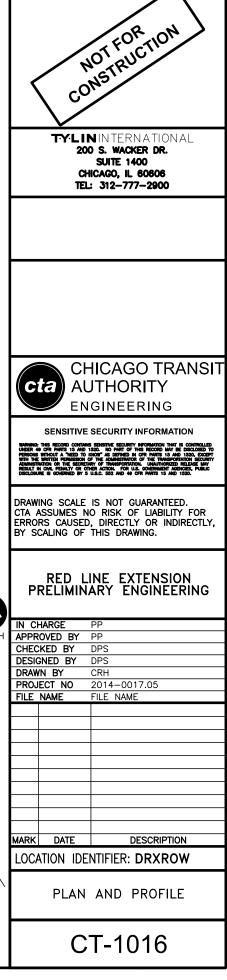


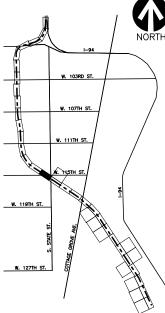
PLOTTED ON: 10/27/2021 1:15:12 PM

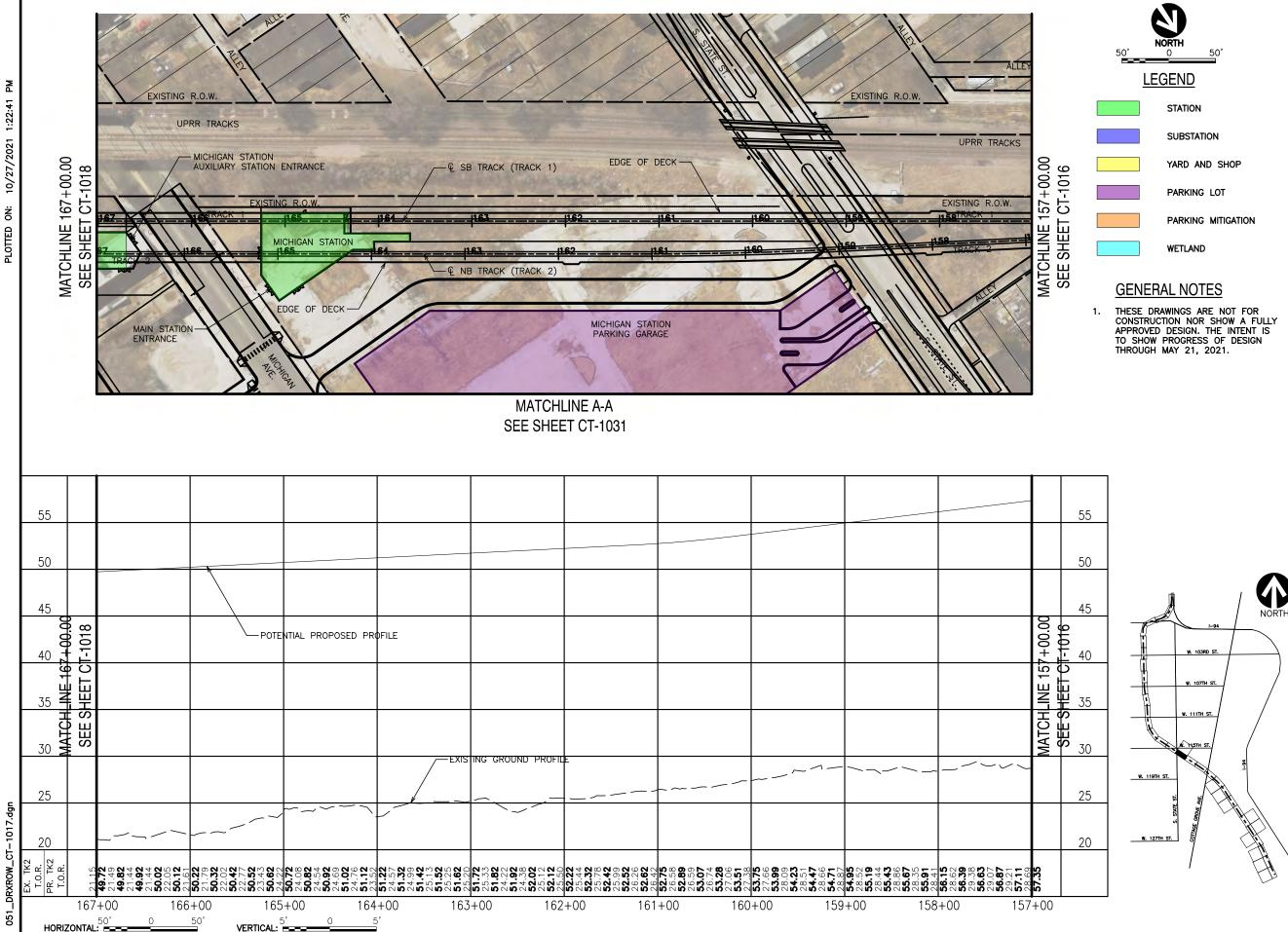
051_DRXROW_CT-1016.dgn



GENERAL NOTES








1:22:41 10/27/2021 ÿ PLOTTED

1017. 351





М 1:23:42 10/27/2021 ÿ PLOTTED

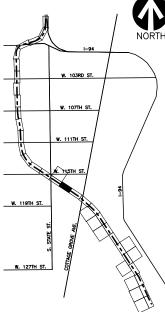
(s. . .


-1018.dgn 351



GENERAL NOTES





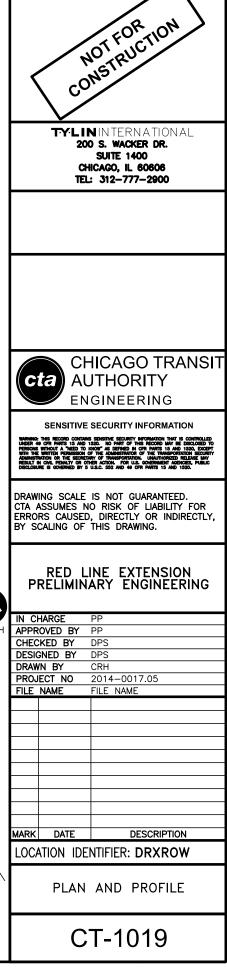


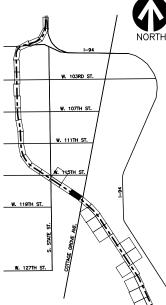
PLOTTED ON: 10/27/2021 1:24:23 PM


051_DRXROW_CT-1019.dgn



GENERAL NOTES







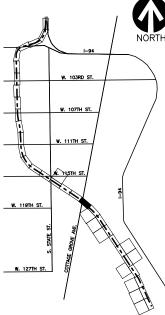
1:25:13 10/27/2021 ÿ PLOTTED

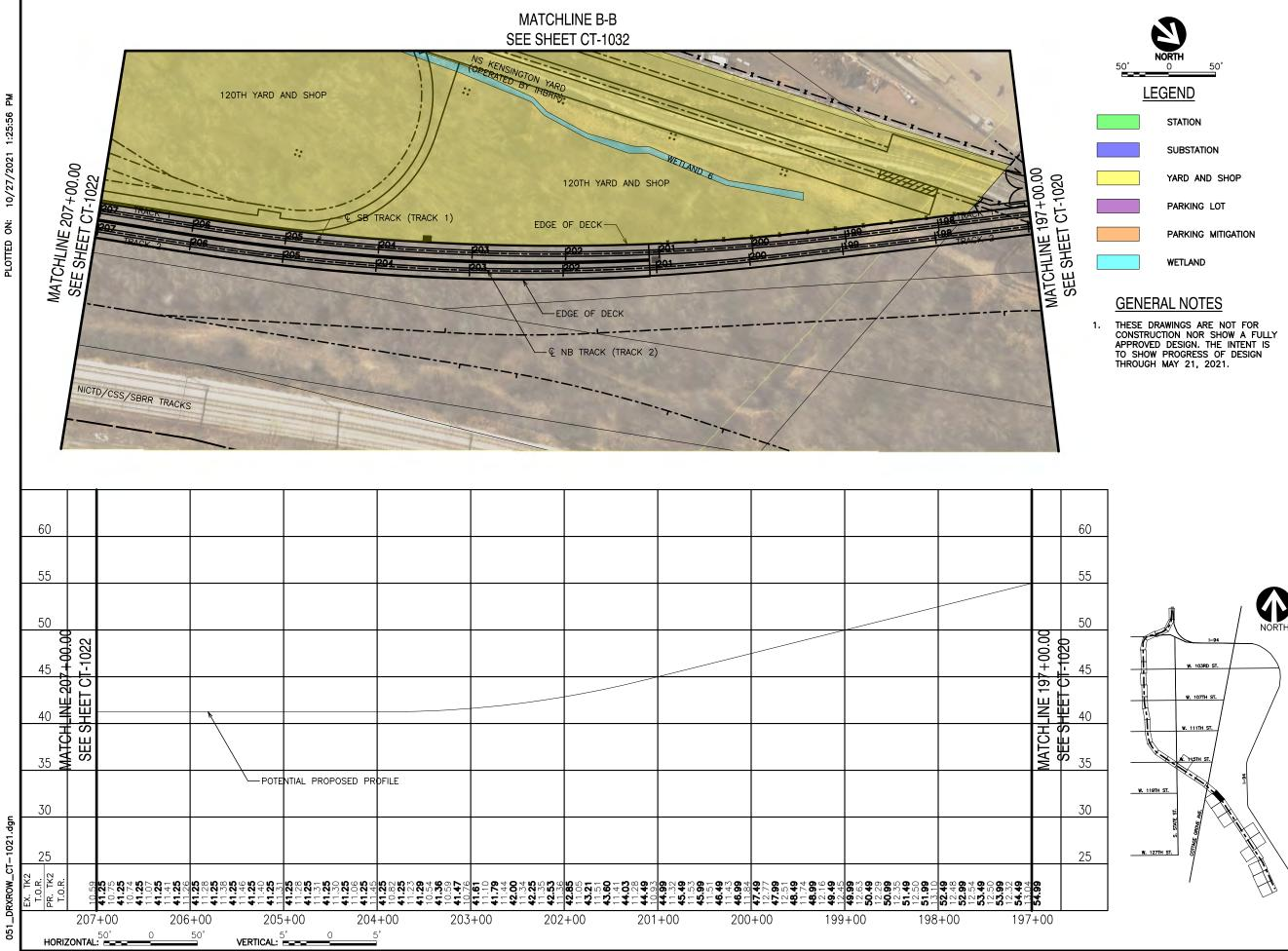
> 1020. 351



GENERAL NOTES








1:25:56 10/27/2021 ÿ PLOTTED






М 1:26:35 10/27/2021 ÿ PLOTTED

1022. 51





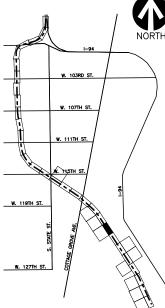
1:27:19 10/27/2021 ÿ PLOTTED

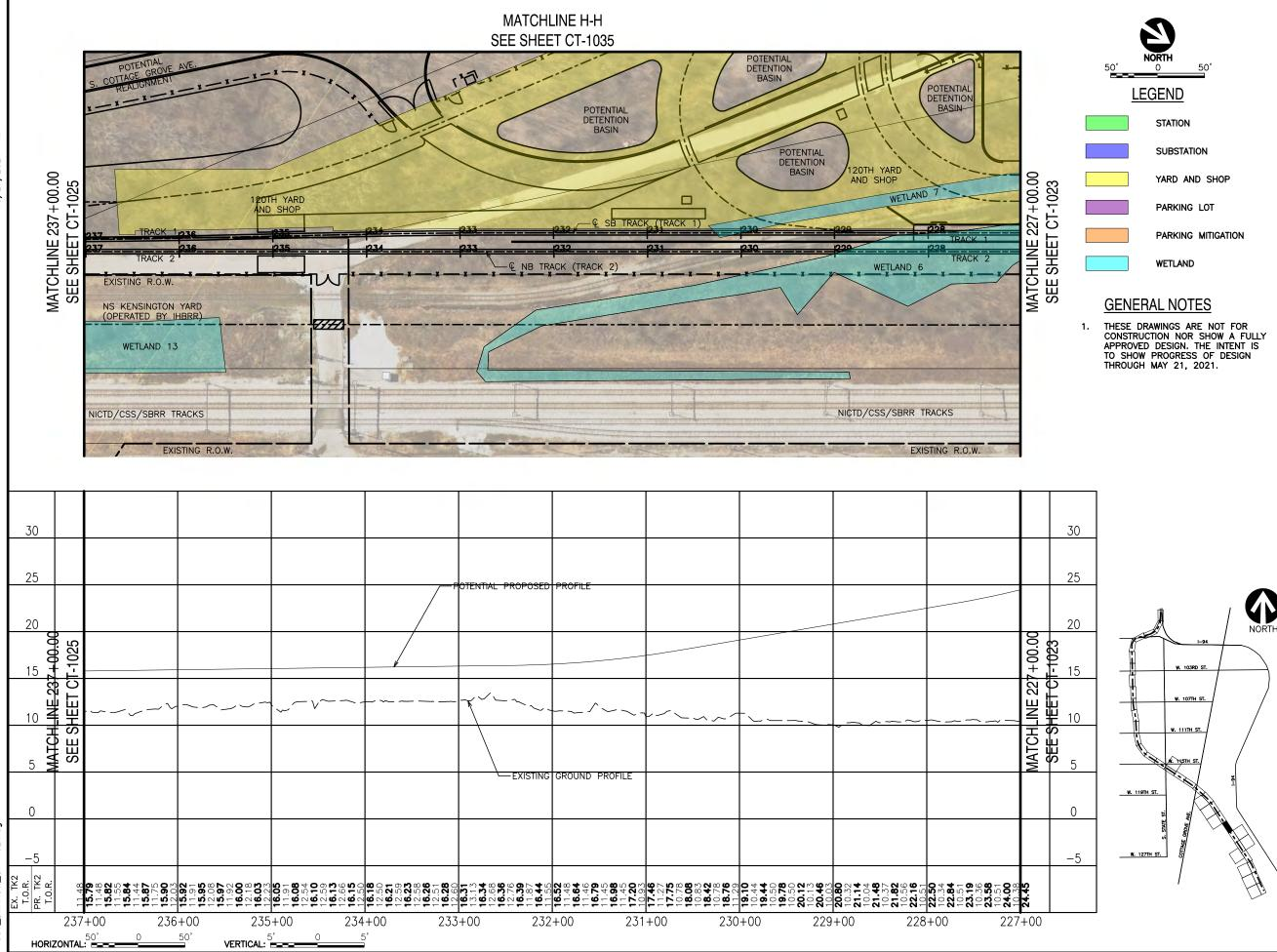
1023. 51



GENERAL NOTES








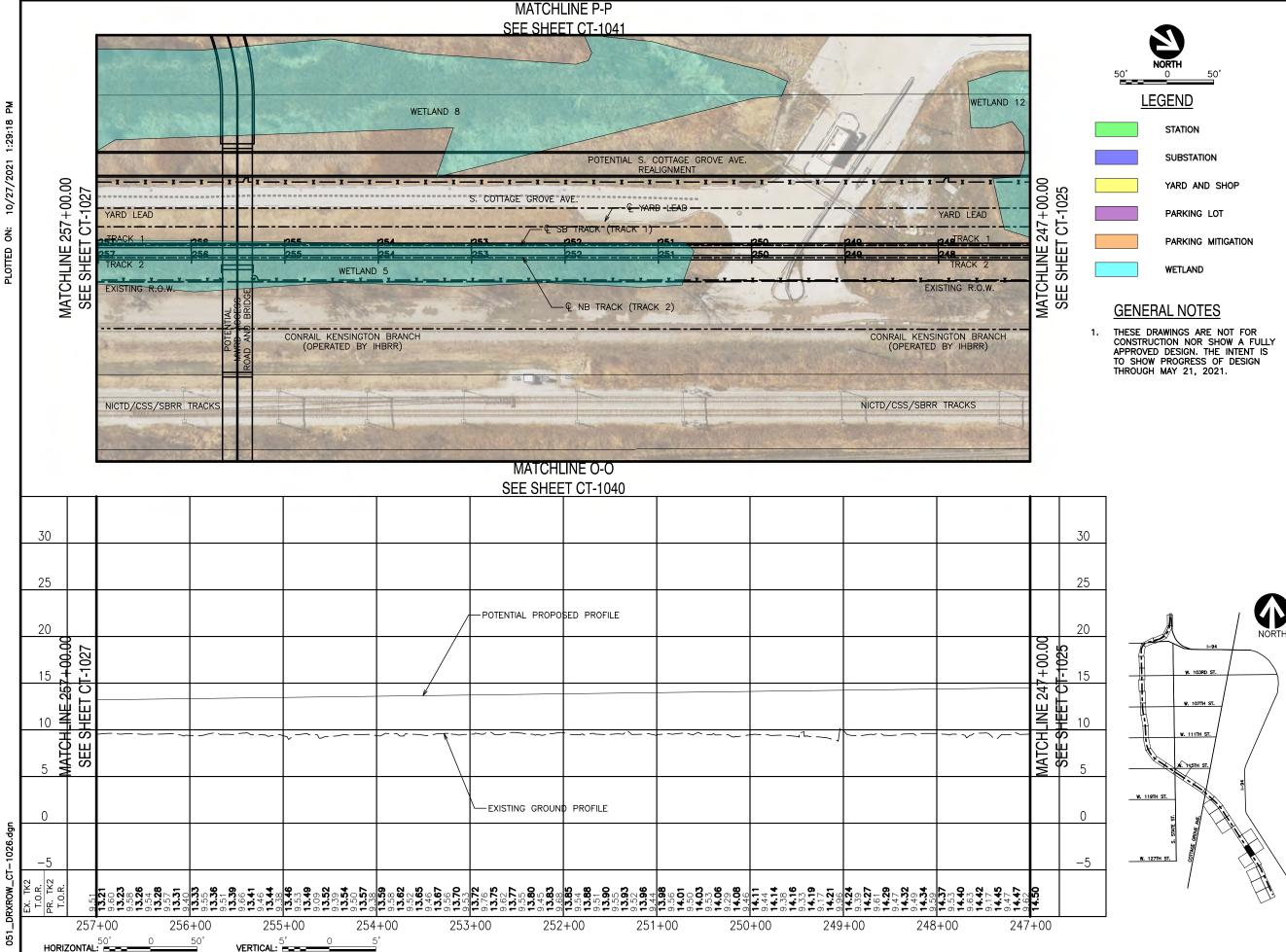
М 1:27:59 10/27/2021 ÿ PLOTTED






1:28:38 10/27/2021 ö PLOTTED






1:29:18 10/27/2021 ö PLOTTED











1:32:57 10/27/2021 ÿ PLOTTED

1028 351

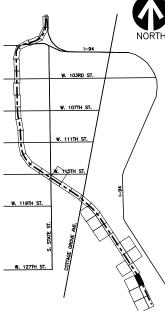
50'

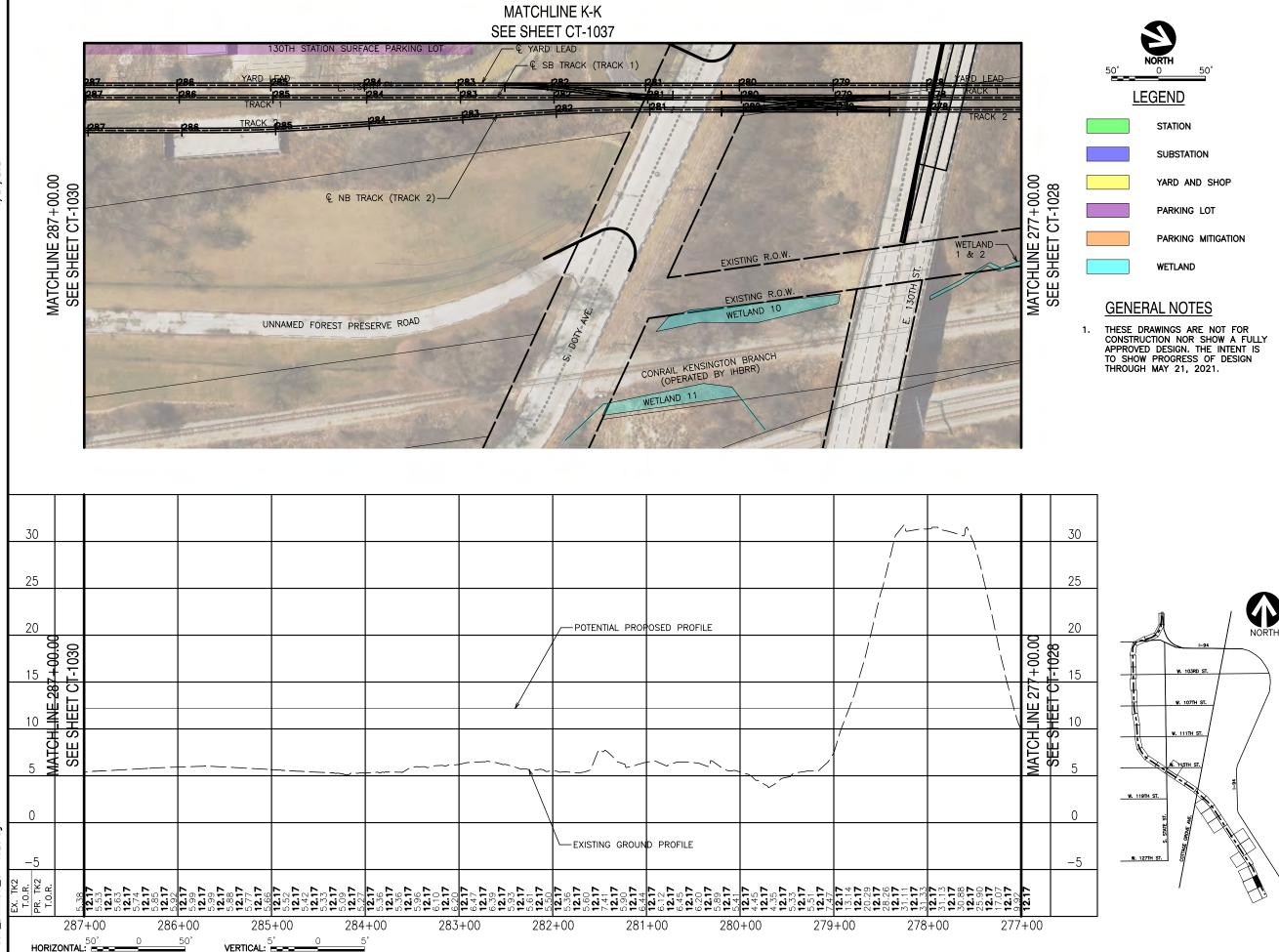
VERTICAL:



GENERAL NOTES

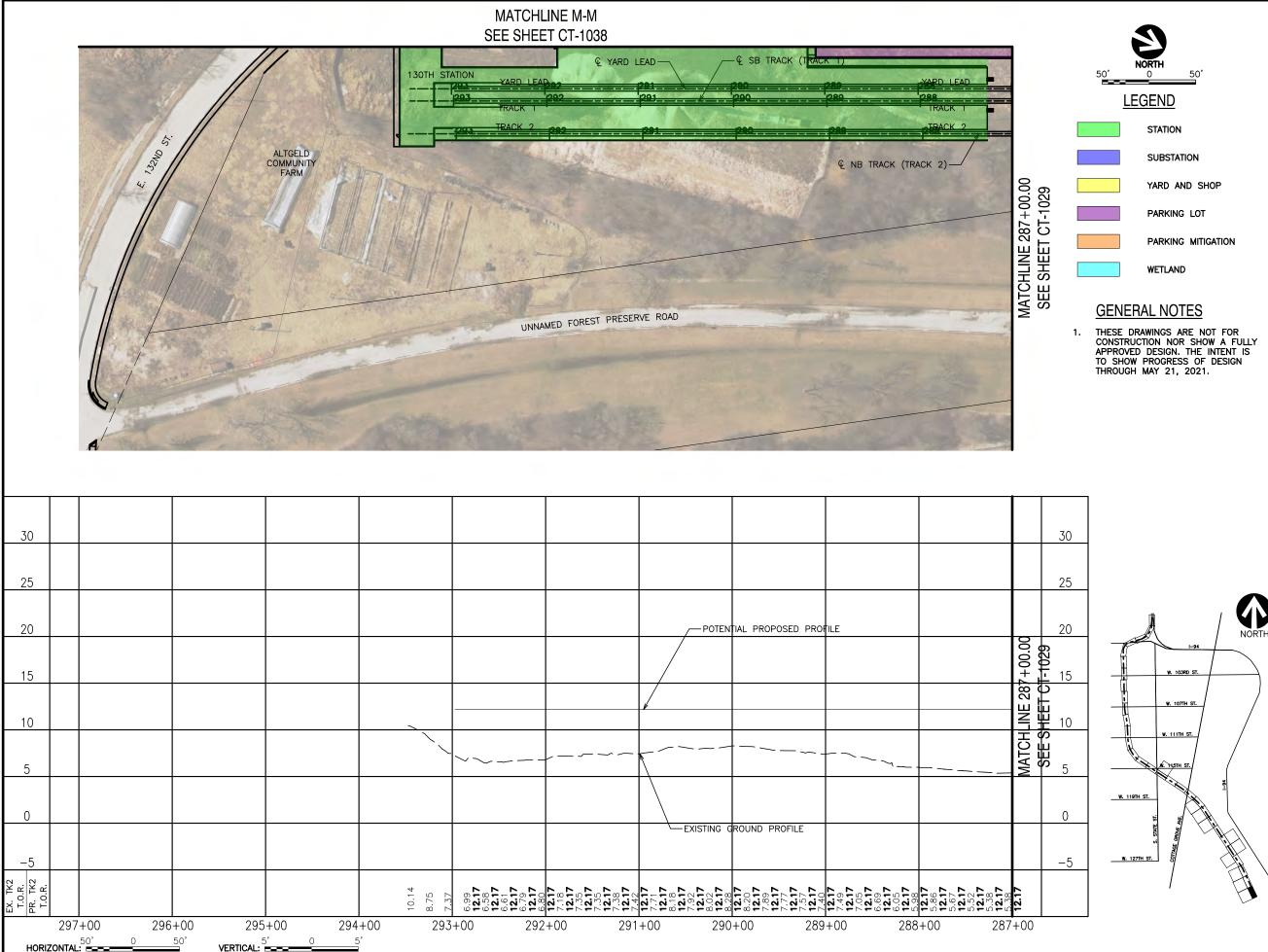






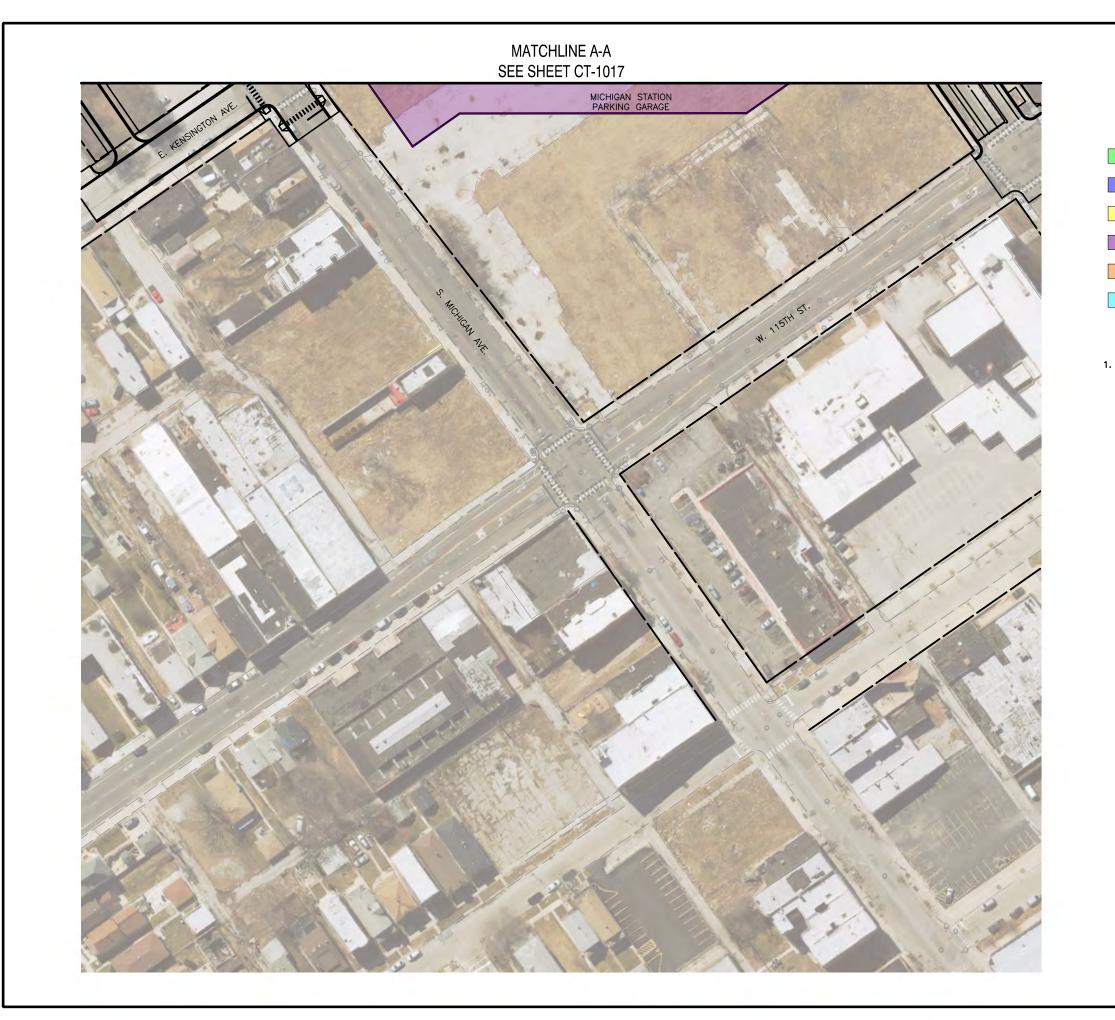
М 1:33:37 10/27/2021 ÿ PLOTTED





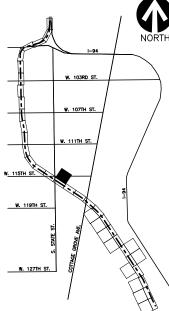
-1030.4 51



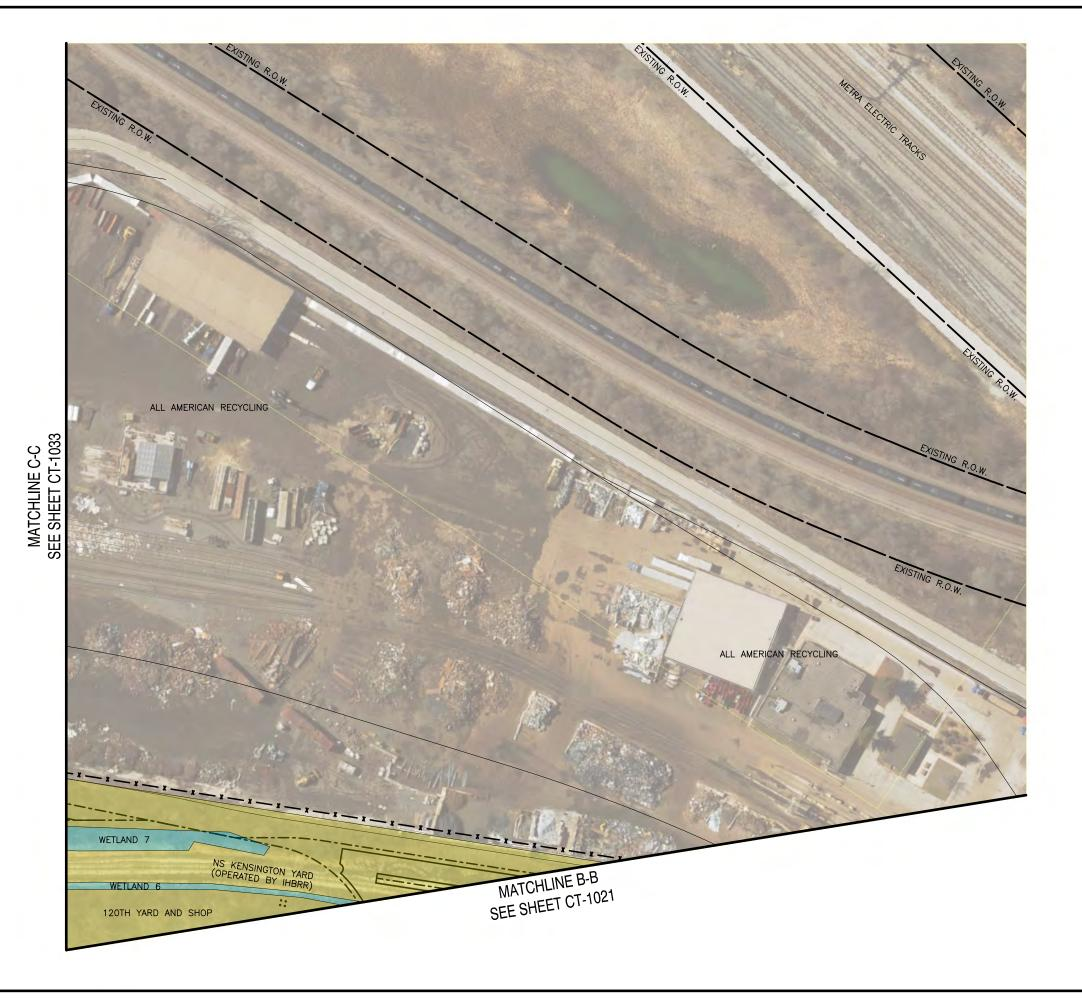








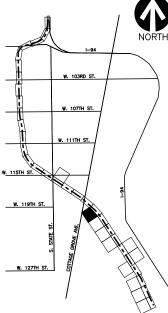


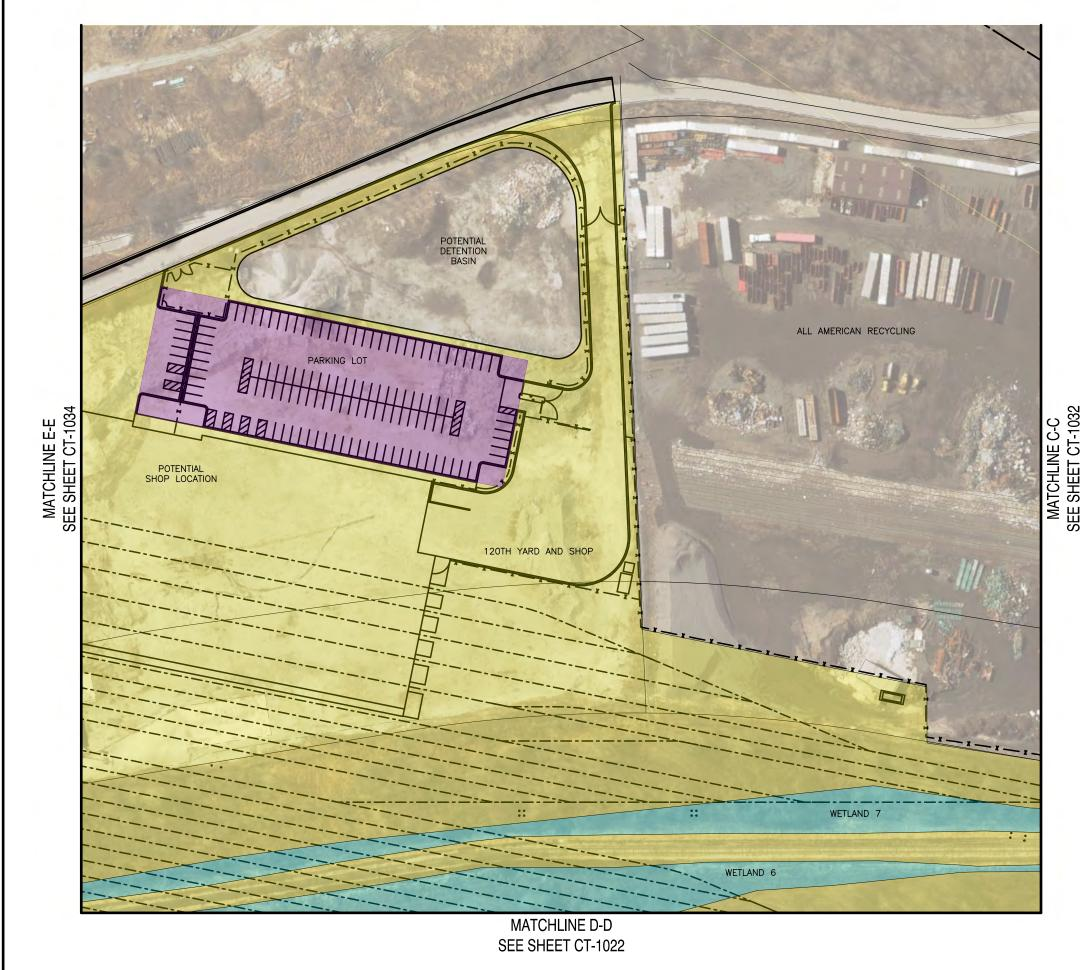




1.



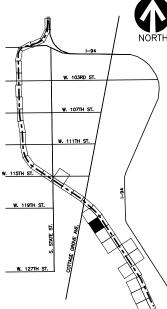




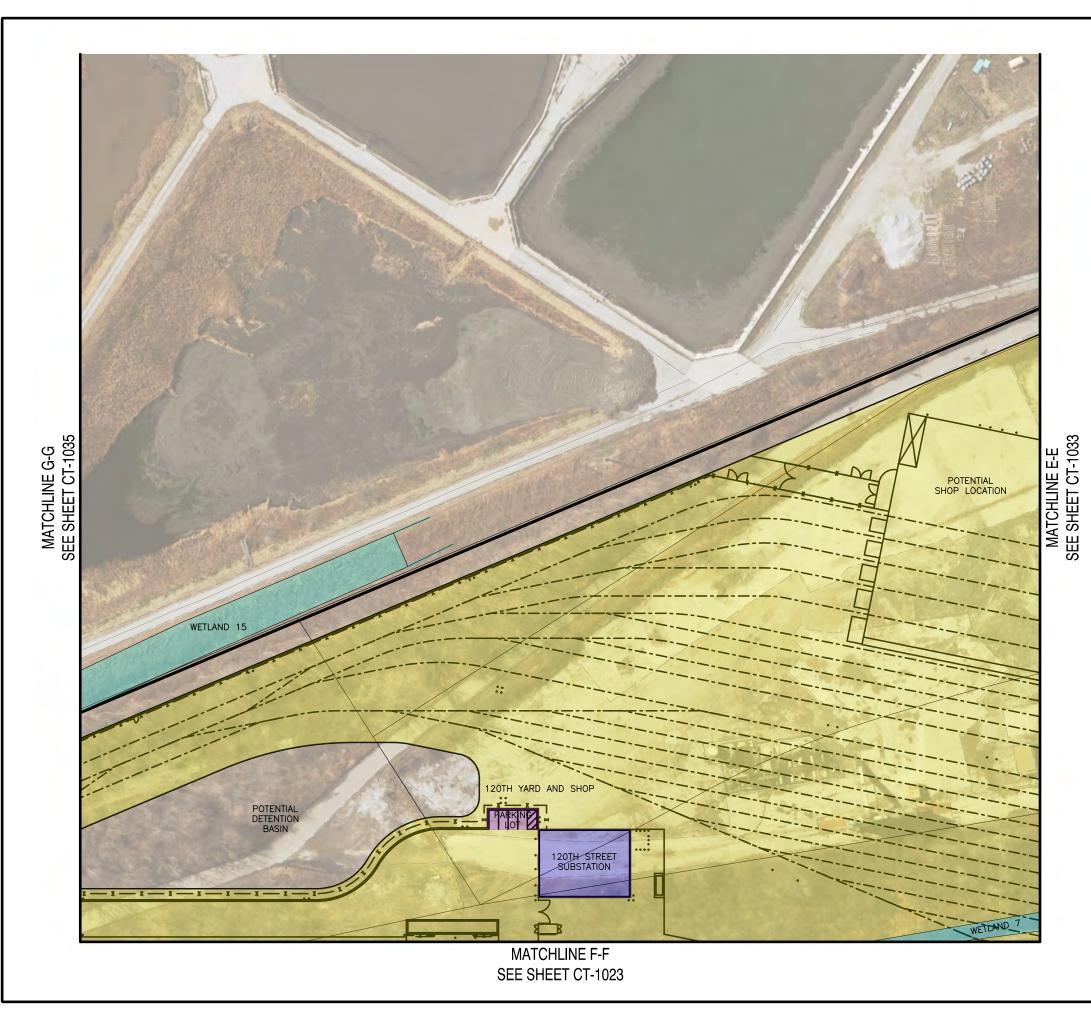


1.





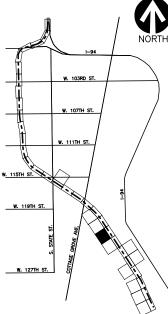


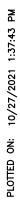




1.





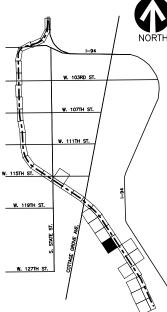







1.





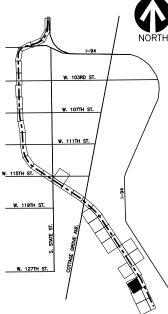


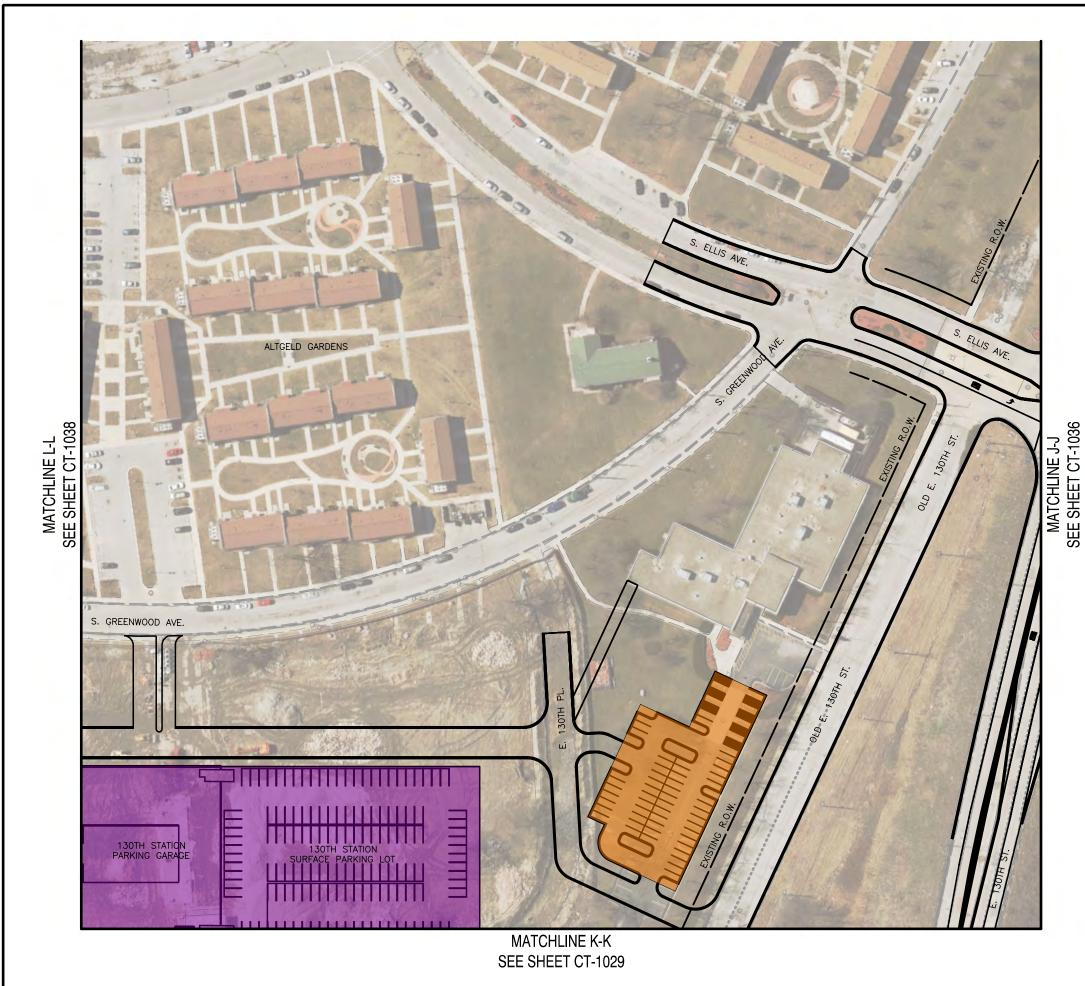




1.



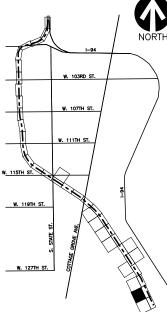


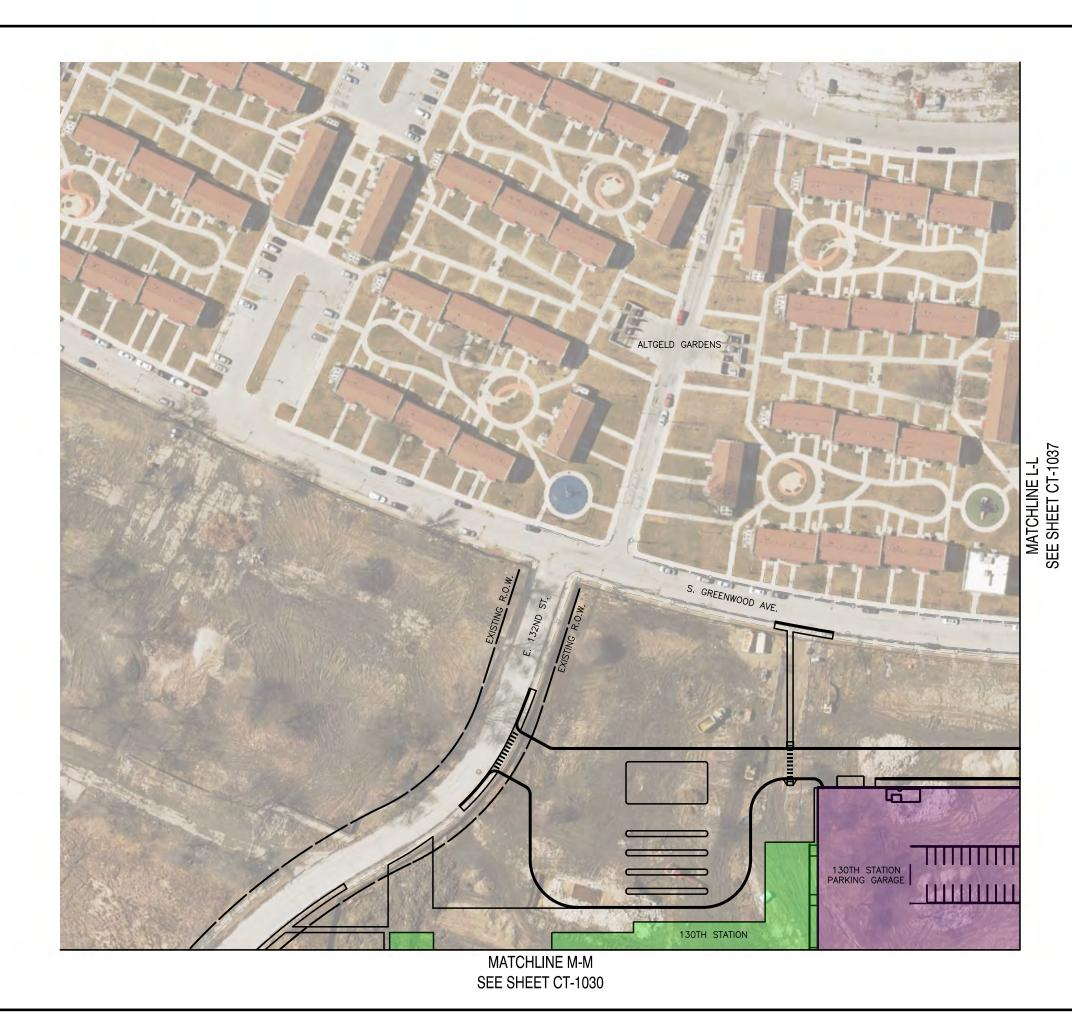




1.



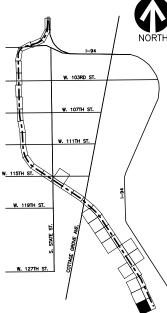






1.





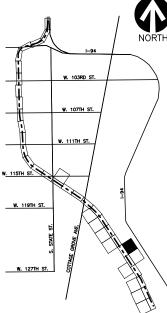






1.



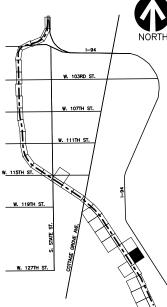


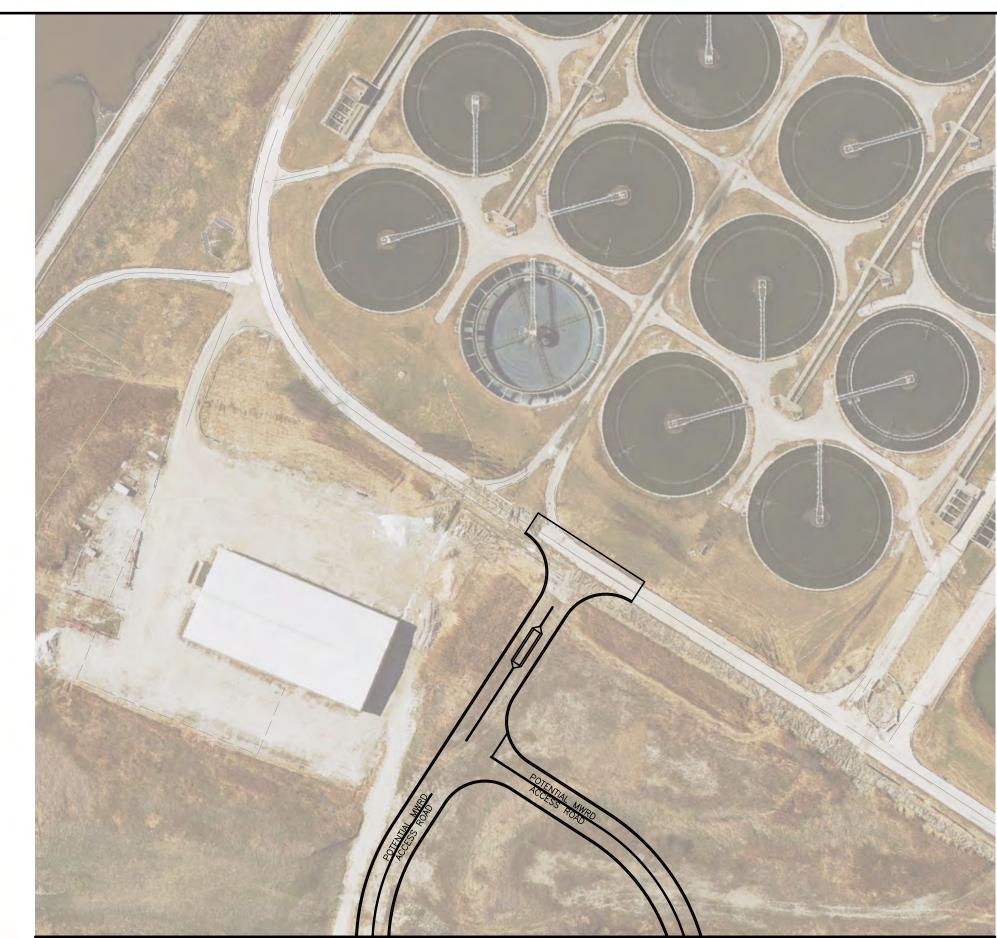




1.







MATCHLINE P-P SEE SHEET CT-1026 & CT-1027



1.



