

Appendix C Agency Coordination and Public Involvement

Spring 2014 Outreach Summary





Chicago Red Line Extension Project

Spring 2014 Outreach Summary

Final

October 9, 2014

Prepared for: Chicago Transit Authority 567 West Lake Street Chicago, IL 60661

Prepared by:







Table of Contents

Execut	ive Summary	1
	necting 95th Street Terminal to 130th Street	
Оре	en House Meeting	1
Invit	ting the Public	1
Wha	at We Heard	2
Sectior	n 1 Project Background	1-1
Section	n 2 Public Notification Activities	2-1
2.1	Press Release	2-1
2.2	Elected Officials and Stakeholders	2-1
2.3	Project Website	2-2
2.4	Social Media Updates	2-2
2.5	Postcards	2-2
2.6	E-blasts	2-2
2.7	Transit Alert Cards	2-3
2.8	Media	2-3
Section	n 3 Participating Agencies	3-1
Section	n 4 Community Group Meetings	4- 1
Section	n 5 Open House Meeting	5-1
5.1	Meeting Materials	
5.2	Comments Received	5-3
Tables		
Tah	le 1: Elected Officials Briefed	2-1
	le 2: Libraries Receiving Flyers	
	le 3: Published Media Articles April and May 2014	
Tab	le 4: Community Group Meetings	4-1
Tab	le 5: Use of Project Area Parks	5-4





Appendices

Appendix A – Meeting Notifications

Appendix B – April 17, 2014 Aldermanic Briefing Notes

Appendix C – Participating Agency List, Update Letters, and Responses

Appendix D – Community Group Meeting Materials and Meeting Notes

Appendix E – Open House Sign-in Sheets

Appendix F – Open House Meeting Photos

Appendix G – Open House Meeting Materials

Appendix H – Open House Exhibit Boards

Appendix I – Comments Received





Executive Summary

Connecting 95th Street Terminal to 130th Street

The Chicago Transit Authority (CTA) is proposing to extend the Red Line from the existing 95th Street Terminal to the vicinity of 130th Street, subject to the availability of funding. The proposed 5.3-mile extension would include four new stations near 103rd Street, 111th Street, Michigan Avenue, and 130th Street. Each new station would include bus and parking facilities. This project is one part of the Red Ahead Program to extend and enhance the entire Red Line.

Open House Meeting

CTA conducted an open house meeting on May 13, 2014 to update the public on the status of the Red Line Extension Project; inform them of proposed alternatives, anticipated project benefits and impacts; and gather feedback from the residents of the Far South Side of Chicago. The meeting was designed to give the public a chance to share their concerns about the project with CTA representatives, as well as learn about the preliminary impact analysis of alternatives and the ongoing Draft Environmental Impact Statement process.

The open house meeting was held in the project area at a location that was accessible by public transportation and ADA compliant. In order to provide the greatest opportunity for community participation, the public meetings were scheduled in the early evening on a weekday. Spanish and sign language interpreters were available during the open house meeting. Outreach was conducted in both English and Spanish languages, as recommended in the limited English proficiency analysis performed during scoping in 2009.

During the meeting, residents had the opportunity to review boards displaying information about the proposed alternatives, talk with CTA representatives about the project, and provide comments.

Inviting the Public

In order to hear from as many members of the community as possible at the public meeting, CTA:

- Sent invitation emails to 670 residents who had previously demonstrated an interest in Red Line projects.
- Updated the Red Line Extension Project webpage, www.transitchicago.com/redeis, with information about the meeting.
- Contacted aldermen and local libraries and provided them with flyers about the open house meeting to distribute to community members.





• Posted alert cards providing information about the open house meeting at the 95th Street Terminal, on Red Line trains, and in buses operating out of the 103rd Street bus garage.

What We Heard

Attendees had the opportunity to comment in writing during the open house meeting. They also could submit their comments after the open house meeting via email or mail. A total of 212 community members attended the meeting. A total of 97 written comments were received from community members as of the date of this outreach summary.

Community members were asked what specific comments or concerns they had about Red Line Extension alternatives, potential impacts, and mitigation measures. Overall, the community supports the RLE Project and noted concerns related to the following topics:

- Property Displacements
- Community and Economic Development
- Noise and Vibration
- Timeline
- Safety and Security
- Traffic
- Alternatives Analysis
- Alternative Preference

As part of the comment card, residents also were asked about their use of Wendell Smith Park, Fernwood Parkway, and Block Park. Of the 81 completed comment cards, 63 filled out the section on the use of local parks. Most commenters responded that they did not use any of the parks. Of the comments received, Wendell Smith Park is the most-used park, primarily for walking, jogging, and community events.





Section 1 Project Background

The Chicago Transit Authority (CTA) conducted an open house meeting on May 13, 2014 to inform the public about the preliminary environmental impact analysis of the alternatives and options being studied for the Red Line Extension (RLE) Project. CTA is proposing to add major new transit service on Chicago's South Side by extending its busiest rail line, the Red Line, south from the 95th Street Terminal to the vicinity of 130th Street. The proposed 5.5-mile extension would include four new stations near 103rd Street, 111th Street, Michigan Avenue, and 130th Street as well as bus and parking facilities. The public outreach conducted in April and May 2014, along with the open house meeting, provided an opportunity for community members to learn more about the project, give their input about which alternative and option would best meet their transit needs, and the environmental impacts of each of the alternatives and options.





Section 2 Public Notification Activities

2.1 Press Release

The Mayor's Press Office and CTA Media Relations issued a press release announcing open house meetings for both the RLE and Red and Purple Modernization projects. The press release was posted to CTA's website on April 17, 2014 and is included in Appendix A.

2.2 Elected Officials and Stakeholders

CTA contacted elected officials and stakeholders starting April 10, 2014 to brief them on the project and provide information about the open house meeting. CTA representatives met with elected officials as summarized in Table 1.

Table 1: Elected Officials Briefed

Name	Representing	Briefing Date
Alderman Carrie Austin	34th Ward	April 10, 2014
Alderman Anthony Beale	9th Ward	April 15, 2014
Alderman Roderick Sawyer's Office	6th Ward	
Alderwoman Michelle Harris's Office	8th Ward	April 17, 2014
Alderman Anthony Beale's Office	9th Ward	April 17, 2014
Alderman Howard Brookins	21st Ward	
State Representative Al Riley's office	38th District	April 17, 2014
Alderman Carrie Austin's Town Hall Meeting	34th Ward	June 19, 2014

Meeting notes from the April 17th Aldermanic Briefing are included in Appendix B.

CTA provided flyers with information about the open house meeting to elected officials and other stakeholders to distribute to community members. The flyer, available in both English and Spanish, is included in Appendix A. The flyers were also emailed to libraries surrounding the project area to be distributed to patrons. A list of libraries receiving notices is included in Table 2.





T	\sim			
Iania	٠,٠	Librariae	PACAIVINA	LIVAR
Iavic	∠.	LIDIALICS	Receiving	1110013

Library	Address	City, State Zip
Blue Island Public Library	2433 York Street	Blue Island, IL 60406
Brainerd Branch Public Library	1350 West 89th Street	Chicago, IL 60620
Calumet City Public Library	660 Manistee Avenue	Calumet City, IL 60409
Calumet City Public Library	660 Manistee Avenue	Calumet City, IL 60409
Hegewisch Library Branch	3048 East 130th Street	Chicago, IL 60633
Jeffrey Manor Branch Public Library	2401 East 100th Street	Chicago, IL 60617
Pullman Public Library	11001 South Indiana Avenue	Chicago, IL 60628
Riverdale Public Library	208 West 144th Street	Riverdale, IL 60827
South Chicago Library Branch	9055 South Houston Avenue	Chicago, IL 60617
Walker Branch Public Library	11071 South Hoyne Avenue	Chicago, IL 60643
West Pullman Library Branch	830 West 119th Street	Chicago, IL 60628

2.3 Project Website

CTA updated the project website for the Red Line Extension Project, www.transitchicago.com/redeis, on April 17, 2014 with up-to-date project information. The webpage provided general information about the project and alternatives, details about the open house meeting, information about project funding and timeline, and frequently asked questions. A printout of the project webpage is included in Appendix A.

2.4 Social Media Updates

CTA shared three Twitter tweets and three Facebook posts regarding the project on April 17 and 18, 2014. Copies of these social media updates are included in Appendix A.

2.5 Postcards

CTA mailed postcards inviting community members to the public open house on April, 17, 2014, to a list of 3,456 addresses that included public agencies, business groups, churches, schools, and community/neighborhood groups/associations within or near the project area, as well as attendees of previous RLE Project open house meetings and/or those that requested information about future Red Line projects. The postcard provided details about the open house meeting, including the closest transit access, and contact information to request assistance at the meeting. The postcard is included in Appendix A.

2.6 E-blasts

CTA sent an invitation email (e-Blast) with information about the open house meeting and links to the project website on April 17, 2014. A second email reminding recipients of the open house meeting was sent on May 12, 2014. The e-Blasts were sent to 666 and 670, respectively, email





addresses of residents who had previously demonstrated an interest in the RLE Project and/or requested information about future Red Line projects. The two e-Blasts are included in Appendix A.

2.7 Transit Alert Cards

A transit alert card providing information about the open house meeting was printed on April 30, 2014 and provided to the following locations:

- 20 alerts were produced for posting at the Red Line 95th Street Terminal station
- 370 alerts were produced for posting on all Red Line rail cars
- 350 alerts were produced for posting on all buses operating out of the 103rd Street bus garage

In total, 740 open house alerts were produced and distributed. The transit alert card is included in Appendix A.

2.8 Media

In response to the CTA announcement, a number of news articles about the RLE Project appeared in local media. Table 3 summarizes the articles that appeared in April and May 2014. The full articles are included in Appendix A.





Table 3: Published Media Articles April and May 2014

Date	ished Media Articles A Media Outlet	Article Title
4/14/2014	Chicago Sun-Times	CTA weighs two options for Red Line extension route
4/15/2014	Chicago Sun-Times	CTA narrows possible routes for proposed Red Line expansion
4/16/2014	Chicago Tribune	Red Line to Get North Side Overhaul, While South Siders Decry Wait
4/17/2014	Chicago Sun-Times	CTA Plans Red Line Improvements on North, South Sides
4/17/2014	Chicagoist	CTA Officially Announces Red Line South Extension, Red/Purple Line Renovation
4/17/2014	NBC 5 Chicago	CTA Announces Plans For Red Line Extension and Rehab
4/18/2014	CBS 2 Chicago	Far South Side Residents Endorse Red Line Extension
4/20/2014	The Times of Northwest Indiana	Southeast Chicago residents awaiting proposed Red Line extension to 130th Street
4/21/2014	The Chicago Maroon	Multi-billion Boost to Red Line
4/22/2014	Progressive Railroading	CTA Unveils First Phase of Modernization Project, Red Line Extension Environmental Steps
4/23/2014	Bid Ocean	CTA Announces Next Steps in Modernizing the Red Line
5/14/2014	ABC 7 Chicago	Red Line Extension Project Moving Forward
5/14/2014	CTA Tattler	Nearly 100 buildings would be razed to build preferred Red Line south extension
5/14/2014	Curbed Chicago	CTA Could Consume 259 Properties For Red Line Extension
5/14/2014	Chicago Sun-Times	Whistleblower off-base on CTA budget, Claypool says
5/13/2014	Chicago Sun-Times	CTA: Hundreds of parcels might be needed for Red Line expansion
5/18/2014	RedEye	Construction Ahead





Section 3 Participating Agencies

CTA provided an update on the project to the RLE Project participating agencies to inform them of the project status and invite them to the Open House. Participating agencies are federal, state, and local agencies with an interest in the project because of an overlap in their area of jurisdiction or some specialized knowledge of potential project effects. The list of participating agencies and copies of the letters sent to both federal and state, regional, or local participating agencies is included in Appendix C. Responses were received from the Regional Transportation Authority, Chicago Park District, Illinois Department of Transportation, Transportation Security Administration, and Illinois Environmental Protection Agency. Responses are also included in Appendix C.





Section 4 Community Group Meetings

CTA met with local community groups to share information about the project and allow community members to ask questions. Appendix D contains the meeting presentation (the same presentation was given at each meeting), sign-in sheets, and meeting summaries. The meetings are summarized in Table 4.

Table 4: Community Group Meetings

Group Name	Meeting Date
Developing Communities Project (Leadership)	April 16, 2014
Chicago Neighborhood Initiatives Greater Roseland Chamber of Commerce	April 29, 2014
Developing Communities Project (Membership)	April 30, 2014
People for Community Recovery Golden Gate Homeowners Association	May 6, 2014
Rosemoor Community Association	May 7, 2014
Friends of the Parks Chicago Park District	May 8, 2014
Roseland Manor	May 13, 2014
Far South Side Community Development Corporation	May 14, 2014
Agape Community Center	May 15, 2014
34th Ward Town Hall	June 19, 2014

In addition to the groups with which CTA met, CTA also reached out to St. Anthony of Padua Parish and the Roseland Business Development Council in April 2014, but did not meet with either organization.





Section 5 Open House Meeting

CTA conducted an open house meeting to inform the public about the project and to provide people with an opportunity to ask questions about the RLE Project in an informal setting.

Time: 5:30 to 7:30 p.m.

Date: Tuesday, May 13, 2014

Location: Palmer Park Gymnasium

201 E. 111th Street Chicago, IL 60628

The meeting was held in a community center familiar to area residents, accessible by public transportation, and was ADA compliant. For the convenience of all attendees, bus lines to and from the meeting site were publicized on the flyer, notice, e-Blast, and on the website. In order to provide the greatest opportunity for community participation, the open house was scheduled in the early evening on a weekday. Spanish translation and a sign language interpreter were made available during the open house meeting.

A total of 212 people signed in at the May 13, 2014 open house. Although everyone was encouraged to sign in, there were a few additional attendees who declined to sign in. Copies of the sign in sheets are included as Appendix E.

During the open house meeting, project team members explained information presented on exhibit boards and answered project-related questions. Attendees also had the opportunity to view a video prepared by the Chicago Metropolitan Agency for Planning (CMAP) about the RLE Project. The video was played continuously during the open house, and is available online at: cmap.illinois.gov/mobility/transit/red-line. The open house provided attendees an opportunity to review the project information and give feedback about which project alternative would best meet their transit needs and the potential environmental impacts.

Photos from the meeting are included in Appendix F.

5.1 Meeting Materials

Meeting attendees were offered comment cards, a project factsheet with information on the project (available in both English and Spanish), and a glossary of terms to be consulted as they visited the project exhibit boards. The comment card allowed attendees to submit written comments during or after the open house meeting. Two specific questions were posed on the comment card:

• What specific comments or concerns do you have about the Red Line Extension alternatives, potential impacts, and mitigation measures?





■ How do you use the following parks? (Accompanied by a table listing Wendell Smith Park, Fernwood Park, and Block Park and activities options such as "Playground," "Community Events," and "Other.")

The comment card, English and Spanish project factsheet, and glossary are included in Appendix G.

CTA developed exhibit boards about the project, which were used during the open house meetings. The boards included:

- Welcome
- Red Ahead Program
- What is the RLE Project?
- Why are we preparing an Environmental Impact Statement (EIS)?
- Project Alternatives: UPRR Rail Alternative
- Project Alternatives: Halsted Rail Alternative
- Project Alternatives: BRT Alternative
- Potential Impacts to Parks
- Potential Property Displacements
- Potential Noise Impacts
- Potential Visual and Community Impacts
- Potential Effects to Historic Properties
- Impacts to Wetlands
- Temporary Construction Impacts
- RLE Project Benefits
- Project Development Process
- Stay Involved





The exhibit boards illustrated the RLE Project alternatives, potential impacts, and potential mitigation measures. Project team members provided meeting attendees with specific information related to these topics and answered questions at each exhibit board. At the "Potential Property Displacements" exhibit board, "TA real estate acquisition brochures were available for distribution. Copies of the exhibit boards are in Appendix H.

5.2 Comments Received

Attendees could comment in writing during the open house or submit their comments after the open house via email or mail. Email comments could be sent to a project specific email address (RedExtension@transitchicago.com) found on the comment cards, project website, and on all notification materials. At the May 13, 2014 open house meeting, 76 people filled out and submitted comment cards. In addition, one letter, six comment cards, and fourteen emails were received following the May 13 open house meeting. All comment cards and emailed comments received as of the date of this meeting summary are included in Appendix I.

Community members were asked what specific comments or concerns they had about Red Line Extension alternatives, potential impacts, and mitigation measures. Overall, the community supports the RLE Project. They noted the following concerns and comments:

- Property Displacements: Commenters wanted to know how many properties would be purchased, what properties would be purchased, how owners would be compensated, and how the RLE Project would impact property values. Commenters also expressed concern regarding the potential emotional impacts of property acquisitions on long-time area residents, particularly senior citizens.
- Community and Economic Development: Commenters stated that communities in the project area are underserved by public transit and have been waiting for this project. Commenters would like to see the RLE project create jobs for area residents and increase economic development. Some commenters expressed concern that the RLE Project would disrupt the residential communities along the project alternative alignments.
- Noise and Vibration: Commenters requested additional information regarding train noise and if its vibration would affect home foundations.
- Timeline: Commenters requested additional information regarding the project timeline and length of construction.
- Safety and Security: Commenters suggested that the elevated trains could make the street darker, possibly increase crime, and decrease safety. Commenters also suggested that pedestrian safety be evaluated at stations along the UPRR tracks as well as the 130th Street Station.





- Traffic: Commenters expressed concern about traffic impacts related to the project. One commenter also suggested that the project would reduce congestion on I-94.
- Alternatives Analysis: Several commenters provided suggestions for alternate routes, modes, parking, and/or the RLE terminal station.
- Alternative Preference: Commenters provided preferences for both the UPRR Rail Alternative and Halsted Rail Alternative. The majority of comments that expressed a preference related to the alternatives were in support of the UPRR Rail Alternative although some commenters were in opposition to the UPRR Alternative because of property displacements. Multiple commenters opposed the Halsted Rail Alternative because of visual, noise, historic resources, and safety impacts, and because it wouldn't provide transit access to underserved communities.

The comment cards also asked how attendees use project area parks; attendees could mark multiple activities and multiple parks. Of the 82 completed comment cards, 67 filled out the section on the use of local parks. A summary of responses to the second question is shown in Table 5.

Table 5: Use of Project Area Parks

Park	Baseball / Softball / Basketball	Play ground	Walking / Jogging	Community Events	Other	I do not use this park	No Response
Wendell Smith Park	8	5	14	13	5	47	18
Fernwood Parkway	3	5	7	7	7	40	27
Block Park	1	1	7	3	3	47	26





Appendix A Meeting Notifications

Press Release

Flyers

Website

Social Media Updates

Postcard

E-blast

Transit Alert Card

Media Articles





Access

Travel Info How to Ride News & Initiatives Shop Online Business About Us

CTA Home : News & Initiatives

Search News



@ the CTA Newsletter

Charter a Train

Developer Center

Going Green

Open Data

Performance

Planning & Expansion

Press Releases

Public Art

Reports & Notices

System Improvement Projects

Ventra

Videos

Winter Preparedness

Mayor Emanuel, CTA Announce Next Steps in Modernizing the Red Line, CTA's busiest rail line

4/17/2014

CTA Unveils First Phase of its Red and Purple Modernization Program That Will Ultimately Rebuild the Northern Section of the Red Line and the Parallel Purple Line

<u>Red Line Extension</u> Plan to Extend the Red Line South of 95th Street to 130th Street Moves Forward with its Environmental Process

Mayor Rahm Emanuel and CTA President Forrest Claypool today announced the first phase of its Red and Purple Modernization (RPM) program, which will completely rebuild the northern section of the Red Line and the parallel Purple Line, and beginning of the next step in a federal process to secure funding for the Red Line Extension plan, which would extend the Red Line south from 95th Street to 130th Street.

These are the latest steps in the ongoing modernization of the CTA under Mayor Emanuel.

"As a world-class city, Chicago has a world-class transit service to connect residents to jobs, education, culture and above all opportunity," said Mayor Emanuel. "CTA is investing in modernizing the Red Line as part of our strategy to create a seamless, safe, and reliable transportation system for every neighborhood."

The CTA's Red Line, which runs 24/7 along 23 miles of tracks, is Chicago's busiest rail line with about 75 million annual rides.

The Red and Purple Modernization program and the Red Line Extension project are the latest in a series of Red Line projects to modernize and extend the backbone of the CTA's rail system that have been undertaken since 2011.

With a significant portion of the Red Line built more than a century ago, the improvements would address the current need to expand capacity by building new infrastructure to accommodate growing ridership. Additional Red Line modernization projects under Mayor Emanuel include:

 Successful \$425 million replacement of the Red Line South railroad in 2013, as well as station rehabilitations.

- \$86 million renewal and rehabilitation of seven far north side stations in 2012.
- \$240 million new 95th Street Terminal, work beginning in late summer.
- \$203 million Wilson station reconstruction and track and signal replacement, major construction to begin this fall.

"These projects are the next steps in our overall vision to rebuild, modernize and expand the entire Red Line," said P President Claypool. "We're already kicking off Red and Purple Modernization by beginning reconstruction of the Wilson station this fall and continuing progress on the South Side by starting the new 95th Street Terminal this summer, following the successful completion of the Red Line South reconstruction last year. With both the Red and Purple Modernization and Red Line Extension projects, we'll replace outdated infrastructure with a modern, efficient rail, and build more than five miles of new track. Together these improvements will offer CTA customers faster, more reliable service, and increasing access to quality rail transportation for thousands of future riders."

The CTA is also moving forward with its proposed Red Line Extension plan by beginning the second step of its environmental process to ultimately finish the Environmental Impact Study, which is required to begin engineering on the plan to extend the Red Line south of 95th Street to 130th Street. Both projects will include a broad community outreach process that will begin next month to solicit community feedback on both projects and provide updates on the funding process for each project.

About Red and Purple Modernization

The RPM program will proceed in phases to fully replace old, deteriorating infrastructure and stations along the entire north branch of the Red Line and the parallel Purple Line, and will pave the way for CTA to significantly increase train capacity for the next 80 years.

This section of the Red and Purple lines carries one out of every five CTA rail rides and serves customers in some of the densest, most diverse neighborhoods in Chicago. Rush-hour ridership has jumped 40 percent in the last five years alone.

Most tracks and bridges along the Red and Purple lines are nearly 100 years old. Despite rising demand, the CTA is unable to increase capacity because of the current infrastructure's age and structural limitations. Continuing to operate a busy rail line on this outdated infrastructure results in high maintenance costs, the need for frequent repairs that disrupt service and slow travel, as well as outdated stations that can't accommodate elevators or other necessary and modern amenities.

RPM will create a completely rebuilt rail line, resulting in faster, smoother rides, modern, fully ADA accessible stations along the entire corridor and more frequent train service to alleviate overcrowding.

The first phase of the RPM improvements will include two main components:

 Station and track modernization, Wilson to Bryn Mawr: Completely rebuilding the Wilson, Lawrence, Argyle, Berwyn, and Bryn Mawr stations and rebuilding all tracks, support structures, bridges and viaducts for the Red and Purple lines between Lawrence and Bryn Mawr. Replacement of the Wilson station and surrounding infrastructure begins this fall. These

Systemwide:

New Schedules in Effect (All Tra Routes)

Trains:

Red Line	Normal Service
Blue Line	Normal Service
Brown Line	Normal Service
Green Line	Normal Service
Orange Line	Normal Service
Purple Line	Normal Service
Pink Line	Normal Service
Yellow Line	Normal Service

Buses:

Route	s with C	urrent	Alerts (View <i>F</i>
1	<u>2</u>	<u>3</u>	<u>4</u>	<u>7</u>
<u>15</u>	<u>20</u>	<u>24</u>	<u>29</u>	<u>36</u>
<u>39</u>	<u>44</u>	<u>49</u>	<u>56</u>	<u>59</u>
<u>62</u>	63W	<u>65</u>	<u>66</u>	<u>70</u>
<u>120</u>	<u>121</u>	<u>124</u>	<u>132</u>	<u>156</u>
171	172	192		

More:

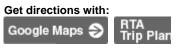
See all Alerts	Acc
----------------	-----

Plan a trip

Start (e.g. O'Hare Airport)

End (e.g. 1 N State St, Chicago, I





About trip planners (and more opti

stations were built originally between 1908 and 1923 and the elevated support structures date back to the 1920s. The Bryn Mawr station was last updated 40 years ago, in 1974; the remaining three stations received interim station renewal work in 2012. Reconstruction of these stations will include adding elevators at each to make them accessible to customers with disabilities. The project also includes rebuilding the tracks, signals and support structures, which will significantly improve train speeds and service reliability on the slow zone-plagued stretch. (The Wilson station project is already funded from state, federal and local sources, and is currently proceeding through a separate Environmental Assessment process.)

Construction of a Red-Purple bypass. Construction of a bypass north of
the Belmont station to eliminate delays and speed up train service where
the Red, Purple and Brown lines currently all intersect. The current
configuration requires trains on three of four tracks to stop and wait for
Brown Line trains to cross, which results in more than 40 percent of
weekday trains being delayed by as much as three minutes. About
150,000 rides travel through this intersection each weekday, all of which
are slowed down because trains must stop and wait for signal clearance.
The structure's original 1907 design makes it difficult, under present day
and service demands, to provide reliable service and makes adding
service extremely challenging.

"Modernizing Red Line rail service and stations strengthens our neighborhoods by making transit more reliable and ultimately generating new economic development near revitalized stations," said Ald. Harry Osterman. "We're pleased that Mayor Emanuel and the CTA recognize the importance of safe, reliable transit in neighborhoods near the Red Line, including Andersonville, Edgewater and Uptown, and look forward to working closely with the CTA on this exciting program."

Future phases of RPM will bring the same level of infrastructure and station improvements to the remaining sections of the Red and Purple lines, from north of Belmont station to Linden station in Wilmette.

Estimated cost for the first phase of RPM is \$1.7 billion.

In November 2013, the CTA became the first transit system accepted into the Federal Transit Administration's (FTA) new Core Capacity Program that provides funding to transit systems to add capacity on existing infrastructure for future ridership growth. The RPM project is eligible for 2014 Core Capacity federal funding approved by Congress earlier this year.

About RLE

The 5.3-mile Red Line Extension project will extend south from the 95th Street Terminal through the greater Roseland community. Plans include construction of four new stations near 103rd Street, 111th Street, Michigan Avenue/116th Street and 130th Street, all with bus and parking facilities.

The RLE project will provide rapid transit rail access to a low income, transit-dependent Far South Side area that does not have direct CTA rail service. An extended Red Line will provide up to a 20-minute time savings to downtown by providing one-seat service, as opposed to the current bus-rail trip from 130th Street. It will also improve access to jobs and education, and foster economic development.

In 2011, the CTA received funding from the FTA to conduct the Environmental Impact Statement (EIS) for the RLE project—a major, important step in the multi-step federal process to secure approval and funding of the \$2.3 billion dollar project.

Public Input and Next Steps

The CTA will meet with community groups and host public open houses to share details and seek input on the proposed RPM and RLE projects. Members of the public can submit formal comments directly to the CTA or at public open houses where CTA and representatives will provide additional information on RPM and RLE project plans. For each project, CTA is seeking community input on the location, design, and social, economic, and environmental effects of the proposed improvements.

The Lawrence to Bryn Mawr Modernization Open House will be held Wednesday, May 21, at Truman Community College, 1145 W. Wilson Ave. from 5:30 p.m. to 7:30 p.m.

The **Red-Purple Bypass Open House** will be held Thursday, May 22, at the 19th District Police Station, 850 W. Addison St., from 5:30 p.m. to 7:30 p.m.

The **RLE Open House** will be held Tuesday, May 13, at Palmer Park Gymnasium, 201 E. 111th St., between 5:30 p.m. and 7:30 p.m.

Comments for either project can also be submitted by email or postal mail to:

RPM@transitchicago.com

RedExtension@transitchicago.com

Chicago Transit Authority Strategic Planning, 10th floor Attn: RPM Project or RLE Project 567 W. Lake Street Chicago, IL. 60661-1465

Following public input, the CTA will deliver draft environmental studies for both RPM Phase One and RLE to the FTA as part of the process to request federal funding. Timing for construction starts on each project is dependent upon the receipt of funding for each project. By the beginning of May, the CTA will release a request for Letters of Interest and Qualifications (LIQ) for Preliminary Engineering (PE) services for Phase One of RPM.

For more information about the Red Purple Modernization and Red Line Extension projects, visit transitchicago.com.

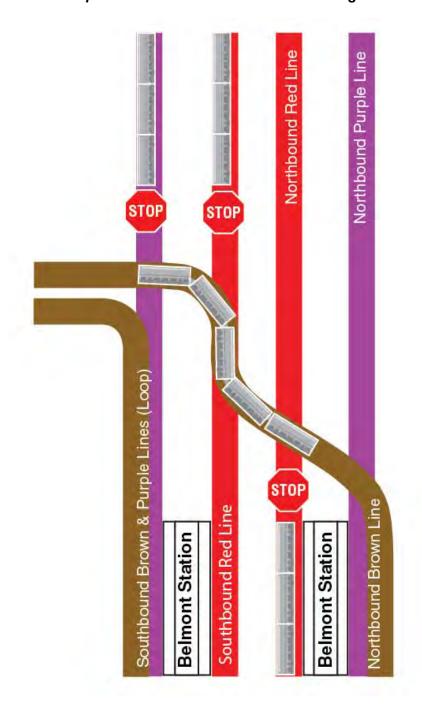
###

More Information

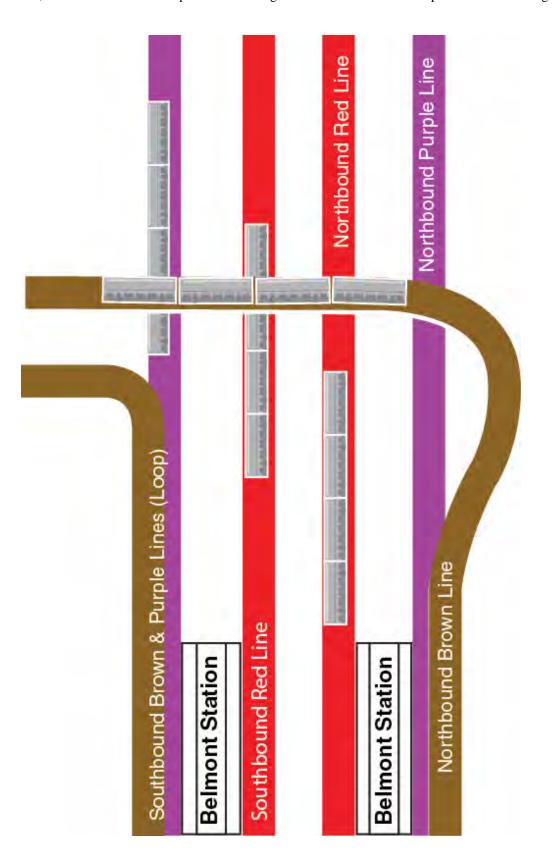
Red Line Extension Project: http://www.transitchicago.com/redeis/

Red and Purple Modernization Project: http://www.transitchicago.com/rpmproject/

Current Red-Purple and Brown Track Intersection Configuration




RPM Bypass Track Configuration



RPM Bypass Track-Level View Concept



RPM Bypass Street-Level View Concept



7 of 9

Bryn Mawr Station Interior Concept



Bryn Mawr Platform Concept



Bryn Mawr Station Entry (Street View) Concept

8 of 9



Back to News

©2014 Chicago Transit Authority | Terms of Use | Privacy | Unsubscribe | Jobs | Contact Us | RSS | Social Media







9 of 9





You're invited to attend a CTA open house on the

Red Line Extension Project

When and Where?

Tuesday, May 13, 2014

5:30 to 7:30 p.m.

Palmer Park Gymnasium

201 E. 111th Street

Chicago, IL 60628

This location is served by:

CTA Bus #34, #111, #119; Pace Bus #353; and Metra Electric 111th Street (Pullman).

This facility is accessible to people with disabilities.

At the open house, you will learn more about the proposed alternatives, hear about anticipated project benefits and impacts, and have the opportunity to provide feedback.

What's New with the Red Line Extension Project?

Since the RLE Project open house meeting during the summer of 2011, we have been preparing a Draft Environmental Impact Statement (EIS) based on the technical analysis of impacts of the alternatives. Findings from this preliminary impact analysis of the alternatives will be discussed at the Open House. CTA welcomes your comments and feedback about the RLE Project alternatives and potential impacts, which will be incorporated into the Draft EIS.

This project is one part of CTA's Red Ahead Program, a comprehensive initiative for maintaining, modernizing, and expanding Chicago's most-traveled rail line.

Do you require assistance?

If you require an interpreter, including sign language services, or other accommodations at this meeting, contact Gerald Nichols, CTA Government and Community Relations, at least five days prior to the meeting at 312-681-2807 or GNichols@transitchicago.com.

Para informacion en Español, llame al 312-681-2807

Customer Information: 1-888-YOUR-CTA (1-888-968-7282)



RedExtension@transitchicago.com













Usted está invitado a una reunión abierta al público sobre el proyecto

Extensión de la Línea Roja

¿Cuándo y Dónde?

Martes, 13 de Mayo del 2014 5:30 p.m. a 7:30 p.m.

Gimnasio de Palmer Park 201 E. 111th Street Chicago, IL 60628

Este lugar es accesible por: Las rutas de autobus #34, #111, #119; Autobús Pace #353; y Metra Electric 111th Street (Pullman).

Las instalaciones son accesibles para las personas con discapacidad.

Durante la reunión, usted se informará acerca de las alternativas propuestas y los beneficios e impactos anticipados. También tendrá la oportunidad de compartir sus preferencias y sugerencias.

¿Qué hay de nuevo con la Extensión de la Línea Roja?

Desde la última reunión de la Extensión de la Línea Roja en el verano del 2011, CTA ha estado preparando el borrador de la Declaración de Impacto Ambiental, basada en el análisis técnico de los impactos de las alternativas. Las conclusiones de este análisis preliminar de las alternativas será discutido en la reunión. CTA con gusto acepta sus comentarios y sugerencias acerca de las alternativas y los impactos del proyecto de Extensión de la Línea Roja, los cuales serán incorporados en el borrador de la Declaración de Impacto Ambiental.

Este proyecto es una parte del programa Red Ahead Program de la CTA, una iniciativa comprensiva para mantener, modernizar y extender la línea de tren más usada en Chicago.

¿Requiere Asistencia?

Si usted necesita un intérprete, incluyendo servicios de lenguaje de señas, u otros servicios especiales durante la reunión, comuníquese con Gerald Nichols, oficial de relaciones gubernamentales y comunitarias para la CTA, al (312) 681-2807 o GNichols@transitchicago.com por lo menos cinco días antes de la reunión.

Llame al 312-681-2807 para información en español

Información a los clientes: 1-888-968-7282



RedExtension@transitchicago.com













Appendix A Meeting Notifications

Press Release

Flyers

Website

Social Media Updates

Postcard

E-blast

Transit Alert Card

Media Articles



Line, CTA's busiest rail line (4/17/2014)

Project Status

In accordance with the National Environmental Policy Act (NEPA), the CTA and the Federal Transit Administration (FTA) have initiated the environmental review process for this project and are preparing an Environmental Impact Statement (EIS). An EIS compares the positive and negative environmental impacts of the various project alternatives.



See alternatives under consideration and learn more about the project, here.

Get Involved and Stay Informed

Public and agency input is important. This website will keep you informed about the proposed project, the planning process, and opportunities for public input and participation.

If you have any questions related to the Chicago Transit Authority's proposed Red Line Extension, or would like to be added to the project mailing list for future updates, please contact us at:

RedExtension@transitchicago.com

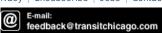
Chicago Transit Authority Strategic Planning & Policy, 10th Floor Attn: Red Line Extension 567 W. Lake Street Chicago, IL 60661-1465

©2014 Chicago Transit Authority | Terms of Use | Privacy | Unsubscribe | Jobs | Contact Us | RSS | Social Media











Travel Info How to Ride News & Initiatives Shop Online Business About Us

CTA Home : News & Initiatives : Planning & Expansion : Red Line Extension

@ the CTA Newsletter

Charter a Train

Developer Center

Going Green

Open Data

Performance

Planning & Expansion

Red Ahead

Red & Purple Modernization Project

Red Line Extension

Yellow Line Extension

Orange Line Extension

Alternatives Analysis Studies (and archives)

Circle Line Alternatives Analysis

Jeffery Jump

Ashland Bus Rapid Transit (BRT)

Blue Line Forest Pk. Br. Feas./Vision Study

Press Releases

Public Art

Reports & Notices

System Improvement Projects

Ventra

Videos

Winter Preparedness



Quick Links

Home

About / Alternatives
Environmental Review
FAQ



About the Red Line Extension

Connecting 95th Street Station to 130th Street

Overview

The Chicago Transit Authority (CTA) is proposing to make transportation improvements by extending the Red Line from the 95th Street Terminal to the vicinity of 130th Street. This project is one part of the Red Ahead Program to extend and enhance the entire Red Line.

See a PDF summary of the project

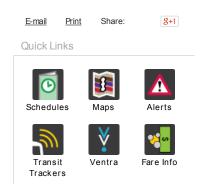
Purpose & Need

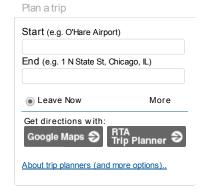
The purpose of the Red Line Extension is to:

- Reduce commute times for residents both within and south of the project area
- Improve mobility and accessibility for low-income and transit-dependent residents in the project area.
- Improve rapid transit rail service to isolated areas and provide viable linkages to affordable housing, jobs, services, and educational opportunities, thereby enhancing livability and neighborhood vitality.
- Improve connections and linkages of public transportation modes in the project area.
- Foster economic development in the project area, where new stations/stops may serve as catalysts for neighborhood revitalization and help reverse decades of disinvestment in local business districts.

The RLE Project is needed to respond to the following problems:

- Transit trips to jobs are longer for Far South Side residents compared to the Chicago region as a whole.
- Transit-dependent populations lack direct access to rapid transit rail service
- The project area is geographically isolated from major activity centers and lacks viable transportation options, which limits access to affordable housing and supporting infrastructure.
- Existing transit markets are underserved and transit connectivity is challenging in the project area.
- Disinvestment and limited economic development in the project area have





System Status

Systemwide:

New Schedules in Effect (All Train Routes)

Trains:

Red Line	Significant Delays
Blue Line	Normal Service
Brown Line	Normal Service
Green Line	Planned Work w/Station(s) Bypassed
Orange Line	Normal Service
December 1 in a	N
Purple Line	Normal Service
Pink Line	Normal Service

Buses:

Routes with Current Alerts (View All):

1	2	<u>3</u>	<u>4</u>	<u>7</u>	<u>8</u>
<u>11</u>	<u>15</u>	20	24	<u>29</u>	<u>36</u>
<u>37</u>	<u>39</u>	<u>44</u>	<u>49</u>	<u>49B</u>	<u>56</u>
<u>59</u>	<u>60</u>	<u>62</u>	<u>63W</u>	<u>65</u>	<u>66</u>
<u>70</u>	<u>72</u>	<u>120</u>	<u>121</u>	<u>124</u>	<u>132</u>
<u>156</u>	170	<u>171</u>	172	192	

More:

See all Alerts Accessibility

negatively impacted Far South Side communities.

Project Alternatives

Several alternatives, which included different routes and technologies, were considered during the Alternatives Analysis process. The alternatives were then narrowed down through public and agency feedback to the four alternatives described here. These alternatives are being analyzed in the Draft Environmental Impact Statement.

No Build Alternative

The No Build Alternative is defined as the existing transportation system plus any committed transportation improvements that are already in the Chicago Metropolitan Agency for Planning (CMAP) Fiscal Year 2010-2015 Transportation Improvement Program (TIP). All elements of the No Build Alternative are included in each of the other alternatives.

The No Build Alternative would include the following:

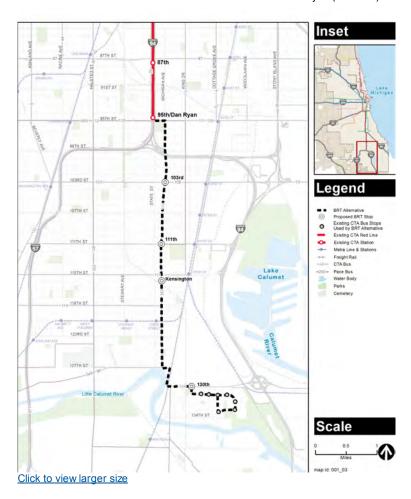
- · Existing transportation system
- Committed transportation improvements including bridge reconstructions, 95th Street Terminal Improvement Project, several road improvement projects including resurfacing and coordination of signal timing, work on Metra's facilities, construction of a bicycle/pedestrian multi-use trail, and preservation of historic facilities
- Bus transit service focused on the preservation of existing services and projects

Bus Rapid Transit (BRT) Alternative

The proposed Bus Rapid Transit (BRT) Alternative (formerly referred to as the transportation system management alternative) would operate between the existing 95th Street Terminal and the intersection of 130th Street and Eberhart Avenue via East 95th Street, Michigan Avenue, East 127th Street, South Indiana Avenue, and East 130th Street. The BRT would operate in mixed traffic and would not include new dedicated bus lanes.

The BRT Alternative would include the following features:

- Transportation improvements that are already in the Chicago Metropolitan Agency for Planning Fiscal Year 2010-2015 Transportation Improvement Program as described in the No Build Alternative
- 5.5 mile BRT service from 95th Street Terminal with four stops at 103rd Street, 111th Street, Kensington Avenue, and 130th Street
- New park & ride facilities at all stops
- Traffic signal priority at signalized intersections along 95th Street,
 Michigan Avenue, and 130th Street



Union Pacific Railroad (UPRR) Rail Alternative – Locally Preferred Alternative

The proposed UPRR Rail Alternative would extend the heavy rail transit line from the existing Red Line 95th Street Terminal to 130th Street. The UPRR Rail Alternative would operate on an elevated structure heading south from 95th Street along the I-57 Expressway for nearly one-half mile until reaching the UPRR corridor in the vicinity of Eggleston Avenue. The alignment would then turn south along the UPRR corridor to approximately 111th Street where it would turn southeast. East of South Prairie Avenue, the alignment would cross over the Canadian National/Metra Electric tracks near 119th Street, where it would transition to an at-grade profile and then continue southeast along the Northern Indiana Commuter Transportation District Chicago South Shore & South Ben Railroad (NICTD/CSS & SBRR) right-of-way using a portion of the Indiana Harbor Belt (IHB) alignment to terminate at 130th Street. The UPRR Alternative was selected by the Chicago Transit Board as the Locally Preferred Alternative on August 12, 2009.

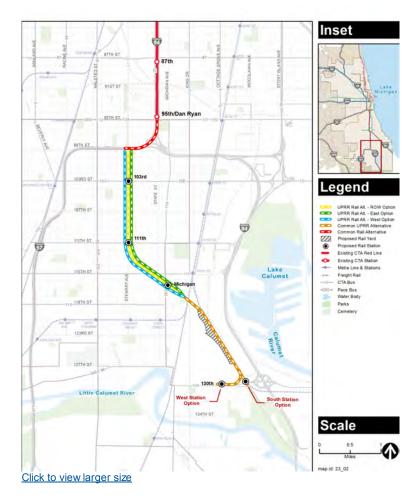
The Locally Preferred Alternative would include the following features:

- Transportation improvements that are already in the Chicago Metropolitan Agency for Planning Fiscal Year 2010-2015 Transportation Improvement Program as described in the No Build Alternative
- 5.3-mile heavy rail transit line extension from 95th Street Terminal to 130th Street
- Four new stations at 103rd Street, 111th Street, Michigan Avenue, and 130th Street
- New park & ride and bus terminal facilities at each station
- Bus transit service from the south to the new stations for faster travel to downtown Chicago
- · New yard and shop at 120th Street

Three alignment options are being studied in the Draft EIS:

- Right-of-Way (ROW) Option
- The ROW Option was identified during the environmental analysis. As part of this option, the UPRR freight trains would relocate to another area (as part of a separate project), and new elevated CTA Red Line tracks would be built in the space where the Union Pacific freight rail tracks are now. This option would be contingent upon the UPRR relocating. The Chicago Department of Transportation (CDOT) has been working with the affected railroads to assess the technical and operational feasibility of such relocation. The results of CDOT's analysis will help to inform the feasibility of this new option.
- East Option
 As part of the East Option, CTA tracks would be placed immediately adjacent to the UPRR right-of-way to the east.
- West Option
 As part of the West Option, CTA tracks would be placed immediately adjacent to the UPRR right-of-way to the west.

Two options for the 130th Street terminal station are being studied in the Draft EIS. The South Station Option would be located to the west of the NICTD/CSS & SBRR right-of-way at 130th Street. The West Station Option would be located along the north side of 130th Street to the west of the NICTD/CSS & SBRR route.



Halsted Rail Alternative

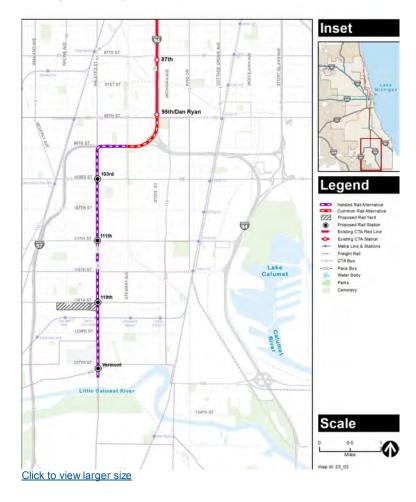
The proposed Halsted Rail Alternative would extend the rail line from the existing 95th Street Terminal to the intersection of Halsted Street and Vermont Avenue near 127th Street.

The Halsted Alternative would operate on an elevated structure between the existing 95th Street Terminal and the intersection of Halsted Street and Vermont Avenue near 127th Street. The alignment would follow the median of the I-57 Expressway until reaching Halsted Street. It would then turn south


onto Halsted Street and continue to Vermont Avenue.

The Halsted Alternative would include the following features:

- Transportation improvements that are already in the Chicago Metropolitan Agency for Planning Fiscal Year 2010-2015 Transportation Improvement Program as described in the No Build Alternative
- 5-mile heavy rail transit line extension from 95th Street Terminal to the intersection of Halsted Street and Vermont Avenue
- Four new stations at 103rd Street, 111th Street, 119th Street, and Vermont Avenue
- · New park & ride facilities at each station
- Bus transit service from the south to the new stations for faster travel to downtown Chicago
- New yard and shop at 119th Street



©2014 Chicago Transit Authority | Terms of Use | Privacy | Unsubscribe | Jobs | Contact Us | RSS | Social Media







Languages [En] [Pl] [Zh] [Es]



Travel Info How to Ride News & Initiatives Shop Online Business About Us

<u>CTA Home</u>: <u>New s & Initiatives</u>: <u>Planning & Expansion</u>: <u>Red Line Extension</u>

@ the CTA Newsletter

Charter a Train

Developer Center

Going Green

Open Data

Performance

Planning & Expansion

Red Ahead

Red & Purple Modernization Project

Red Line Extension

Yellow Line Extension

Orange Line Extension

Alternatives Analysis Studies (and archives)

Circle Line Alternatives Analysis

Jeffery Jump

Ashland Bus Rapid Transit (BRT)

Blue Line Forest Pk. Br. Feas./Vision Study

Press Releases

Public Art

Reports & Notices

System Improvement Projects

Ventra

Videos

Winter Preparedness



Quick Links

Home
About / Alternatives
Environmental Review
FAQ



Environmental Review

Overview

The National Environmental Policy Act (NEPA) requires evaluation of potential environmental impacts associated with federal projects and actions. In accordance with the NEPA, the Chicago Transit Authority (CTA) and the Federal Transit Administration (FTA) are preparing an Environmental Impact Statement (EIS) that will evaluate the environmental effects of constructing and operating the proposed extension.

Environmental Impact Statement

The CTA is currently in the process of preparing a Draft EIS. The Draft EIS will include an evaluation of the No Build Alternative, the BRT Alternative, the UPRR Rail Alternative, and the Halsted Rail Alternative. The Draft EIS will describe the alternatives, the existing environmental setting, the potential impacts from construction and operation of the alternatives, and proposed mitigation measures to reduce or eliminate potential impacts.

The purpose of the EIS is to study, in a public setting, the effects of the proposed project and its alternatives on the quality of the physical, human and natural environment. Areas to be evaluated for potential impacts from construction and operation of the proposed project include, but are not limited to:

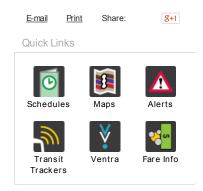
- Transportation
- · Land use and economic development
- · Displacement and relocation of existing uses
- · Neighborhood and community
- · Visual and aesthetic
- · Noise and vibration
- Safety and security
- · Historic and cultural resources
- · Hazardous materials
- Air quality
- Wetlands
- · Water quality
- Floodplains
- · Vegetation and wildlife habitat
- · Threatened and endangered species
- · Geology and soils
- Energy
- Environmental Justice

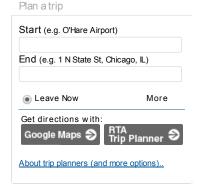
The evaluation will reveal the extent to which the proposed project will or will not affect these areas. Measures to avoid, minimize, and mitigate potential adverse impacts will also be identified and evaluated.

To keep you informed about the proposed Red Line Extension Project, a newsletter was sent out in Summer 2013 and is available here.

Schedule

The CTA expects to publish the Draft EIS in early 2015 for public review. The public will have an opportunity to comment on the published Draft EIS during





System Status

Systemwide:

New Schedules in Effect (All Train Routes)

Trains:

Red Line	Significant Delays
Blue Line	Normal Service
Brown Line	Normal Service
Green Line	Planned Work w/Station(s) Bypassed
Orange Line	Normal Service
Purple Line	Normal Service
Pink Line	Normal Service
Yellow Line	Normal Service

Buses:

Routes with Current Alerts (View All):

<u>1</u>	<u>2</u>	<u>3</u>	<u>4</u>	<u>7</u>	8
<u>11</u>	<u>15</u>	20	24	29	<u>36</u>
<u>37</u>	<u>39</u>	44	<u>49</u>	<u>49B</u>	<u>56</u>
<u>59</u>	<u>60</u>	<u>62</u>	<u>63W</u>	<u>65</u>	<u>66</u>
<u>70</u>	<u>72</u>	<u>120</u>	<u>121</u>	<u>124</u>	132
<u>156</u>	<u>170</u>	<u>171</u>	<u>172</u>	<u>192</u>	

More:

See all Alerts Accessibility

a 45-day public comment period. During the review period, CTA will host public hearings to receive comments on the Draft EIS from the public and agencies. The CTA will then prepare a Final EIS that will include responses to public comments received in Draft EIS, the environmental analysis of the single NEPA Preferred Alternative, and a list of committed final mitigation measures.

The FTA will consider the Final EIS and prepare a Record of Decision (ROD) selecting the preferred alternative including mitigations for adverse impacts. Issuance of the ROD indicates that CTA has satisfied all of the requirements of the NEPA. The issuance of the ROD will allow CTA to move forward with engineering and construction of the project.

The project schedule is dependent on federal reviews and approvals and funding availability.

August 2011 Open House

The CTA hosted an Open House in August 2011 to keep the public informed about the proposed Red Line Extension.

Tuesday, August 2, 2011, 6:00 p.m. to 8:30 p.m. St. John Missionary Baptist Church 211 E. 115th Street, Chicago, IL 60628

Open House Exhibit Boards - August 2011

Scoping and Scoping Meetings

The process of determining the scope, focus, and content of an EIS is known as "scoping." Scoping meetings are an opportunity to obtain information from the public and governmental agencies. The scoping process asks agencies and interested parties to provide input on the proposed alternatives, the purpose and need for the project, the proposed topics of evaluation, and potential effects and mitigation measures to be considered.

The official public comment period for scoping concluded on October 27, 2009. The comments received are summarized in the Scoping Report. Input received during scoping is used to refine the project purpose and need and alternatives, and to direct the analysis of environmental impacts. Public input is also used to help planners avoid potential impacts, and to identify potential mitigation measures.

Red Line Extension Scoping Report (.pdf)

Scoping report - revised June, 2010. Appendices are available as separate files.

Red Line Extension Scoping Report Appendices A-G (.pdf)

Public Participation Plan, Notice of Intent, Participating Agencies, Participating Agency Invitation Letters, Agency Scoping Meeting, Agencies and Organizations Notified of Scoping, Notification Materials

Red Line Extension Scoping Report Appendices H-K (.pdf)

Scoping Meeting Materials, Meeting Presentation, Meeting Exhibit Boards, Public Scoping Meeting Transcripts

Red Line Extension Scoping Report Plain Text Supplement for Appendices H-J (.txt)

This text-only supplement describes Scoping Meeting Materials, Meeting Presentation, Meeting Exhibit Boards

Red Line Extension Scoping Report Appendix L Public Comments 1-95 (.pdf)

Red Line Extension Scoping Report Appendix L Public Comments 96-171 (.pdf)

Red Line Extension Scoping Report Appendix L Public Comments 172-259 (.pdf)

Red Line Extension Scoping Report Appendix L Public Comments 260-344 (.pdf)

Red Line Extension Scoping Report Appendix M (.pdf)

Agency Comments - revised June, 2010

Alternatives Analysis

The purpose of the Alternatives Analysis (AA) Study, which ended in August 2009, was to examine a wide range of potential transportation options. In the AA process, the project's purpose and need were identified, alternatives that meet the purpose and need were developed and evaluated, and comprehensive and ongoing public involvement was initiated. Many different transportation alternatives were identified in the AA process. Based on public comment and an evaluation of those options against criteria that included cost, environmental factors, and feasibility considerations, the number of options was narrowed. There were three screening stages and the results of each screening stage were presented at public meetings. At each stage, there was an opportunity for the public to review and comment on the results. The end result of the AA process was the selection of a Locally Preferred Alternative by the Chicago Transit Board on August 12, 2009.

Screen 1 Analysis

The CTA held public open houses to receive input on preliminary findings from Screen 1 of the Alternatives Analysis Study for the proposed Red Line Extension.

Tuesday, April 10, 2007, 6-8 p.m. Chicago State University, New Academic Library, 4th Floor Auditorium 9501 S. King Drive, Chicago, IL 60628

Wednesday, April 11, 2007, 6-8 p.m. West Pullman Branch, Chicago Public Library 830 W. 119th St., Chicago, IL 60628

Presentations delivered at the Screen 1 meetings are available at the links below:

Public Meeting Presentation Part 1 - April 2007 (3 MB PDF)
Public Meeting Presentation Part 2 - April 2007 (2 MB PDF)
Public Meeting Presentation - April 2007 (Text version)

Public Meeting Display Boards - April 2007 (3 MB PDF)
Public Meeting Display Boards - April 2007 (Text version)

Public Meeting Comment Card - April 2007 (0.4 MB PDF)

The official public comment period for the study's Screen 1 preliminary findings meeting concluded on May 11, 2007. Full documentation of all comments and questions as well as complete responses are provided in the following files:

Screen 1 Public Comment Database (0.1 MB PDF)
Screen 1 Responses to Public Comments (0.1 MB PDF)

Screen 2 Analysis

The CTA held public open houses to present possible transit technologies and alignments in a study area bordered by 95th Street on the north, Ashland Avenue on the west, Stony Island Avenue on the east, and the Cal-Sag Channel/Little Calumet River and 134th Street on the south.

Wednesday, December 3, 2008, 6-8 p.m. Historic Pullman Visitor Center 11141 South Cottage Grove, Chicago, IL 60628

Thursday, December 4, 2008, 6-8 p.m. Woodson Regional Chicago Public Library 9525 South Halsted Street, Chicago, IL 60628

Presentations delivered at the Screen 2 meetings are available at the links below:

<u>Public Meeting Presentation Part 1 – December 2008</u> (2.8 MB PDF) <u>Public Meeting Presentation Part 2 - December 2008</u> (3.8 MB PDF) <u>Public Meeting Presentation - December 2008</u> (Text version) Public Meeting Display Boards Part 1 - December 2008 (2 MB PDF)
Public Meeting Display Boards Part 2 - December 2008 (2.4 MB PDF)
Public Meeting Display Boards - December 2008 (Text version)

Public Meeting Comment Card - December 2008 (0.4 MB PDF)

The official public comment period for the study's Screen 2 preliminary findings meeting concluded on December 18, 2008. Full documentation of all comments and questions as well as complete responses are provided in the following files:

Screen 2 Public Comment Database (0.1 MB PDF)
Screen 2 Responses to Public Comments (0.1 MB PDF)

Screen 3 Analysis

The CTA invited the public to open houses to present preliminary Screen 3 findings and a recommendation of a locally preferred alternative, which concluded the Alternatives Analysis study for the Red Line Extension.

Wednesday, June 3, 2009, 6-8 p.m. Olive-Harvey College, Cafeteria 10001 South Woodlawn Avenue, Chicago, IL 60628

Thursday, June 4, 2009, 6-8 p.m. Woodson Regional Chicago Public Library 9525 South Halsted Street, Chicago, IL 60628

Presentations delivered at the Screen 3 meetings are available at the following links:

Public Meeting Presentation Part 1 – June 2009 (1.4 MB PDF)
Public Meeting Presentation Part 2 – June 2009 (2.9 MB PDF)
Public Meeting Presentation - June 2009 (Text version)

<u>Display Boards Part 1 - June 2009</u> (2.4 MB PDF) <u>Display Boards Part 2 - June 2009</u> (3.4 MB PDF) <u>Display Boards - June 2009</u> (Text version)

<u>Display Maps – HRT UPRR Alternative</u> (1.2 MB PDF) <u>Display Maps – HRT Halsted Alternative</u> (0.9 MB PDF) <u>Public Meeting Comment Card</u> (0.4 MB PDF)

The official public comment period for the study's Screen 3 findings and preliminary recommendation for a locally preferred alternative concluded on June 25, 2009. Full documentation of all comments and questions as well as complete responses are provided in the following files:

Screen 3 Public Comment Database (0.1 MB PDF) Screen 3 Responses to Public Comments (0.1 MB PDF)

Locally Preferred Alternative Report

TTY: 1-888-CTA-TTY1

1-888-YOUR-CTA

©2014 Chicago Transit Authority | Terms of Use | Privacy | Unsubscribe | Jobs | Contact Us | RSS | Social Media



Languages [En] [Pl] [Zh] [Es]

search



Travel Info How to Ride News & Initiatives Shop Online About Us Business

CTA Home : News & Initiatives : Planning & Expansion : Red Line Extension

@ the CTA Newsletter

Charter a Train

Developer Center

Going Green

Open Data

Performance

Planning & Expansion

Red Ahead

Red & Purple Modernization Project

Red Line Extension

Yellow Line Extension

Orange Line Extension

Alternatives Analysis Studies (and archives)

Circle Line Alternatives Analysis

Jeffery Jump

Ashland Bus Rapid Transit (BRT)

Blue Line Forest Pk. Br. Feas./Vision Study

Press Releases

Public Art

Reports & Notices

System Improvement **Projects**

Ventra

Videos

Winter Preparedness



A: In the current project planning phase, the operating hours for the proposed extension are assumed to be the same as for the current Red Line, which operates 24 hours every day of the year.

Quick Links

Home About / Alternatives Environmental Review FAO

Q: Would CTA need to buy private property because of the location of the proposed extension?

A: Yes, CTA would need to buy private property for each of the build alternatives. The number of properties impacted varies by alternative; between approximately 52 and 259 properties could be impacted. Final property acquisition requirements would be confirmed as project engineering proceeds. Property owners will be paid not less than fair market value for their land and buildings, and may be eligible for compensation equal to the original purchase price of the property. They would also be assisted in relocating their businesses or dwellings, per the Federal Uniform Act on



Red Line Extension Project: FAQ

The Chicago Transit Authority (CTA) knows residents and potential Red Line riders have questions about this proposed extension.

Q: How would CTA fund this proposed project?

A: Two types of funding are needed for the proposed extension - capital and operating. Capital funding (construction funding) for the proposed extension is provided partially by the Federal Transit Administration (FTA), through its "New Starts" grant program. This program provides funding for major public transit infrastructure projects throughout the United States through a highly competitive process. CTA is currently in the environmental review phase of that process that will allow the agency to apply for funding. Upon successfully advancing through the FTA's process, a project would be qualified to receive a Full Funding Grant Agreement (FFGA) from the Federal Transit Administration. The FFGA typically covers about half of a project's capital cost. Other non-federal funds will comprise the remainder of capital funding. Once the proposed extension is built and operational, CTA's operating budget would support day-to-day service.

Q: When would the extended Red Line be open for use? A: No timeline has yet been established. Project schedule is dependent on

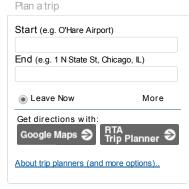
federal reviews and approvals and funding availability.

Q: When would construction begin on the proposed Red Line Extension? A: No timeline has yet been established. Project schedule is dependent on

federal reviews and approvals and funding availability.

Q: What will be the operating hours for the proposed extension?

E-mail Print Share: 8+1 Quick Links Schedules Transit Trackers



System Status

Systemwide: New Schedules in Effect (All Train Routes)

Trains:

Red Line	Significant Delays
Blue Line	Normal Service
Brown Line	Normal Service
Green Line	Planned Work w/Station(s) Bypassed
Orange Line	Normal Service
Purple Line	Normal Service
Pink Line	Normal Service
Yellow Line	Normal Service

Buses:

Routes with Current Alerts (View All):

<u>1</u>	<u>2</u>	<u>3</u>	<u>4</u>	<u>7</u>	8
<u>11</u>	<u>15</u>	20	24	29	<u>36</u>
<u>37</u>	<u>39</u>	44	<u>49</u>	<u>49B</u>	<u>56</u>
<u>59</u>	<u>60</u>	<u>62</u>	<u>63W</u>	<u>65</u>	<u>66</u>
<u>70</u>	<u>72</u>	<u>120</u>	<u>121</u>	<u>124</u>	132
<u>156</u>	<u>170</u>	<u>171</u>	172	<u>192</u>	

More:

See all Alerts Accessibility relocation assistance and property acquisition. When a single alternative or option is chose, CTA will work with the community and property owners (including the UPRR) to minimize property impacts.

Q: Will there be places to park near the new stations? A: New park & ride lots are proposed at each new station.

Q: How would this proposed extension impact the natural environment and the community?

A: Potential impacts to the environment are being studied in the Draft Environmental Impact Statement (EIS). The Draft EIS will:

- Identify and evaluate measures to avoid, minimize and mitigate adverse impacts.
- Describe the potential environmental effects of the proposed Red Line Extension improvements and the steps that will be taken to alleviate them. Typically, environmental reviews for proposed transit projects address:
- Transportation
- · Land use and economic development
- · Displacement and relocation of existing uses
- · Neighborhood and community
- · Visual and aesthetic
- · Noise and vibration
- · Safety and security
- · Historic and cultural resources
- · Hazardous materials
- · Air quality
- Wetlands
- · Water quality
- Floodplains
- · Vegetation and wildlife habitat
- · Threatened and endangered species
- · Geology and soils
- Energy
- · Environmental Justice

Q: How would this proposed extension impact noise in the community?

A: The Draft Environmental Impact Statement (EIS) will evaluate the potential for noise impacts to the surrounding community. If it is determined that there could be noise impacts, then mitigation measures to reduce those impacts would be proposed in the Draft EIS such as welded rail, closed deck structures, and noise barriers. During the public review of the Draft EIS, you will have an opportunity to review and comment on the analysis and the proposed mitigation measures.

Q: What is the economic impact of this proposed extension?
A: The Draft Environmental Impact Statement (EIS) will evaluate the fiscal and economic benefits and potential impacts of the proposed extension. During the public review of the Draft EIS, you will have an opportunity to review and comment on the economic analysis. Numerous transit studies suggest that transit investments result in economic development. CTA estimates between 2,600 and 4,100 jobs would be created during Red Line Extension construction. In addition, new stations may serve as catalysts for neighborhood revitalization and help reverse decades of disinvestment in local business districts

Q: How would the proposed Red Line Extension affect current CTA services, both during construction of the new service and during operation of the new service?

A: The specifics of construction for the proposed Red Line Extension have not been established yet. CTA's general guidelines minimize the effects of construction on existing transit services. However, bus reroutes are possible. Once the proposed extension is complete, existing bus routes may be changed to complement the new high-capacity transit service. Depending on the specific route of the service, the number of routes feeding into the 95th

Street Terminal may be reduced, which would also reduce congestion in and around this facility.

Q: Is it possible that at some point this proposed Red Line Extension could go even farther to the Gary Airport and South Bend, Indiana? A: At this point CTA's proposal for the Red Line Extension is limited to the project's defined study area, which is bounded by the Little Calumet River and 134th Street on the South. Any initiative to further expand service to the Gary Airport and South Bend, Indiana, would merit further investigation and its own planning study.

Q: If the CTA already has a Locally Preferred Alternative, why is the Draft Environmental Impact Statement (EIS) still studying two other build alternatives?

A: The federal National Environmental Policy Act (NEPA) process requires that we evaluate a range of alternatives in the EIS along with the Locally Preferred Alternative and a No Build Alternative (which looks at the existing transportation system, plus any committed transportation improvements that already are in the Chicago Metropolitan Agency for Planning Fiscal Year 2010 to 2015 Transportation Improvement Program). Other alternatives to be evaluated in the Draft EIS would include a Bus Rapid Transit Alternative and an elevated transit line along Halsted Street (which would not impact any parkland but could have other impacts). Federal law protects parklands from use by transportation projects unless there are no feasible or prudent alternatives that avoid the use of parklands. Project planning must include all possible planning to minimize harm to parklands and therefore, the Halsted Alternative will be evaluated in further detail in the Draft EIS. Based on the environmental analysis and public feedback received in the Draft EIS, a single NEPA preferred alternative will be selected and proposed in the Final EIS.

Q: For the Locally Preferred Alternative near the Union Pacific Railroad (UPRR) tracks, has CTA talked with Union Pacific representatives?

A: CTA has had preliminary conversations with UPRR and will continue to coordinate with the railroad as plans proceed. The UPRR requires that the CTA tracks be located at least 50 feet from the existing freight tracks due to safety considerations.

Q: Can engineering design be done at the same time as the Environmental Impact Statement is being drafted?

A: As part of the new Moving Ahead for Progress in the 21st Century Act (MAP-21) policy, environmental review is completed during the Project Development Phase. The Engineering Phase is the next step, during which engineering and design is completed. The timing for the Engineering Phase is subject to funding availability and federal approvals. Currently, CTA has not secured approval and funding for the Engineering Phase.

Q: How does work on the other Red Ahead projects affect progress on the Red Line Extension?

A: Red Line Extension project is one part of the Red Ahead Program to extend and enhance the entire Red Line. The Red Ahead program consists of separate projects with their own separate sources of potential funding and timelines. These projects are mutually beneficial and are combined into the Red Ahead program to ensure that they are coordinated efficiently.

Q: What portion of the extension would be elevated?
A: The UPRR Rail Alternative would operate on an elevated structure from approximately 95th Street up to 119th Street, where it would transition to an at-grade profile and then continue at grade before terminating in the vicinity of 130th Street. The terminal station would be at-grade, whereas other stations would be elevated. The Halsted Rail Alternative would operate on an elevated structure from 95th Street to the intersection of Halsted Avenue and

Q: Would this extension connect to existing Metra Electric or South Shore services?

Vermont Avenue and all stations on this alternative would be elevated.


A: There is potential for connection of the proposed Red Line Extension to the Northern Indiana Commuter Transportation District (NICTD) South Shore Commuter Rail Line in the vicinity of 130th Street, where the two lines would

be adjacent to each other. This potential connection will be explored in further detail during the engineering phase. A connection between the Red Line Extension and Metra Electric District at Kensington/115th Street station is not possible, as the proposed Red Line Extension routing crosses the Metra Electric District Line approximately one-half mile to the south of the Kensington/115th Street station.

Q: Is CTA coordinating with Metra on the Red Line Extension?
A: CTA is coordinating with Metra on our progress with the Red Line
Extension project. Metra is a participating agency in the environmental review
process for the Red Line Extension.

©2014 Chicago Transit Authority | Terms of Use | Privacy | Unsubscribe | Jobs | Contact Us | RSS | Social Media

Languages [En] [Pl] [Zh] [Es]























You're invited to attend a CTA open house on the

Red Line Extension Project

Since the RLE Project open house meeting during the summer of 2011, we have been preparing a Draft Environmental Impact Statement (EIS) based on the technical analysis of impacts of the alternatives. Findings from this preliminary impact analysis of the alternatives will be discussed at the Open House. CTA welcomes your comments and feedback about the RLE Project alternatives and potential impacts, which will be incorporated into the Draft EIS.

This project is one part of CTA's Red Ahead Program, a comprehensive initiative for maintaining, modernizing, and expanding Chicago's most-traveled rail line.

When and where?

Tuesday, May 13, 2014 5:30 to 7:30 p.m.

Palmer Park Gymnasium 201 E. 111th Street Chicago, IL 60628

This location is served by: CTA Bus #34, #111, #119; Pace Bus #353; and Metra Electric 111th Street (Pullman).

This facility is accessible to people with disabilities.

www.transitchicago.com/redeis • RedExtension@transitchicago.com Para informacion en Español, llame al 312-681-2807 Customer Information: 1-888-YOUR-CTA (1-888-968-7282)





Chicago Transit Authority Strategic Planning, 10th Floor 567 West Lake Street Chicago, IL 60661-1465

Do you require assistance?

If you require an interpreter, including sign language services, or other accommodations at this meeting, contact Gerald Nichols, CTA Government and Community Relations, at least five days prior to the meeting at 312-681-2807 or GNichols@transitchicago.com.







You're invited to attend a CTA

OPEN HOUSE

on Red Line Extension (RLE) Project

Since the last RLE Project open house meeting during the summer of 2011, CTA has been preparing a Draft Environmental Impact Statement (EIS) to evaluate the impacts of three potential build alternatives for the project. At the open house, you will learn more about the proposed alternatives, hear about anticipated project benefits and impacts of the alternatives under consideration, and have the opportunity to provide feedback. CTA welcomes your comments about the RLE Project alternatives and potential impacts, which will be incorporated into the Draft EIS.

Learn More About the Project!

CTA encourages you to visit the <u>RLE webpage</u> to get more information about the project. The RLE Project is one part of the <u>Red Ahead</u> Program, a comprehensive initiative for maintaining, modernizing and expanding Chicago's most traveled rail line. Thank you for your continued interest.

RLE Project Team
Chicago Transit Authority

When and Where?

Tuesday, May 13, 2014 5:30 to 7:30 p.m.

Palmer Park Gymnasium 201 East 111th Street Chicago, IL 60628

This location is served by: CTA Bus #34, #111, #119; Pace Bus #353; Metra Electric 111th Street (Pullman).

This facility is accessible to people with disabilities.

Do you require assistance?

If you require an interpreter, including sign language services, or other accomodations at this meeting, contact Gerald Nichols, CTA Government and Community Relations, at least five days prior to the meeting at (312) 681-2807 or gnichols@transitchicago.com.

visit www.transitchicago.com/redeis • email RedExtension@transitchicago.com
Para informacion en Espanol, llame al 312-681-2807 • Customer Information: 1-888-YOUR-CTA (1-888-968-7282)

unsubscribe from this list | update subscription preferences | view email in browser

Copyright © 2014 Chicago Transit Authority, All rights reserved.

Our mailing address is:

Chicago Transit Authority Strategic Planning, 10th Floor 567 W. Lake Street Chicago, IL 60661-1465

Add us to your address book





You're invited to attend a CTA

OPEN HOUSE

on Red Line Extension (RLE) Project

At the open house, you will learn more about the three potential build alternatives for the project, hear about anticipated project benefits and impacts of the alternatives under consideration, and have the opportunity to provide feedback. CTA welcomes your comments about the RLE Project alternatives and potential impacts, which will be incorporated into the Draft Environmental Impact Statement.

Learn More About the Project!

CTA encourages you to visit the <u>RLE webpage</u> to get more information about the project. The RLE Project is one part of the <u>Red Ahead</u> Program, a comprehensive initiative for maintaining, modernizing and expanding Chicago's most traveled rail line. Thank you for your continued interest.

RLE Project Team
Chicago Transit Authority

When and Where?

Tuesday, May 13, 2014 5:30 to 7:30 p.m.

Palmer Park Gymnasium 201 East 111th Street Chicago, IL 60628

This location is served by: CTA Bus #34, #111, #119; Pace Bus #353; Metra Electric 111th Street (Pullman).

This facility is accessible to people with disabilities.

Do you require assistance?

If you require an interpreter, including sign language services, or other accomodations at this meeting, contact Gerald Nichols, CTA Government and Community Relations, at least five days prior to the meeting at (312) 681-2807 or gnichols@transitchicago.com.

visit www.transitchicago.com/redeis • email RedExtension@transitchicago.com
Para informacion en Espanol, llame al 312-681-2807 • Customer Information: 1-888-YOUR-CTA (1-888-968-7282)

unsubscribe from this list | update subscription preferences | view email in browser

Copyright © 2014 Chicago Transit Authority, All rights reserved.

Our mailing address is:

Chicago Transit Authority Strategic Planning, 10th Floor 567 W. Lake Street Chicago, IL 60661-1465

Add us to your address book

CTA Open House

Red Line Extension Project - Progress Update

At the Red Line Extension (RLE) Project open house, you will learn more about the proposed alternatives, hear about anticipated project benefits and impact, and have the opportunity to provide feedback.

What's New with the Red Line Extension Project?

Since the RLE Project open house meeting during the summer of 2011, CTA has been preparing a Draft Environmental Impact Statement (EIS) based on the technical analysis of impacts of the alternatives. Findings from this preliminary impact analysis of the alternatives will be discussed at the open house.

CTA welcomes your comments and feedback about the RLE Project alternatives and potential impacts, which will be incorporated into the Draft EIS.

Tuesday, May 13, 2014 5:30pm to 7:30pm Palmer Park Gymnasium* 201 E. 111th Street, Chicago

Learn more about the project at transitchicago.com/redeis.

*Facility accessible to people with disabilities

transitchicago.com

cta



Appendix A Meeting Notifications

Press Release

Flyers

Website

Social Media Updates

Postcard

E-blast

Transit Alert Card

Media Articles



Early & Often

http://politics.suntimes.com/article/chicago/cta-announces-final-two-options-red-line-extension-route/tue-04152014-613pm



The 95th Street station is now the end of the Red Line. That station is due for a major renovation, and the CTA is looking at routes to extend the Red Line to 130th Street. | Sun-Times File Photo

CTA weighs two options for Red Line extension route

TUE. 04/15/2014 - 6:13PM

FRAN SPIELMAN AND ROSALIND ROSSI

@FSPIELMAN | EMAIL

The CTA has narrowed to two the routes for a long-awaited Red Line extension from 95th to 130th Street — one down the middle of busy Halsted Street, the other mostly running along existing freight tracks.

Ald. Anthony Beale (9th), whose South Side ward would be most heavily affected by the extension, was briefed on the options Tuesday. The chairman of the City Council's Transportation Committee emerged with a ringing endorsement of the alternative that steers clear of Halsted.

That option for the \$2 billion, 5-mile-plus extension generally follows freight tracks operated by the Union Pacific Railroad. A large portion of the tracks run along Eggleston — four blocks west of the existing 95th Street station — and curve eastward as they move farther and farther south.

The CTA's plan calls for four new stations: at 103rd, 111th, 115th and 130th, with a combined total of up to 2,000 "Park & Ride" spaces, the alderman said.

In addition, construction of a new, \$240 million station at the end of the current Red Line, at 95th Street, is due to begin this year and follows massive improvements to Red Line track from Cermak to 95th, completed last October.

"Halsted Street is wide open. Putting elevated tracks down the middle of the street would disrupt the integrity and cosmetics of Halsted. It would hurt existing businesses. I don't think anybody wants that," Beale said.

CTA President Forrest Claypool could not be reached for comment on Tuesday's briefing.

Union Pacific spokesman Mark Davis said Tuesday that the CTA approached the railroad about the possibility of extending the Red Line about a year ago and "we haven't heard anything back since."

However, Davis said, "If they want to approach us again, I'm sure our team would be happy to talk with them."

Davis noted that CTA trains, which are powered by an electrified third rail, cannot travel on the same tracks as diesel freight trains.

That means the option Beale favors would require the CTA to build its own tracks, either alongside the UP track or above them. Elevating the tracks could present its own set of problems, considering the hazardous materials freight trains sometimes carry. Davis did not immediately know whether any hazardous materials are transported on the portion of UP track in question.

Either way, the CTA would be required to obtain right-of-way from the railroad, Davis said. Another question is whether UP owns a wide enough right-of-way to allow another set of tracks to be built.

"From a safety standpoint, putting a commuter train next to freight lines — you need wider areas. It's a complex negotiation to make that happen," Davis said.

Mayor Rahm Emanuel campaigned on a promise to rebuild the 95th Street station and extend the Red Line South to 130th Street.

The mayor also sold aldermen on his risky, \$425 million plan to close the Red Line for five months with the argument that the line needed to be rebuilt before it could be extended.

Now that the possible routes for an extension have been narrowed from five to two, the next step is an exhaustive set of community hearings to decide which option South Side residents favor and how much parking they want at each station.

Beale called it "phase four" of seven or eight hurdles that must be cleared before construction can begin — in three or four years, at the earliest.

The biggest question is whether the CTA can persuade the federal government to bankroll the \$2 billion project.

Beale believes the chances are good and not just because of the clout Emanuel carries as a former North Side congressman who served as White House chief-of-staff under President Barack Obama.

"That's a huge ask from the federal government. But, we've been talking about the Red Line extension since I was a kid. Since I've been chairman, I've made this a priority. So has the mayor. I have all the confidence in the world it's going to happen," Beale said.

"95th Street is not the end of the city. What about people who need access to jobs downtown and deserve the right get there in a timely manner? Now that we've completed the Red Line upgrade and the [\$240 million] 95th Street Station reconstruction is about to start, we can walk right into the extension that will finally complete the Red Line from one end of the city to the other."

If federal funding falls short, Beale said the Red Line extension could be a candidate for Emanuel's much-ballyhooed Infrastructure Trust to persuade private investors to bankroll projects Chicago can't afford to build on its own.

That option would likely require CTA riders to pay higher fees to guarantee private investors an attractive return on their money.

"If we have to, we can look at it, but only if it's the only way," Beale said.

"We don't want to put an extra fee on top [of CTA fares]. If we can get the money from the federal government, we can keep the fees down. We're gonna

lean on the federal government for funding first. My emphasis is on the federal government — not the trust."

The extension of the Red Line is part of the CTA's "Red Ahead" project to extend and enhance the CTA's most-traveled rail line. The project includes improvements on the Red Line as well as upgrades to the line it connects into at its north end — the Purple Line — all the way to the last stop, at Linden in Wilmette.

Chicago Sun-Times

http://www.suntimes.com/news/metro/26869554-418/cta-narrows-possible-routes-for-proposed-red-line-expansion.html#.U1rcFVVdV8F

CTA narrows possible routes for proposed Red Line expansion

BY FRAN SPIELMAN AND ROSALIND ROSSI Staff Reporters April 15, 2014 10:04PM

The 95th Street station is now the end of the Red Line. That station is due for a major renovation, and the CTA is looking at routes to extend the Red Line to 130th Street. | Sun-Times File Photo

The CTA has narrowed to two the routes for a long-awaited Red Line extension from 95th to 130th Street — one down the middle of busy Halsted Street, the other mostly running along existing freight tracks.

Ald. Anthony Beale (9th), whose South Side ward would be most heavily affected by the extension, was briefed on the options Tuesday. The chairman of the City Council's Transportation Committee emerged with a ringing endorsement of the alternative that steers clear of Halsted.

That option for the \$2 billion, 5-mile-plus extension generally follows freight tracks operated by the Union Pacific Railroad. A large portion of the tracks run along Eggleston Avenue until about 111th Street, then curve east.

The CTA's plan calls for four new stations: at 103rd, 111th, 115th and 130th, with a combined total of up to 2,000 "Park & Ride" spaces, the alderman said.

Construction of a new, \$240 million station at the end of the current Red Line, at 95th Street, is due to begin this year and follows massive improvements to Red Line tracks from Cermak to 95th, completed last October.

Elevated tracks "would disrupt the integrity and cosmetics of Halsted. It would hurt existing businesses. I don't think anybody wants that," Beale said.

CTA President Forrest Claypool could not be reached for comment on Tuesday's briefing.

Union Pacific "would be happy to talk" with the CTA about extending the Red Line, spokesman Mark Davis said Tuesday, but he noted CTA trains, powered by an electrified third rail, can't use the same tracks as diesel freight trains.

That means the option Beale favors would require the CTA to build its own tracks, either alongside the UP track or above them.

Either way, the CTA would be required to obtain right-of-way from the railroad, Davis said. Another question is whether UP owns a wide enough right-of-way to allow another set of tracks to be built.

"From a safety standpoint, putting a commuter train next to freight lines — you need wider areas," Davis said.

Mayor Rahm Emanuel campaigned on a promise to rebuild the 95th Street station and extend the Red Line South to 130th Street.

Now that the possible routes have been narrowed from five to two, the next step is an exhaustive set of community hearings to decide which option South Side residents favor and how much parking they want at each station.

The biggest question is whether the CTA can persuade the federal government to bankroll the \$2 billion project.

Beale believes the chances are good and not just because of the clout Emanuel carries as a former North Side congressman who served as White House chief of staff under President Barack Obama.

"That's a huge ask from the federal government. But, we've been talking about the Red Line extension since I was a kid. Since I've been chairman, I've made this a priority. So has the mayor. I have all the confidence in the world it's going to happen," Beale said.

"95th Street is not the end of the city."

If federal funding falls short, Beale said the Red Line extension could be a candidate for Emanuel's much-ballyhooed Infrastructure Trust to persuade private investors to bankroll projects Chicago can't afford to build on its own.

That option would likely require CTA riders to pay higher fees to guarantee private investors an attractive return on their money.

"If we have to, we can look at it, but only if it's the only way," Beale said.

Chicago Tribune

 $\frac{\text{http://www.chicagotribune.com/news/local/breaking/chi-cta-to-redo-4-north-side-red-line-stations-20140416,0,6118418.story?page=2\&r=1662C3061245J7V}{\text{20140416,0,6118418.story?page=2\&r=1662C3061245J7V}}$

Red Line to get North Side overhaul, while South Siders decry wait

Residents react to the news that 16 buildings could be razed to make way for an expansion for the Brown, Purple, and Red line trains at Belmont.



Residents react to the news that 16 buildings could be razed to make way for an expansion for the Brown, Purple, and Red line trains at Belmont.

By Jon HilkevitchTribune reporter

8:32 p.m. CDT, April 16, 2014

The CTA said Wednesday it is moving forward with a multibillion-dollar overhaul of the Red Line's aging north branch tracks and stations, just hours after South Siders aired complaints to the agency's board that Mayor Rahm Emanuel's promised southern extension of the same rail line was moving too slowly.

CTA officials later said they also were planning a "major announcement" for Thursday about the 5 1/2-mile extension, envisioned to run from the current 95th Street terminal to about 130th Street and feature four new stops.

Despite the strong billing, however, Thursday's disclosure will focus primarily on that project moving deeper into an ongoing environmental impact study, officials said.

It's an incremental step in a long process. Ultimately, the planned rail service enhancement would provide vital transportation links to downtown and other areas of the city from some of the poorest and transit-underserved communities in the U.S., officials have said.

That's in contrast to Wednesday's more definitive announcement that four north-branch stations — Lawrence, Argyle, Berwyn and Bryn Mawr — will be replaced and that track in that area will be upgraded to allow faster trains, starting no sooner than in 2017. That work comes with a commitment of some amount of federal money and would be the first phase of a \$4 billion-plus rehab project along the Purple and northern Red lines.

And for Emanuel, getting closer to breaking ground on the extension would likely help to shore up support among African-American voters, which Tribune polling shows has fallen since his election.

But transit officials have not even hinted when construction might begin. That's because the Red Line south extension project, estimated to cost \$2.3 billion, has no funding for construction currently.

The 59,000 residents of the Greater Roseland area are "growing impatient" with elected officials about the slow pace of progress on the extension, the Rev. Paul Brown, representing the Zion Temple Missionary Baptist Church and the Developing Communities Project, testified before the CTA board Wednesday. He said "a sense of urgency" is needed.

"I simply do not understand why the communities that seem to have your attention have succeeded while we are clearly failing," Brown said.

The CTA last year spent \$425 million to rebuild the tracks on the Red Line south branch from Cermak-Chinatown to 95th Street, cutting up to 10 minutes each way between 95th Street and downtown. A \$240 million expansion and overhaul of the crowded 95th Street terminal begins this year. But the Red Line south ext**ension hasn't taken off, despite pledges** from a handful of past CTA presidents dating to the mid-1990s.

Current CTA president Forrest Claypool said Wednesday that he cannot speak about earlier decisions.

"Mayor Emanuel has been here less than three years and in that three years I think this has been on a very fast trajectory," Claypool said. "The federal government makes it a very extensive process ... where you are basically starting from scratch as a new start. It is very onerous and time-consuming, but we are moving that as fast as possible."

The CTA is counting on federal funding to finance the bulk of the extension work, but current federal transportation spending legislation expires at the end of September and many experts consider it a long shot that a new spending plan will be approved soon.

There is, however, the commitment to some as-yet-unknown level of federal funding for the CTA's modernization of the Red Line north branch and the Purple Line. The multi-year project will involve replacing stations, deteriorated tracks and outdated signals as well as rebuild structure on a 9.6-mile stretch from north of the Belmont station through Evanston to the Linden station in Wilmette.

The overall goals are to increase capacity on the Red and Purple lines by 20 to 50 percent, reduce travel times, alleviate overcrowded station platforms and provide access for transit riders with disabilities, officials said.

The Federal Transit Administration, which allocates money for large-scale transit projects across the **nation**, **recently listed the CTA's Red**-Purple Modernization project as the first project in the U.S. eligible for a new pot of money under a so-**called "core capacity"** program, which is aimed at helping cities renew heavily used transit lines. No specific dollar pledge has been made yet. The U.S. Department of Transportation has recommended spending a total of \$275 million in fiscal 2015 on all eligible core capacity projects in the U.S.

The CTA said in documents released in March that it expects to seek \$1.5 billion from the FTA to begin the Purple Line and Red Line north branch work. More funding could be sought later from different pots of federal money, officials said.

The CTA said Wednesday that it will start the ball rolling by rebuilding the four contiguous stations that date to the early 1900s, as well as conduct track and structure work on the Red Line north branch, at an estimated cost of \$1.13 billion.

"Some of this infrastructure has stood since the last time the Chicago Cubs won the World Series (in 1908)," Steele said.

The Argyle and Bryn Mawr stations were built in 1908, according to the CTA. Berwyn was built in 1916 and Lawrence in 1923. The complete redo will include the installation of elevators to make the stations accessible to disabled riders.

Officials said it is too early to know how the work will affect service.

The North Side project's total cost is \$4.7 billion, according to the FTA.

In addition to the four stations, the nearby Wilson station will also be rebuilt as part of a previously announced and already funded \$203 million project that is set to begin this fall.

Meanwhile, an extension of the Red Line south branch has been sought for decades by South Siders, and at different points in time labeled as a high priority by mayors and CTA presidents. In August 2009, the CTA board made it official by voting to extend the line.

The preferred route that the CTA identified in 2009 would operate on an elevated structure that heads south from 95th Street along the median of I-57 for nearly one-half mile until reaching a corridor owned by the Union Pacific Railroad, in the vicinity of Eggleston Avenue.

It would then turn south along the UP corridor to approximately 111th Street, where it would turn southeast. East of South Prairie Avenue, the alignment crosses over the Canadian National/Metra tracks near 119th Street, where it transitions to ground level and then continues southeast along the former Michigan Central/Indiana Harbor Belt railroad right-of-way to terminate in the vicinity of 130th Street.

The extension would include four stations near 103rd, 111th, 115th and 130th streets. Each new station would include park-and-ride lots and bus terminals to serve connecting riders, officials said.

Emanuel said the Red Line extension was his No. 1 transportation priority when he was campaigning for mayor, and CTA officials say the extension remains a top priority.

But riders like lifelong Chicago resident Phyllis Johnson, who spoke at a CTA board meeting Wednesday before the agency released information on either Red Line project, question whether it's the case.

"What can we do to get this ball rolling to resolve this problem?" said Johnson, a resident of the Roseland community. "Wouldn't you agree with me that it is way beyond time to extend the CTA Red Line?"

That skepticism is common on the South Side, said Ald. Howard Brookins, 21st, when reached by the Tribune on Wednesday.

"I think a lot people think that it's so far off that it won't occur for another 20 years," he said.

He said South Siders tend to feel shortchanged with it comes to public transportation, because other areas of the city have multiple CTA and Metra lines.

Tribune reporter Hal Dardick contributed.

jhilkevitch@tribune.com

Twitter @jhilkevitch

Chicago Sun-Times

http://www.suntimes.com/26889866-761/cta-plans-red-line-improvements-on-north-south-sides.html#.U1VzoVVdV8F

CTA plans Red Line improvements on North, South sides

By ROSALIND ROSSI Transportation Reporter April 17, 2014 1:10AM

North and South Side riders of the CTA's busiest rail line — the Red Line — should see improvements under plans outlined Wednesday.

For North Siders, the CTA could begin work as early as 2017 on a \$1.13 billion plan to upgrade track and rehab four stations, from Lawrence to Bryn Mawr.

The stations are among the oldest in the system, officials said. Bryn Mawr was built in 1908, when the Cubs last won the World Series.

The project is contingent on funding, but the CTA hopes to bankroll it with new federal "core capacity" money that can be tapped by older transit lines.

For South Siders, President Forrest Claypool insisted Wednesday that the CTA is "putting the pedal to the metal" on a long-awaited plan to extend the south end of the Red Line from 95th Street to 130th.

One CTA user, Phyllis Johnson, told CTA board members Wednesday that the extension once promised by former Mayor Richard J. Daley after the Red Line opened in 1969 is "becoming the dream deferred." Other lines have been extended or created while the Roseland community, which would be affected by an extension, has sat by with no transit developments, Johnson said.

The layers of requirements needed to win federal money for the \$2 billion project are "onerous," Claypool said, but Mayor Rahm Emanuel is "putting this on a faster trajectory than previous administrations."

Emanuel campaigned on extending the Red Line and has emphasized the project since his election, Claypool said.

"Mayor Emanuel's mandate to us is to modernize the Red Line, from top to bottom, from north to south, and that's what we're doing," Claypool said.

The CTA's "preferred" extension method would be to run an elevated track from the 95th Street station, along Interstate 57 to 98th Street, where the elevated tracks would run parallel with some Union Pacific freight tracks to 130th Street, Claypool said. The tracks could run to the east of UP's right of way or to the west, CTA officials said. The CTA also had considered building inside the UP's right of way, but UP has ruled that out, a UP spokesman said.

Although the UP route is the top option, the CTA must give federal authorities at least two more, Claypool said. They include running the rail extension down Halsted Street — something local Ald. Anthony Beale (9th) opposes — or doing a less expensive busrapid transit route to 130th.

Beale said Tuesday he was briefed on only two plans — the UP route and the Halsted route, leading him to believe the CTA had only two options under active consideration.

"I can see how he might have perceived it that way because that's where the focus of the conversation was," Claypool said. "But there's always been a federally required third alternative, which is the BRT."

Claypool conceded that land will have to be acquired as part of the extension project, although it's too early to say where or how many parcels.

The next step involves publication of the final environmental impact study in 2015, Claypool said.

On the North Side, the planned improvements are part of a larger project to rejuvenate the Red Line and Purple lines, from the Belmont station to the Linden Station in Wilmette. Project estimates have ranged from \$2 billion to \$4 billion.

Email rrossi@suntimes.com

Twitter @rosalindrossi

http://chicagoist.com/2014/04/17/cta officially announces red line s.php#photo-1

CTA Officially Announces Red Line South Extension, Red/Purple Line Renovation



A rendering of the proposed Belmont Overpass.(Chicago Transit Authority)



Chicago Transit Authority formally <u>released details</u> of its planned renovations of the Purple Line and Red Line north branch and the long planned extension of the Red Line's south branch Thursday and let's just say we're cautiously optimistic that maybe CTA has done some solid planning. We already know the first phase of the project, set to begin in 2017, will involve rehabbing the Lawrence, Argyle, Berwyn and Bryn Mawr Red Line stations and replacing tracks for the Red and Purple Lines at those stations to reduce slow zones. CTA has started the process of securing federal funding to extend the Red Line from its current southern endpoint at 95th Street to 130th Street, using existing freight rail tracks. That project would cost \$2.3 billion.

The aspect of the Red/Purple Line rehab we're most impressed by is a "Belmont bypass" allowing the Brown Line to continue along its route by riding above the existing Red and Purple Line rails. Currently the Brown Line has to negotiate its route by crossing those rails, resulting in 40 percent of weekday trains being <u>delayed by up to three minutes</u>.

In order for the bypass to be built CTA will have to buy 16 buildings between Belmont Avenue and Addison Street in order to make room for the project. The total cost of the Belmont bypass is included in the \$1.7 billion cost the first phase of Red and Purple Line rehab is expected to cost. CTA has been busy with infrastructure improvements lately. They rebuilt the Red Line's south branch last year at a cost of \$425 million, spent \$86 million renovating and rehabbing seven stations on the Red Line north branch two years ago, and work will begin later this year on extensive renovations to the 95th Street and Wilson Red Line stations. "With both the Red and Purple Modernization and Red Line Extension projects, we'll replace outdated infrastructure with a modern, efficient rail, and build more than five miles of new track," CTA President Forrest Claypool said. "Together these improvements will offer CTA customers faster, more reliable service, and increasing access to quality rail transportation for thousands of future riders."

http://www.nbcchicago.com/traffic/transit/CTA-Announces-Plans-For-Red-Line-Extension-and-Rehab-255653171.html

CTA Announces Plans For Red Line Extension and Rehab

Plans to extend the Red Line past 95th Street, rebuild oldest North Side stations

By Colleen Connolly

Thursday, Apr 17, 2014 | Updated 5:04 PM CDT

The CTA is planning to overhaul tracks on the North Side's Red, Brown and Purple lines, and expand Red Line service on the far South Side. Charlie Wojciechowski has details.



Red Line riders have something to look forward to in the coming years.

Chicago Transit Authority officials announced Thursday plans for rehabbing five North Side stations and building a long-awaited South Side extension. The projects are part of the first phase of the city's Red and Purple Modernization program.

The stations at Wilson, Lawrence, Argyle, Berwyn and Bryn Mawr were specified for the rehabilitation, which could begin as early as 2017. The five stations are among the oldest, having been built between 1908 and 1923.

The CTA also announced plans to build a Red-Purple Line bypass north of Belmont to eliminate delays and speed up train service where the Red, Purple and Brown Lines intersect.

On the South Side, the CTA plans to extend tracks for 5.3 miles and add four new Red Line stations south of 95th Street. Stops would be located at 103rd, 111th, 115th and 130th Streets, and up to 2,000 "Park and Ride" spaces would be added.

No date has been set to begin the construction of the new stations, but plans for the route have been narrowed down to three options. The first option is to build tracks parallel to the Union Pacific freight tracks from 98th Street to 130th Street. The

second option is to build elevated tracks above Halsted Street. The final option is to build a bus-rapid transit route to 130th Street.

Last year, the CTA <u>closed nine Red Line stops</u> south of Roosevelt Road as part of the Red Line South Track Renewal Project. The \$425 construction project repaired the crumbling tracks and reduced commute times.

http://chicago.cbslocal.com/2014/04/18/far-south-side-residents-endorse-red-line-extension/

Far South Side Residents Endorse Red Line Extension

April 18, 2014 6:11 PM



Dorothy Tucker

(CBS) – The CTA has an ambitious proposal in the works: extending the Red Line from 95th Street south to 130th, with four new stops along the way.

CBS 2's Dorothy Tucker has reaction from CTA riders.

Timothy Thomas rises every morning at 5 to catch the Pace bus near 130th.

"It's not always accurate," he says of the schedule.

But the bus is the only way to connect to the CTA train on 95th, which gets him to his job downtown. "So, if the Red Line were extended it would be great," Thomas says.

One hundred and thirtieth would be the new last stop on the Red Line extension. New, too, would be stops at 115th, 111th and 103rd. That's where Kelia Louis now catches the bus.

"That would be very convenient," Louis says.

The extension would shave 10 to 15 minutes off Louis' commute from Chicago's South Side, and even more for suburban commuters.

http://www.nwitimes.com/news/local/illinois/chicago/southeast-chicago-residents-awaiting-proposed-red-line-extension-to-th/article b5c42660-b95d-5eff-8b39-fd190ef09e0a.html

Southeast Chicago residents awaiting proposed Red Line extension to 130th Street

April 20, 2014 1:00 am • Gregory Tejeda Times Correspondent

CHICAGO | When Peggy Salazar of the Slag Valley neighborhood needs to trave

CHICAGO | When Peggy Salazar, of the Slag Valley neighborhood, needs to travel to downtown, her commute is longer than that of many suburban residents who live farther away.

Her community has only one Chicago Transit Authority route that leads downtown. It's a No. 30 South Chicago bus route that works its way from the Hegewisch station on the South Shore line at Brandon and Brainard avenues north to the Red Line train line at 69th Street.

"It's a long, slow kind of route," she said of the commute that can take 1 1/2 hours to complete.

Salazar and others at Chicago's southern end were interested in the news the CTA is looking at improvements on the Red Line trains.

For now, the focus is on building a bypass meant to ease congestion on CTA train lines that service North Side neighborhoods. CTA officials said they're also submitting applications to federal agencies for more funding for an expansion of the Red Line trains south to 130th Street.

CTA President Forrest Claypool said money is to complete environmental impact studies that began in 2011 and are required before engineering studies on the extension proposal can begin.

Officials said they will begin a community outreach program this spring meant to get local views on the project, while also allowing the CTA to disseminate information to the public about when the long-desired extension would begin. An open house already is scheduled for May 13 at Palmer Park gym, 201 E. 111th St.

What they're going to find is that some people already are working to prepare area businesses and residents for the day when a CTA train route extends nearly to Chicago's far southern border at 138th Street.

Michael LaFargue, president of the West Chesterfield Community Association, said his group and several other far South Side community organizations meet regularly to discuss the extension, which they say will revitalize businesses in their area by making it easier for people to travel so far south in Chicago.

"We want any businesses located near the train stations on the extension to be ready when it takes place," LaFargue said, adding it also would allow people to work jobs outside their home neighborhoods.

"It will provide motivation for many unemployed people to go out and get a job if we make it easier for them to get to work," he said.

LaFargue said he and other activists will be watching closely as CTA and City Hall officials act on the project.

"We're hoping this doesn't get bogged down by politics, because this is a very important project," he said.

Currently, the Red Line goes south down the middle of the Dan Ryan Expressway as far as 95th Street. In 2009, the CTA's governing board approved the concept of an extension to add stations in the Roseland neighborhood at 103rd Street, 111th Street, 116th Street and Michigan Avenue, and a final station at 130th Street near the Bishop Ford Freeway in between the Hegewisch neighborhood and the Altgeld Gardens public housing complex.

CTA officials do have an alternate route in mind that would go south along Interstate 57, then become an elevated train on Halsted Street ultimately winding up at 127th Street in Blue Island, if negotiations with the Union Pacific Railroad are unsuccessful in getting access needed to make the 130th Street extension.

But CTA officials say the route to 130th Street is the "locally preferred" route that community officials have expressed support for.

Cheryl Johnson, an Altgeld Gardens resident and head of the People for Community Recovery group, said she and her neighbors are "confident" the day will come when the extension will be built.

"Chicago is a big city that stretches so far south," Johnson said. "It isn't right that such a large part of it doesn't have train access."

She also said that with plans to build extensive parking lots around a 130th Street station to accommodate commuters, it might be possible for people from nearby suburbs such as Calumet City and Dolton to also begin using CTA trains on a regular basis.

"This would help revitalize the entire area," Johnson said. Agreeing was Peggy Salazar, executive director of the Hegewisch-based Southeast Environmental Task Force, who said people from other parts of Chicago often have trouble getting to the 10th Ward.

"When we try to bring in interns, it is hard for them to get here if they don't happen to drive," she said. "If they extend the trains and put in a 130th Street bus, it would really help improve the connection between Hegewisch and the rest of Chicago."

http://chicagomaroon.com/2014/04/21/north-side-to-see-red-line-upgrade/

Multi-billion boost to Red Line

CTA PLANS TO EXPAND RED LINE TO 130TH STREET.

Posted Apr 21, 2014 by Felicia Woron

Chicago Mayor Rahm Emanuel and the Chicago Transit Authority (CTA) recently announced plans to begin renovations of the Red and Purple Lines in 2017. The CTA hopes to begin an extension of the Red Line further south after these renovations are completed.

The agency plans to replace parts of tracks on the Red and Purple Lines as well as build at least five miles of new track as an extension of the Red Line. The Red Line currently runs from 95th Street to the Uptown neighborhood, remaining parallel for much of its length to the Purple Line, which runs from the Loop to Wilmette, a suburb north of Evanston.

In a \$1.7 billion project, what CTA President Forrest Claypool described in a CTA press release as "outdated infrastructure" will be replaced with "modern, efficient rail." Most Red and Purple Line tracks are nearly 100 years old, and a significant amount of time and money is currently spent on repairs, hindering service greatly, according to the press release. These tracks will be replaced and five stations originally built between 1908 and 1923—Wilson, Lawrence, Argyle, Berwyn, and Bryn Mawr—will be completely rebuilt, with new elevators to improve accessibility.

According to the press release, in a spot north of the Belmont station in the Lakeview neighborhood where the Red, Purple, and Brown Lines all intersect, delays of up to three minutes often occur because trains on the Red and Purple Lines must wait for Brown Line trains to cross. In order to remedy this, a bypass will be built, allowing the Brown Line to cross over the Red and Purple Lines. According to an article in *Chicagoist*, the CTA will have to buy 16 buildings between Belmont Avenue and Addison Street in order for this bypass to be built, which is included in the \$1.7 billion cost of the first phase of the project.

The second phase is a \$2.3 billion endeavor in which the Red Line will be extended from 95th Street through the Roseland community south to 130th Street, a low-income area that largely depends on public transit but lacks the infrastructure that is available in other areas. The project is expected to shorten the commute from 130th Street to downtown by 20 minutes, allowing better access to education and jobs downtown, according to the CTA press release.

http://www.progressiverailroading.com/passenger_rail/news/CTA-unveils-first-phase-of-modernization-project-Red-Line-extension-environmental-steps--40170

Rail News: Passenger Rail

CTA unveils first phase of modernization project, Red Line extension environmental steps

Chicago Transit Authority (CTA) officials late last week announced the first phase of the Red and Purple modernization program to rebuild the northern section of the Red Line and the parallel Purple Line.

They also announced the beginning of the next step in a federal process to secure funding for the Red Line extension project, which would extend the Red Line south from 95th Street to 130th Street, according to a CTA press release.

The CTA's Red Line, which runs 24/7 along 23 miles of tracks, is Chicago's busiest rail line with about 75 million annual rides.

The first phase of the Red and Purple modernization improvements will include two main components: station and track modernization from Wilson to Bryn Mawr, which entails rebuilding the Wilson, Lawrence, Argyle, Berwyn and Bryn Mawr stations and rebuilding all track, support structures, bridges and viaducts for the Red and Purple lines between Lawrence and Bryn Mawr; and construction of a Red-Purple bypass north of the Belmont Station.

The first phase of the Red and Purple modernization is estimated to cost \$1.7 billion.

The 5.3-mile Red Line extension project will extend south from the 95th Street Terminal through the greater Roseland community. Plans include construction of four new stations near 103rd Street, 111th Street, Michigan Avenue/116th Street and 130th Street, all with bus and parking facilities.

In 2011, the CTA received funding from the Federal Transit Authority to conduct the Environmental Impact Statement for the Red Line project — a major step in the multi-step federal process to secure approval and funding of the \$2.3 billion dollar project, authority officials said.

The CTA will host the following open houses to solicit public comments on the projects: May 13 for the Red Line project; May 21 for the Lawrence-to-Bryn Mawr modernization; and May 22 for the Red-Purple bypass.

http://www.bidocean.com/business-news/108966-IL--CTA-Announces-Next-Steps-in-Modernizing-the-Red-Line.html

Illinois Construction and Business News

IL - CTA Announces Next Steps in Modernizing the Red Line

April 23, 2014

CTA President Forrest Claypool recently announced the first phase of its Red and Purple Modernization (RPM) program.

Mayor Rahm Emanuel and CTA President Forrest Claypool recently announced the first phase of its Red and Purple Modernization (RPM) program, which will completely rebuild the northern section of the Red Line and the parallel Purple Line, and beginning of the next step in a federal process to secure funding for the Red Line Extension plan, which would extend the Red Line south from 95th Street to 130th Street.

These are the latest steps in the ongoing modernization of the CTA under Mayor Emanuel.

"As a world-class city, Chicago has a world-class transit service to connect residents to jobs, education, culture and above all opportunity," said Mayor Emanuel. "CTA is investing in modernizing the Red Line as part of our strategy to create a seamless, safe, and reliable transportation system for every neighborhood."

The CTA's Red Line, which runs 24/7 along 23 miles of tracks, is Chicago's busiest rail line with about 75 million annual rides.

The Red and Purple Modernization program and the Red Line Extension project are the latest in a series of Red Line projects to modernize and extend the backbone of the CTA's rail system that have been undertaken since 2011.

With a significant portion of the Red Line built more than a century ago, the improvements would address the current need to expand capacity by building new infrastructure to accommodate growing ridership. Additional Red Line modernization projects under Mayor Emanuel include:

- Successful \$425 million replacement of the Red Line South railroad in 2013, as well as station rehabilitations.
- \$86 million renewal and rehabilitation of seven far north side stations in 2012.

- \$240 million new 95th Street Terminal, work beginning in late summer.
- \$203 million Wilson station reconstruction and track and signal replacement, major construction to begin this fall.

"These projects are the next steps in our overall vision to rebuild, modernize and expand the entire Red Line," said P President Claypool. "We're already kicking off Red and Purple Modernization by beginning reconstruction of the Wilson station this fall and continuing progress on the South Side by starting the new 95th Street Terminal this summer, following the successful completion of the Red Line South reconstruction last year. With both the Red and Purple Modernization and Red Line Extension projects, we'll replace outdated infrastructure with a modern, efficient rail, and build more than five miles of new track. Together these improvements will offer CTA customers faster, more reliable service, and increasing access to quality rail transportation for thousands of future riders."

The CTA is also moving forward with its proposed Red Line Extension plan by beginning the second step of its environmental process to ultimately finish the Environmental Impact Study, which is required to begin engineering on the plan to extend the Red Line south of 95th Street to 130th Street. Both projects will include a broad community outreach process that will begin next month to solicit community feedback on both projects and provide updates on the funding process for each project.

About Red and Purple Modernization

The RPM program will proceed in phases to fully replace old, deteriorating infrastructure and stations along the entire north branch of the Red Line and the parallel Purple Line, and will pave the way for CTA to significantly increase train capacity for the next 80 years.

This section of the Red and Purple lines carries one out of every five CTA rail rides and serves customers in some of the densest, most diverse neighborhoods in Chicago. Rush-hour ridership has jumped 40 percent in the last five years alone.

Most tracks and bridges along the Red and Purple lines are nearly 100 years old. Despite rising demand, the CTA is unable to increase capacity because of the current infrastructure's age and structural limitations. Continuing to operate a busy rail line on this outdated infrastructure results in high maintenance costs, the need for frequent repairs that disrupt service and slow travel, as well as outdated stations that can't accommodate elevators or other necessary and modern amenities.

RPM will create a completely rebuilt rail line, resulting in faster, smoother rides, modern, fully ADA accessible stations along the entire corridor and more frequent train service to alleviate overcrowding.

The first phase of the RPM improvements will include two main components:

- Station and track modernization, Wilson to Bryn Mawr: Completely rebuilding the Wilson, Lawrence, Argyle, Berwyn, and Bryn Mawr stations and rebuilding all tracks, support structures, bridges and viaducts for the Red and Purple lines between Lawrence and Bryn Mawr. Replacement of the Wilson station and surrounding infrastructure begins this fall. These stations were built originally between 1908 and 1923 and the elevated support structures date back to the 1920s. The Bryn Mawr station was last updated 40 years ago, in 1974; the remaining three stations received interim station renewal work in 2012. Reconstruction of these stations will include adding elevators at each to make them accessible to customers with disabilities. The project also includes rebuilding the tracks, signals and support structures, which will significantly improve train speeds and service reliability on the slow zone-plagued stretch. (The Wilson station project is already funded from state, federal and local sources, and is currently proceeding through a separate Environmental Assessment process.)
- Construction of a Red-Purple bypass. Construction of a bypass north of the Belmont station to eliminate delays and speed up train service where the Red, Purple and Brown lines currently all intersect. The current configuration requires trains on three of four tracks to stop and wait for Brown Line trains to cross, which results in more than 40 percent of weekday trains being delayed by as much as three minutes. About 150,000 rides travel through this intersection each weekday, all of which are slowed down because trains must stop and wait for signal clearance. The structure's original 1907 design makes it difficult, under present day and service demands, to provide reliable service and makes adding service extremely challenging.

"Modernizing Red Line rail service and stations strengthens our neighborhoods by making transit more reliable and ultimately generating new economic development near revitalized stations," said Ald. Harry Osterman. "We're pleased that Mayor Emanuel and the CTA recognize the importance of safe, reliable transit in neighborhoods near the Red Line, including Andersonville, Edgewater and Uptown, and look forward to working closely with the CTA on this exciting program."

Future phases of RPM will bring the same level of infrastructure and station improvements to the remaining sections of the Red and Purple lines, from north of Belmont station to Linden station in Wilmette.

Estimated cost for the first phase of RPM is \$1.7 billion.

In November 2013, the CTA became the first transit system accepted into the Federal Transit Administration's (FTA) new Core Capacity Program that provides funding to transit systems to add capacity on existing infrastructure for future ridership growth. The RPM project is eligible for 2014 Core Capacity federal funding approved by Congress earlier this year.

About RLE

The 5.3-mile Red Line Extension project will extend south from the 95th Street Terminal through the greater Roseland community. Plans include construction of four new stations near 103rd Street, 111th Street, Michigan Avenue/116th Street and 130th Street, all with bus and parking facilities.

The RLE project will provide rapid transit rail access to a low income, transit-dependent Far South Side area that does not have direct CTA rail service. An extended Red Line will provide up to a 20-minute time savings to downtown by providing one-seat service, as opposed to the current busrail trip from 130th Street. It will also improve access to jobs and education, and foster economic development.

In 2011, the CTA received funding from the FTA to conduct the Environmental Impact Statement (EIS) for the RLE project—a major, important step in the multi-step federal process to secure approval and funding of the \$2.3 billion dollar project.

Public Input and Next Steps

The CTA will meet with community groups and host public open houses to share details and seek input on the proposed RPM and RLE projects. Members of the public can submit formal comments directly to the CTA or at public open houses where CTA and representatives will provide additional information on RPM and RLE project plans. For each project, CTA is seeking community input on the location, design, and social, economic, and environmental effects of the proposed improvements.

The Lawrence to Bryn Mawr Modernization Open House will be held Wednesday, May 21, at Truman Community College, 1145 W. Wilson Ave. from 5:30 p.m. to 7:30 p.m.

The Red-Purple Bypass Open House will be held Thursday, May 22, at the 19th District Police Station, 850 W. Addison St., from 5:30 p.m. to 7:30 p.m.

The RLE Open House will be held Tuesday, May 13, at Palmer Park Gymnasium, 201 E. 111th St., between 5:30 p.m. and 7:30 p.m.

Comments for either project can also be submitted by email or postal mail to:

RPM@transitchicago.com

RedExtension@transitchicago.com

Chicago Transit Authority Strategic Planning, 10th floor Attn: RPM Project or RLE Project 567 W. Lake Street Chicago, IL. 60661-1465

Following public input, the CTA will deliver draft environmental studies for both RPM Phase One and RLE to the FTA as part of the process to request federal funding. Timing for construction

starts on each project is dependent upon the receipt of funding for each project. By the beginning of May, the CTA will release a request for Letters of Interest and Qualifications (LIQ) for Preliminary Engineering (PE) services for Phase One of RPM.

For more information about the Red Purple Modernization and Red Line Extension projects, visit transitchicago.com.

Copyrights: Article: Bid Ocean, Inc

http://abc7chicago.com/news/red-line-extension-project-moving-forward/59881/

RED LINE EXTENSION PROJECT MOVING FORWARD



The CTA is moving forward with its plan to build a \$2.3 billion extension to the south end of the Red Line.



By Leah Hope

Wednesday, May 14, 2014

CHICAGO (WLS) --

The Chicago Transit Authority is moving forward with its largest expansion project in decades. The CTA is planning a \$2.3 billion extension to the south end of the Red Line.

Currently, 95th Street is the end of the line. CTA Red Line riders that go farther south rely on buses.

"It's a two and half trip for me, two buses and one 'L' train, each way from the doctor probably four or five times a month," said John Schellenbach, CTA rider.

A five-mile Red Line extension would be welcomed news to riders Eyewitness News spoke with on Wednesday.

"Out that way it's kinda hard catching the buses, you know, sometimes they're late. And just for the Red Line to go further, I think that would lessen traffic conditions also," said Sandra Cotton, CTA rider.

On Tuesday night, <u>CTA held an open house</u> to offer more information and get feedback. The agency is just starting the process to make the extension a reality. There are five possibilities currently, from adding new rail lines to a bus rapid transit line extended south to 130th Street.

"Our impact on natural habitats, historic properties, neighborhoods, up and down the list of concerns when you talk about churches, schools, homes," said Steve Mayberry, CTA spokesman.

A local community organization advocates for the extension to help residents in the area and the city as a whole.

"This has been something the community has desperately needed. Transit brings about business, better job opportunities, economic development," said Tiffany Hightower, Developing Communities Project.

While many support the idea of extending the Red Line, the project is still a few years out. The CTA plans to submit an environmental impact statement next year on one of those possibilities.

http://www.chicagonow.com/cta-tattler/2014/05/nearly-100-buildings-would-be-razed-to-build-preferred-red-line-south-extension/

Nearly 100 buildings would be razed to build preferred Red Line south extension

By Kevin O'Neil, Wednesday at 6:58 pm

Almost 100 residential buildings could be torn down if the "locally preferred alternative" for the Red Line south extension were to be built. That's what the <u>CTA revealed</u> at a community meeting Tuesday night.

More than 250 total land parcels would have to be acquired for the "preferred" extension alternative. From the CTA website:

The proposed UPRR Rail Alternative would extend the heavy rail transit line from the existing Red Line 95th Street Terminal to 130th Street. The UPRR Rail Alternative would operate on an elevated structure heading south from 95th Street along the I-57 Expressway for nearly one-half mile until reaching the UPRR corridor in the vicinity of Eggleston Avenue. The alignment would then turn south along the UPRR corridor to approximately 111th Street where it would turn southeast. East of South Prairie Avenue, the alignment would cross over the Canadian National/Metra Electric tracks near 119th Street, where it would transition to an at-grade profile and then continue southeast along the Northern Indiana Commuter Transportation District Chicago South Shore & South Ben Railroad (NICTD/CSS & SBRR) right-of-way using a portion of the Indiana Harbor Belt (IHB) alignment to terminate at 130th Street.

The Locally Preferred Alternative would include the following features:

- Transportation improvements that are already in the Chicago Metropolitan Agency for Planning Fiscal Year 2010-2015 Transportation Improvement Program as described in the No Build Alternative
- 5.3-mile heavy rail transit line extension from 95th Street Terminal to 130th Street
- Four new stations at 103rd Street, 111th Street, Michigan Avenue, and 130th Street

- New park & ride and bus terminal facilities at each station
- Bus transit service from the south to the new stations for faster travel to downtown Chicago
- New yard and shop at 120th Street

The <u>Sun-Times reported</u> on the impact of other alternatives:

If an elevated were built west of the UP tracks, up to 195 parcels would need to be purchased, 30 of them residential.

Another alternative, which would run the extension down the center of Halsted Street, would require seizing 110 parcels, including 17 residential ones.

A final option, involving a bus "rapid transit" system with dedicated bus lanes, would require seizing only 52 parcels, including one residential one.

In comparison, the CTA seized 40 parcels before a project to expand capacity on the Brown Line, completed in 2009.

No estimate of the maximum number of people displaced by each alternative was available.

There were lots of North Siders unhappy about just 16 buildings that would have to be razed if the <u>Belmont Flyover</u> is built. And yet I haven't heard the same cries on the Far South Side about the nearly 100 buildings with targets on their roofs. Maybe word hasn't gotten out yet.

http://chicago.curbed.com/archives/2014/05/14/cta-could-consume-259-properties-for-red-line-extension.php

CTA Could Consume 259 Properties For Red Line Extension

Wednesday, May 14, 2014, by AJ LaTrace



[photo by Flickr user vxla]

Last night at an open house, the CTA laid out its complete **\$2.3 billion** plan to extend the Red Line south to 130th Street, and revealed that in order for the ambitious expansion to happen, the transit agency would need to acquire **259 properties** along the path. The Red Line currently ends at 95th Street, and the extension would add **5.3 miles** of new track to the busy transit line. In addition to shortening commute times for South Side residents going to the Loop, the city believes that the extension would connect the neighborhoods to much needed jobs, green space, educational institutions and medical facilities. Of the 259 properties needed to complete the project, 95 contain residential buildings. The city has been ambitious with transit updates and expansions lately, however, the Red Line extension would be the CTA's biggest since the Blue Line was extended to O'Hare in the early 80s.

Chicago Sun-Times

http://www.suntimes.com/27443532-418/whistleblower-off-base-on-cta-budget-transit-agency-president-says.html#.U3pFhtJdV8E

Whistleblower off-base on CTA budget, Claypool says

BY ROSALIND ROSSI AND FRAN SPIELMAN Staff Reporters May 14, 2014 6:04PM

Updated: May 15, 2014 2:21AM

A former CTA employee who says he was axed for blowing the whistle on what he called unrealistic budget projections "has no clue what he's talking about," CTA President Forrest Claypool said Wednesday.

And the fact that, through March, the CTA's 2013 budget is coming in at \$3.8 million less than projected is no big deal, Claypool told reporters after the CTA's monthly meeting.

"We have another eight, nine months to deal with a two-tenths-of-one-percent variance, which is a rounding error in a budget of this size," Claypool said.

The CTA will adjust expenses throughout the year to make sure the agency ends the year in balance, Claypool said. Some of the variance was blamed on a brutally cold and snowy January and February that left first quarter fare revenues \$3 million under projections.

Claypool's comments came about a week after former CTA employee Casey Loop filed a whistleblower lawsuit against the transit agency, charging he was told he was being laid off less than three months after he tipped off the RTA that the CTA's 2013 budget had been packed with what he considered unrealistic and even "astonishing" projections.

They included a \$56 million labor "credit" based on an assumption that 347 vacancies would remain vacant for an entire year, Loop said. Normally, budgets assume vacancies will not be filled for about three months, allowing for a 25 percent savings, said Loop.

However, Claypool said Wednesday the 2013 budget assumed a "reasonable" percent of the agency's 11,000 total positions would be vacant during the year.

"Every public budget has a reasonable allowance to reflect the fact that there are savings and salvage from the fact that all those positions aren't filled throughout the year," Claypool said. "The CTA is no different than the city of Chicago, Cook County, the Park District."

Claypool said Loop "just didn't understand" and "has no clue what he's talking about."

Loop's suit states he was hired in February 2012 as a CTA budget project consultant; given a raise in July 2012; promoted in June 2013 to manager of performance analysis and then told in September 2013 that he was being laid off. However, Claypool insisted Loop did not get the June promotion.

"He was not promoted," Claypool said. "He volunteered to do some budget work, so that's not a promotion."

Loop's attorney, Betty Tsamis, said Wednesday that Loop "came forward in good faith because he believes in open and transparent government." She added: "We stand behind our pleadings."

Claypool also told reporters the possibility that the CTA would have to acquire 259 parcels of land, including 95 residential buildings, to extend the Red Line from 95th to 130th Street was "a normal occurrence for any major extension." Such purchases are not unusual when a transit agency must create a "brand new railroad" in an urban area, Claypool said.

Up to 259 parcels would need to be seized under one of several alternatives being considered. That particular option would place an elevated track mostly east of existing Union Pacific tracks.

Far South Side Ald. Anthony Beale (9th), chairman of the City Council's Transportation Committee, said Wednesday he's concerned about the number of residential and business parcels that must be seized to make way for the Red Line extension.

But the alderman said he doesn't "want to alarm anyone" until the CTA makes a final decision on the precise route.

"At that point, we'll make sure people are well-compensated, well-protected and not taken advantage of," Beale said.

As for whether it's worth displacing hundreds to improve transportation for tens of thousands, Beale said: "We have to do what's in the best interest of the community."

That is, making sure this 40-year-old promise is kept to run the Red Line to the end of the city. If that means displacement, we can get over that hurdle."

In other business, Claypool revealed that CTA bus drivers were expected to receive a bulletin Wednesday, reminding them to announce priority seating rules if a disabled rider is unable to find a seat. Priority seating is reserved first for the disabled, then seniors, then riders with strollers.

His comments came after Ray Yung, a disabled rider with crutches, complained that female riders with strollers have refused to give up their priority seats to him.

CTA officials also revealed that the No. 10 bus to the Museum of Science and Industry could be cancelled if its ridership does not increase. The CTA agreed Wednesday to increase the museum's contribution for that service from \$39.28 an hour to as high as \$47 an hour over the next two years. However, the bus averages 30 riders an hour; the system average is 50 riders an hour. It needs 106 riders an hour to break even, CTA Chief Planning Officer Carole Morey said.

Museum officials said they are investing \$75,000 this year on an aggressive marketing campaign to try to boost ridership.

Chicago Sun-Times

http://www.suntimes.com/27429137-761/cta-hundreds-of-parcels-might-be-needed-for-red-line-expansion.html#.U3pFVdJdV8E

CTA: Hundreds of parcels might be needed for Red Line expansion

BY ROSALIND ROSSI Transportation Reporter May 13, 2014 9:58PM

Updated: May 14, 2014 2:18AM

As many as 259 parcels of land — including 95 with residential buildings — could be seized as part of a Chicago Transit Authority plan to extend the Red Line to 130th Street, officials revealed Tuesday.

The \$2.3 billion, 5.3-mile project would be the biggest CTA extension in 30-some years — since the Blue Line was extended to O'Hare, CTA officials said.

About 200 Chicagoans showed up Tuesday night at the Palmer Park Gym, 201 E. 111th St., to view and discuss about two dozen posterboards outlining the project.

"There was a high level of interest," said CTA spokesman Steve Mayberry. "Folks wanted as much information as they could get."

One board in particular outlined what may be the most controversial numbers associated with the project — how many parcels would have to be seized to extend the Red Line to 130th Street from its current endpoint at 95th Street.

The CTA in 2009 selected a "preferred" route down the middle of I-57 to 98th St., and then alongside existing Union Pacific tracks to 130th.

Under that "preferred" route, if an elevated were built east of the UP tracks, a maximum of 259 parcels would need to be purchased, 95 of them residential, the posterboard indicated.

If an elevated were built west of the UP tracks, up to 195 parcels would need to be purchased, 30 of them residential.

Another alternative, which would run the extension down the center of Halsted Street, would require seizing 110 parcels, including 17 residential ones.

A final option, involving a bus "rapid transit" system with dedicated bus lanes, would require seizing only 52 parcels, including one residential one.

In comparison, the CTA seized 40 parcels before a project to expand capacity on the Brown Line, completed in 2009.

No estimate of the maximum number of people displaced by each alternative was available.

CTA Red Line project manager Carole Morey said all alternatives are "on equal footing" and further engineering analysis could reduce some displacements. The community will be asked for input at public hearings after an environmental assessment of each option is completed in 2015, she said.

At that time, Morey said, some citizens may want to endorse alternatives that displace fewer people.

"I think it's too early to reach any conclusions," Morey said. "We really need to hear from the community and hear their concerns."

The extension would run through such impoverished neighborhoods as Roseland and Englewood, and, it is hoped, give businesses there a boost, Mayberry said. It also would trim 20 minutes from the commute of residents near 130th, who would need only to hop a Red line train to get downtown instead of riding a bus to 95th Street and boarding the Red Line there, Mayberry said.

Email: rrossi@suntimes.com

Twitter: @rosalindrossi

http://www.redeyechicago.com/news/redeye-cta-construction-ahead-20140518,0,993517.htmlpage

By Tracy Swartz | REDEYE

You thought winter last forever. was a long season? CTA construction season can seem to

The agency is midway through projects to improve parts of the Blue and Orange line tracks, which means shuttle buses replace train service in those areas on some weekends. Meanwhile, the CTA is overhauling the Harrison Red Line stop in Printers Row, affecting Red Line service and access to that stop since last month.

Row, aftecting Red Line service and access to that stop since last mointh. The Clark/Division stop in Old Town has been undergoing a monthslong renova-tion that will include a new mezzazine this year. Also, a new Green Line stop at Cer-mak Road is underway: And let's not forget about the projects on the horizon—the agency is scheduled to begin turning the Wilson Red Line station into a transfer point for the Purple Line

Express. Additionally, there are plans to overhaul the Quincy Loop station and the 95th Street Red Line stop and combine the Madison/Wabash and Randolph/Wabash stations into a superstation in the Loop.

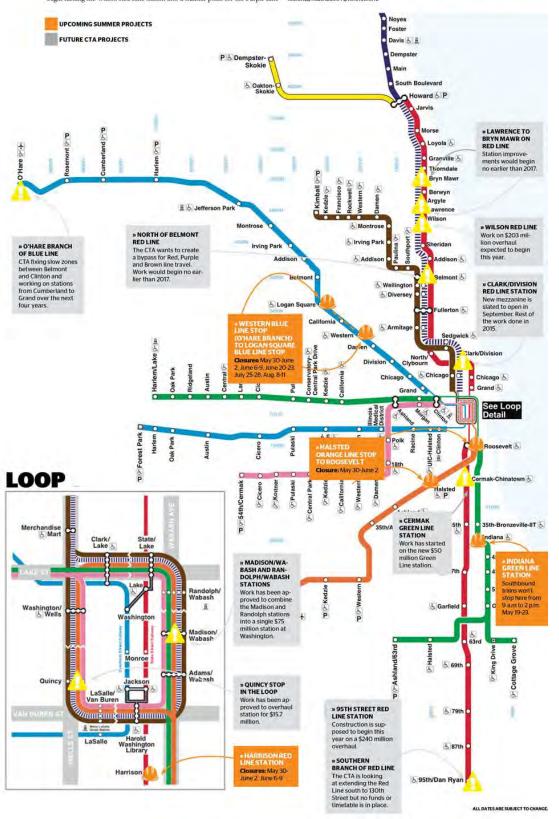
Future projects that don't have timetables include overhauling Red Line stations

Future projects that don't have timetables include overhauling Ked Line stations from Lawrence to Brym Mawr on the North Side and creating a bypass north of the Belmont stop in Lakeview to ease Red, Brown and Purple line train traffic there.

The CTA is holding a hearing about the Lawrence to Brym Mawr modernization project 5:30-7:30 p.m. Wednesday at Timana College, 145 W. Wilson Awe. A meeting about the Red-Purple Bypass project will be held 5:30 to 7:30 p.m. Thursday at the 19th District Police Department, 850 W. Addison St.

Red-Eve moneral discusses and from a site guest to from projects below.

RedEye mapped all current and future rail construction projects below. TSWART2@TRIBUNE.COM | @TRACYSWARTZ





Appendix B April 17th, 2014 Aldermanic Briefing Meeting Notes



MEETING NOTES

RE: Aldermanic Briefing – Red Line Extension Draft EIS

MEETING DATE: Thursday, April 17, 2014 - 10:00 AM

LOCATION: City Hall (406A)

ATTENDEES:

Name	Initials	Organization
April Branch	AB	Alderman Beale's Office
Brian Sleet	BS	Alderman Sawyer's Office
Carole Morey	CM	СТА
Eva-Dina Delgado	ED	CTA
Gerald Nichols	GN	CTA
Ald. Howard Brookins	НВ	21 st Ward Alderman
Jeff Wilson	JW	СТА
Lamar Brown	LB	Alderwoman Harris' Office
Loren Harris	LH	Alderwoman Harris' Office
Sonali Tandon	ST	СТА

PREPARED BY: Sonali Tandon

ISSUE DATE:

- ED kicked off the meeting and thanked everyone for attending.
- CM gave a presentation about CTA's Red Line Extension (RLE) project and discussed:
 - o the Red Ahead program and different projects that are part of it. She mentioned recent CTA board action on the 95th Street Terminal Project.
 - that CTA is pursuing New Starts federal funds for RLE and the project will have to compete with other New Starts projects in the country. Red and Purple Modernization Project, which is also part of the Read Ahead Program is pursuing Core Capacity federal funds.
 - o RLE project history, previous public involvement, and project benefits
 - the Environmental Impact Statement (EIS) process and different project alternatives for RLE
 - HB commented that although Union Pacific Railroad (UPRR) Alternative was the Locally Preferred (LPA) Alternative, it doesn't seem that is where people are and the Halsted Alternative would capture more of Chicago. He also mentioned that attendees that supported the UPRR alternative in previous RLE meetings were from Roseland. He asked if CTA had analyzed population density along different alternatives.
 - potential project impacts and mitigations including park impacts and potential displacements for each alternative



- BS asked if CTA would provide grants to residents for new windows, if there are noise impacts. CM mentioned that as part of the EIS, CTA is doing detailed noise modeling to identify impacts. Mitigation measures would accordingly be identified.
- o topic areas where minimal impacts are likely to occur
- o project funding and project development process
- BS asked about Park & Ride at 95th Street Terminal. He also requested a map of proposed RLE stops in relation to Metra stops. He also mentioned that Metra stops were not in good condition and difficult locations.
- ED mentioned that CTA will be conducting small community meetings and an Open House meeting.
- RLE collaterals and flyers in English and Spanish were handed out to the attendees and the meeting was adjourned.





Appendix C Participating Agency List, Update Letters, and Responses



Red Line Extension Project List of Cooperating and Participating Agencies

RLE Project Involvement	Category	Sub- Category	Organization	Salutation	First Name	Last Name	Title	Address 1	Address 2	City	State	Zip
Cooperating Agency	Government Agency	Federal	Federal Highway Administration	Mr.	Norman	Stoner	Division Administrator, Illinois Division Office	3250 Executive Park Drive		Springfield	IL	62703
Cooperating Agency	Government Agency	Federal	Federal Highway Administration	Mr.	Matt	Fuller	Environmental Programs Engineer	3250 Executive Park Drive		Springfield	IL	62703
Cooperating Agency	Government Agency	Federal	Federal Highway Administration	Mr.	Mike	Hine	Engineering Team Leader	3250 Executive Park Drive		Springfield	IL	62703
Cooperating	Government Agency	Federal	Federal Highway Administration		Chris	Byars	Metropolitan Transportation Engineer	200 West Adams	Suite 330	Chicago	IL	60606
Agency Participating	Government	Federal	Department of Energy	Dr.	Ernest	Moniz	Secretary	1000 Independence Ave. SW		Washington	DC	20585
Agency Participating	Agency Government	Federal	Department of Health and Human Services	Mr.	James	Galloway	Acting Regional Director - Region 5	233 N. Michigan Ave.	Suite 1300	Chicago	IL	60601
Agency Participating	Agency Government	Federal	Department of Housing and Urban Development	Ms.	Beverly	Bishop	Deputy Regional Director	77 W. Jackson Blvd.		Chicago	IL	60604
Agency Participating	Agency Government	Federal	Department of Housing and Urban Development	Ms.	Melanie	Haywood	Field Environmental Officer	77 W. Jackson Blvd.	Room 2420	Chicago	IL	60604
Agency Participating	Agency Government	Federal	Department of Housing and Urban Development	Mr.	Steve	Vahl	Region 5 Environmental Officer	77 W. Jackson Blvd.	Room 2420	Chicago	IL	60604
Agency Participating	Agency Government	Federal	Federal Emergency Management Agency	Ms.	Janet	Odeshoo	Deputy Regional Administrator,	536 S. Clark St.	6th Floor	Chicago	П	60605
Agency Participating	Agency Government	Federal	Federal Emergency Management Agency	Mr.	Nicholas	Mueller	Region V Regional Environmental Officer	536 S. Clark St.	6th Floor	Chicago	IL.	60605
Agency Participating	Agency Government	Federal	Federal Railroad Administration	Mr.	Laurence	Hasvold	Regional Administrator	200 West Adams	Suite 310	Chicago	IL IL	60606
Agency Participating	Agency Government								Suite 510			
Agency	Agency	Federal	Transportation Security Administration	Mr.	John	Pistole	Administrator	601 S. 12th St.		Arlington	VA	20598
Participating Agency	Government Agency	Federal	Transportation Security Administration	Mr.	Fred	Goodine	Section Chief, Risk Reduction, Mass Transit and Passenger Rail Branch	601 S. 12th St.		Arlington	VA	20598
Participating Agency	Government Agency	Federal	U.S. Environmental Protection Agency	Ms.	Susan	Hedman	Regional Administrator - Region 5	77 W. Jackson Blvd.		Chicago	IL	60604
Participating Agency	Government Agency	Federal	U.S. Environmental Protection Agency	Mr.	Norm	West	NEPA Review	77 W. Jackson Blvd.		Chicago	IL	60604
Participating Agency	Government Agency	Federal	U.S. Fish and Wildlife Service	Mr.	John	Rogner	Field Supervisor - Chicago Field Office	1250 S. Grove	Suite 103	Barrington	IL	60010
Participating Agency	Tribe	Tribe	Peoria Tribe of Indians of Oklahoma	Mr.	John F.	Froman	Chief	118 S. Eight Tribes Trail		Miami	ОК	74354
Participating Agency	Tribe	Tribe	Prairie Band of Potawatomi Nation	Mr.	Steve	Ortiz	Chief	16281 Q Road		Mayetta	KS	66509
Participating Agency	Tribe	Tribe	Miami Tribe of Oklahoma	Mr.	George	Strack	Tribal Historic Preservation Officer	202 S. Eight Tribes Trail		Miami	ОК	74354
Participating Agency	Tribe	Tribe	Sac and Fox Nation of Missouri	Ms.	Twen	Barton	Chairperson	305 N. Main Street		Reserve	KS	66434
Participating Agency	Tribe	Tribe	Sac and Fox Nation of Mississippi in Iowa	Mr.	Homer	Bear, Jr.	Chairman	394 Meskwaki Road		Tama	IA	52339
Participating Agency	Tribe	Tribe	Pokagon Band of Potawatomi Indians		Michael	Zimmerman	Tribal Historic Preservation Officer	58620 Sink Road		Dowagiac	МІ	49047
Participating	Tribe	Tribe	Potawatomi Nation-Hannahville Indian Community	Mr.	Earl	Meshiguad		N14911 Hannahville Blvd.		Wilson	МІ	49896
Agency Participating	Tribe	Tribe	Forest Country Potawatomi	Mr.	Phillip	Shopodock	Chariperson	P.O. Box 340		Crandon	WI	54520
Agency Participating	Tribe	Tribe	Ho-Chunk Nation	Mr.	Bill	Quackenbush	Tribal Historic Preservation Officer	P.O. Box 667P		Black River	WI	54815
Agency Participating	Tribe	Tribe	Sac and Fox Nation of Oklahoma	Ms.	Sandra	Massey	Tribal Historic Preservation Officer	Rt. 2 Box 246		Stroud	ОК	74079
Agency Participating	Tribe	Tribe	Citizen Potawatomi Nation	Mr.	John	Barrett	Chairperson	1601 S. Gordon Cooper		Shawnee	ОК	74801
Agency Participating	Government	Local	Chicago Housing Authority	Mr.	John	Gerut	Senior Vice President	60 E. Van Buren		Chicago	IL	60605
Agency Participating	Agency Government	Local	Chicago Housing Authority	Mr.	Jose Anthony	Alvarez	Development Manager, Office of	60 E. Van Buren		Chicago	IL	60605
Agency	Agency				,		Development Management					

April 17, 2014 Page 1 of 3

Red Line Extension Project List of Cooperating and Participating Agencies

					•	crating and re						
RLE Project Involvement	Category	Sub- Category	Organization	Salutation	First Name	Last Name	Title	Address 1	Address 2	City	State	Zip
Participating Agency	Government Agency	Local	Chicago Park District	Mr.	Rob	Rejman		541 N. Fairbanks		Chicago	IL	60611
Participating	Government Agency	Local	Chicago Park District	Ms.	Doreen	O'Donnell	Research and Planning Manager	541 N. Fairbanks		Chicago	IL	60611
articipating gency	Government Agency	Local	Chicago Park District	Ms.	Gia	Biagi		541 N. Fairbanks		Chicago	IL	60611
Participating	Government Agency	Local	City of Chicago Department of Business Affairs and Consumer Protection	Ms.	Norma I.	Reyes	Commissioner	50 W. Washington St.	Room 208	Chicago	IL	60602
Agency Participating	Government Agency	Local	City of Chicago Department of Housing and Economic Development	Mr.	Benet	Haller		121 N. LaSalle St	10th Floor	Chicago	IL	60602
Agency Participating	Government	Local	City of Chicago Department of Fleet and Facility Management	Mr.	Kevin	Laberge	Bureau of Environmental, Health &	30 N. LaSalle St.	Suite 300	Chicago	IL	60602
Agency Participating	Agency Government	Local	City of Chicago Department of Transportation	Ms.	Luann	Hamilton	Safety Management Director, Transportation Planning	30 N. LaSalle St.	Suite 500	Chicago	IL	60602
Agency Participating	Agency Government	Local	City of Chicago Department of Transportation	Mr.	Jeffrey	Sriver	Projects Administrator	30 N. LaSalle Street	Suite 500	Chicago	IL	60602
Agency Participating	Agency Government	Local	City of Chicago Office of the Mayor	Mr.	Joe	Deal	Director of Regional Programs	121 N. LaSalle St.	Room 509	Chicago	IL	60602
Agency Participating	Agency Government	Local	City of Chicago Police Department	Mr.	Garry	McCarthy	Superintendent	3510 S. Michigan Ave.		Chicago	IL	60653
Agency Participating	Agency Government	Local	City of Chicago Police Department	Deputy Chief	Steve	Georgas	Bureau of Patrol; Special Functions	3510 S. Michigan Ave.		Chicago	IL	60653
Agency Participating	Agency Government	Local	City of Chicago Police Department	Commander	Nancy	Lipman	Public Transportation Section	1718 S. State St.	Annex Building	Chicago	IL	60616
Agency Participating	Agency Government	Regional	Metra Commuter Rail	Ms.	Lynette	Ciavarella	Director, Planning and Analysis	547 W. Jackson Blvd.	13th Floor	Chicago	IL	60661
Agency Participating	Agency Government	Regional	Metra Commuter Rail	Mr.	David	Kralik	Department Head, Long Range	547 W. Jackson Blvd.	13th Floor	Chicago	IL	60661
Agency Participating	Agency Government	Regional	Metropolitan Water Reclamation District of Greater Chicago	Ms.	Kathleen	Meany	Planning President, Board of Commissioners	100 E. Erie St.		Chicago	IL	60611
Agency Participating	Agency Government	Regional	Metropolitan Water Reclamation District of Greater Chicago	Mr.	Joseph	Schuessler	Principal Civil Engineer	100 E. Erie St.		Chicago	IL	60611
Agency Participating	Agency Government	Regional	Regional Transportation Authority	Ms.	Leanne	Redden	Senior Deputy, Executive Director of	175 W. Jackson Blvd.	Suite 1550	Chicago	IL	60604
Agency Participating	Agency Government	Regional	Regional Transportation Authority	Mr.	Peter	Fahrenwald	Planning Manager, Regional and Corridor	175 W. Jackson Blvd.	Suite 1550	Chicago	IL	60604
Agency Participating	Agency Government	Regional	Pace	Mr.	David	Tomzik	Planning Manager, Long Range Planning	550 W. Algonquin Road		Arlington Heights	IL	60005
Agency Participating	Agency Government	Regional	Pace	Ms.	Lorraine	Snorden	Manager, Department of Planning	550 W. Algonquin Road		Arlington Heights	IL	60005
Agency Participating	Agency Government	State	Illinois Commerce Commission	Ms.	Shauna	Kelley	Services Bureau of Transportation Chief	160 N. LaSalle St.	C800	Chicago	IL	60601
Agency Participating	Agency Government	State	Illinois Commerce Commission	Mr.	Dan	Powers	Senior Rail Safety Specialist	527 East Capitol Avenue		Springfield	IL	62701
Agency Participating	Agency Government	State	Illinois Department of Natural Resources	Mr.	Marc	Miller	Director	One Natural Resources Way		Springfield	IL	62702
Agency Participating Agency	Agency Government Agency	State	Illinois Department of Natural Resources	Mr.	Steve	Hamer	Office of Realty & Environmental Planning, Division of Ecosystems &	One Natural Resources Way		Springfield	IL	62702
Participating	Government	State	Illinois Department of Transportation	Mr.	John	Fortman	Environment Deputy Director, Region 1 Engineer	201 W. Center Court		Schaumburg	IL	60196
Agency Participating	Agency Government	State	Illinois Department of Transportation	Mr.	Charles	Abraham	Division of Public and Intermodal	100 W. Randolph	Suite 6-600	Chicago	IL	60601
Agency Participating	Agency Government	State	Illinois Department of Transportation	Mr.	Joe	Shacter	Transportation Director, Department of Public and	100 W. Randolph	Suite 6-600	Chicago	IL	60601
gency articipating	Agency Government	State	Illinois Department of Transportation	Ms.	John	Baczek	Intermodal Transportation Environmental Studies Section Chief	,	3 000	Schaumburg	IL	60196
gency articipating	Agency Government	State	Illinois Environmental Protection Agency	Ms.	Lisa	Bonnett	Director	500 Stratton Office Building		Springfield	IL	62076
Agency Participating	Agency Government	State	Illinois Environmental Protection Agency	Ms.	DiAnne	Schuerman		Deputy Director's Office/MC#1		Springfield	IL	62794-9276
gency	Agency	State	illinois Litvirollinental Protection Agency	IVIS.	DIAIIIIE	Schuerman		P.O. Box 19276		ShullBusin	IL	02/94-92/0

April 17, 2014 Page 2 of 3

Red Line Extension Project List of Cooperating and Participating Agencies

RLE Project Involvement	Category	Sub- Category	Organization	Salutation	First Name	Last Name	Title	Address 1	Address 2	City	State	Zip
Participating Agency	Government Agency	State	Illinois Historic Preservation Agency	Mr.	David	Halpin	Cultural Resources Manager	#1 Old State Capitol Plaza		Springfield	IL	62701
Participating Agency	Government Agency	State	Illinois Historic Preservation Agency	Ms.	Anne	Haacker	Deputy State Historic Preservation Officer	#1 Old State Capitol Plaza		Springfield	IL	62701

April 17, 2014 Page 3 of 3

April 17, 2014

Mr. Matt Fuller Environmental Programs Engineer 3250 Executive Park Drive Springfield, IL 62703

Re: CTA Red Line Extension (RLE) Project Environmental Review Process Update

Dear Mr. Fuller:

The Federal Transit Administration (FTA) as lead agency, in cooperation with the Chicago Transit Authority (CTA) as a joint lead agency, has been working to prepare an Environmental Impact Statement (EIS) for the proposed Red Line Extension (RLE) project. The proposed project would extend the Red Line from the existing 95th Street Terminal to the vicinity of 130th Street, subject to the availability of funding.

CTA will be hosting an open house on May 13, 2014 from 5:30 p.m. to 7:30 p.m. at Palmer Park, 201 E. 111th Street, Chicago, IL 60628 to update the community on results of the environmental analysis to date and project progress. Your agency is cordially invited to attend this open house meeting. CTA continues to receive feedback on the project and potential impacts, which will be addressed in the Draft EIS. The meeting format will be an open exchange of information between the attendees and the CTA staff. There will be no formal presentation or testimony.

CTA previously held agency and public scoping meetings in September 2009, and hosted a public open house in August 2011. Since this time, CTA has been preparing the Draft EIS based on analysis of the impacts identified for each of the project alternatives. The Draft EIS is expected to be published for public review in spring 2015. The Draft EIS will document potential benefits and impacts of the Locally Preferred Alternative. This first alternative includes three possibilities: an option running along the existing freight rail tracks of the Union Pacific Railroad (UPRR) right-of-way (ROW Option), in addition to an East Option and a West Option adjacent to the UPRR tracks. The Draft EIS will also describe other build alternatives that are under consideration, including a rail alternative along Halsted Street, and a bus rapid transit (BRT) alternative along Michigan Avenue, in addition to the No Build Alternative.

In developing the Draft EIS over the last year, CTA has reached out to a number of agencies, including FHWA, regarding input on the impact assessment methodologies and the draft technical analyses in each agency's area of expertise. As the project moves forward and the Draft

EIS is further developed CTA will continue to coordinate with you on the project developments and submit a pre-draft and pre-final environmental document for your review.

Your agency has previously agreed to be a cooperating agency for this project. At this time, we would like to reconfirm your involvement as a cooperating agency and your contact information. Please respond to confirm the single point-of-contact within your organization for future coordination efforts by emailing Sonali Tandon, CTA Project Manager, at STandon@transitchicago.com with the contact's name, title, and email address. FTA and CTA will use this contact information to provide future updates about the project.

Additional information about the project is available at: transitchicago.com/RedEIS.

If you have questions regarding this process, please contact either:

Sonali Tandon, Project Manager Strategic Planning and Policy Chicago Transit Authority 567 West Lake Street Chicago, IL 60661-1465

Phone: (312) 681-4246

Email: standon@transitchicago.com

Reginald Arkell, Community Planner U.S. DOT

Federal Transit Administration, Region V 200 West Adams Street, Suite 320

Chicago, IL 60606 Phone: (312) 886-3704

Email: reginald.arkell@dot.gov

Thank you for your participation on this project.

Sincerely,

Marisol R. Simón Regional Administrator

Cc: Mike Hine, Federal Highway Administration

April 17, 2014

Dr. Ernest Moniz Secretary Department of Energy 1000 Independence Ave. SW Washington, DC 20585

Re: CTA Red Line Extension (RLE) Project Environmental Review Process Update

Dear Dr. Ernest Moniz:

The Federal Transit Administration (FTA) as lead agency, in cooperation with the Chicago Transit Authority (CTA) as a joint lead agency, has been working to prepare an Environmental Impact Statement (EIS) for the proposed Red Line Extension (RLE) project. The proposed project would extend the Red Line from the existing 95th Street Terminal to the vicinity of 130th Street, subject to the availability of funding.

CTA will be hosting an open house on May 13, 2014 from 5:30 p.m. to 7:30 p.m. at Palmer Park, 201 E. 111th Street, Chicago, IL 60628 to update the community on results of the environmental analysis to date and project progress. Your agency is cordially invited to attend this open house meeting. CTA continues to receive feedback on the project and potential impacts, which will be addressed in the Draft EIS. The meeting format will be an open exchange of information between the attendees and the CTA staff. There will be no formal presentation or testimony.

CTA previously held agency and public scoping meetings in September 2009, and hosted a public open house in August 2011. Since this time, CTA has been preparing the Draft EIS based on analysis of the impacts identified for each of the project alternatives. The Draft EIS is expected to be published for public review in spring 2015. The Draft EIS will document potential benefits and impacts of the Locally Preferred Alternative. This first alternative includes three possibilities: an option running along the existing freight rail tracks of the Union Pacific Railroad (UPRR) right-of-way (ROW Option), in addition to an East Option and a West Option adjacent to the UPRR tracks. The Draft EIS will also describe other build alternatives that are under consideration, including a rail alternative along Halsted Street, and a bus rapid transit (BRT) alternative along Michigan Avenue, in addition to the No Build Alternative.

In developing the Draft EIS over the last year, CTA has reached out to a number of participating agencies regarding input on the impact assessment methodologies and the draft technical analyses in each agency's area of expertise. As the project moves forward and the Draft EIS is

further developed, as a participating agency, you may be asked to review and comment on sections of the document. This will be your opportunity to communicate any concerns of your agency on the adequacy of the document, the alternatives considered, the anticipated impacts and proposed mitigation.

Your agency has previously agreed to be a participating agency for this project. At this time, we would like to reconfirm your involvement as a participating agency and your contact information. If you are not the right contact within your organization, or would like to designate another person for future coordination efforts, please email Sonali Tandon, CTA Project Manager, at STandon@transitchicago.com with the contact's name, title, and email address. FTA and CTA will use this contact information to provide future updates about the project.

Additional information about the project is available at: transitchicago.com/RedEIS.

If you have questions regarding this process, please contact either:

Sonali Tandon, Project Manager Strategic Planning and Policy Chicago Transit Authority 567 West Lake Street Chicago, IL 60661-1465

Phone: (312) 681-4246

Email: standon@transitchicago.com

Reginald Arkell, Community Planner

U.S. DOT

Federal Transit Administration, Region V

200 West Adams Street, Suite 320

Chicago, IL 60606

Phone: (312) 886-3704

Email: reginald.arkell@dot.gov

Thank you for your participation on this project.

Sincerely,

Marisol R. Simón Regional Administrator April 17, 2014

Mr. James Galloway Acting Regional Director - Region 5 Department of Health and Human Services 233 N. Michigan Ave. Ste. 1300 Chicago, IL 60601

Re: CTA Red Line Extension (RLE) Project Environmental Review Process Update

Dear Mr. James Galloway:

The Federal Transit Administration (FTA) as lead agency, in cooperation with the Chicago Transit Authority (CTA) as a joint lead agency, has been working to prepare an Environmental Impact Statement (EIS) for the proposed Red Line Extension (RLE) project. The proposed project would extend the Red Line from the existing 95th Street Terminal to the vicinity of 130th Street, subject to the availability of funding.

CTA will be hosting an open house on May 13, 2014 from 5:30 p.m. to 7:30 p.m. at Palmer Park, 201 E. 111th Street, Chicago, IL 60628 to update the community on results of the environmental analysis to date and project progress. Your agency is cordially invited to attend this open house meeting. CTA continues to receive feedback on the project and potential impacts, which will be addressed in the Draft EIS. The meeting format will be an open exchange of information between the attendees and the CTA staff. There will be no formal presentation or testimony.

CTA previously held agency and public scoping meetings in September 2009, and hosted a public open house in August 2011. Since this time, CTA has been preparing the Draft EIS based on analysis of the impacts identified for each of the project alternatives. The Draft EIS is expected to be published for public review in spring 2015. The Draft EIS will document potential benefits and impacts of the Locally Preferred Alternative. This first alternative includes three possibilities: an option running along the existing freight rail tracks of the Union Pacific Railroad (UPRR) right-of-way (ROW Option), in addition to an East Option and a West Option adjacent to the UPRR tracks. The Draft EIS will also describe other build alternatives that are under consideration, including a rail alternative along Halsted Street, and a bus rapid transit (BRT) alternative along Michigan Avenue, in addition to the No Build Alternative.

In developing the Draft EIS over the last year, CTA has reached out to a number of participating agencies regarding input on the impact assessment methodologies and the draft technical

analyses in each agency's area of expertise. As the project moves forward and the Draft EIS is further developed, as a participating agency, you may be asked to review and comment on sections of the document. This will be your opportunity to communicate any concerns of your agency on the adequacy of the document, the alternatives considered, the anticipated impacts and proposed mitigation.

Your agency has previously agreed to be a participating agency for this project. At this time, we would like to reconfirm your involvement as a participating agency and your contact information. If you are not the right contact within your organization, or would like to designate another person for future coordination efforts, please email Sonali Tandon, CTA Project Manager, at STandon@transitchicago.com with the contact's name, title, and email address. FTA and CTA will use this contact information to provide future updates about the project.

Additional information about the project is available at: transitchicago.com/RedEIS.

If you have questions regarding this process, please contact either:

Sonali Tandon, Project Manager Strategic Planning and Policy Chicago Transit Authority 567 West Lake Street Chicago, IL 60661-1465

Phone: (312) 681-4246

Email: standon@transitchicago.com

Reginald Arkell, Community Planner U.S. DOT

Federal Transit Administration, Region V 200 West Adams Street, Suite 320

Chicago, IL 60606 Phone: (312) 886-3704

Email: reginald.arkell@dot.gov

Thank you for your participation on this project.

Sincerely,

Marisol R. Simón Regional Administrator April 17, 2014

Ms. Beverly Bishop Deputy Regional Director Department of Housing and Urban Development 77 W. Jackson Blvd. Chicago, IL 60604

Re: CTA Red Line Extension (RLE) Project Environmental Review Process Update

Dear Ms. Beverly Bishop:

The Federal Transit Administration (FTA) as lead agency, in cooperation with the Chicago Transit Authority (CTA) as a joint lead agency, has been working to prepare an Environmental Impact Statement (EIS) for the proposed Red Line Extension (RLE) project. The proposed project would extend the Red Line from the existing 95th Street Terminal to the vicinity of 130th Street, subject to the availability of funding.

CTA will be hosting an open house on May 13, 2014 from 5:30 p.m. to 7:30 p.m. at Palmer Park, 201 E. 111th Street, Chicago, IL 60628 to update the community on results of the environmental analysis to date and project progress. Your agency is cordially invited to attend this open house meeting. CTA continues to receive feedback on the project and potential impacts, which will be addressed in the Draft EIS. The meeting format will be an open exchange of information between the attendees and the CTA staff. There will be no formal presentation or testimony.

CTA previously held agency and public scoping meetings in September 2009, and hosted a public open house in August 2011. Since this time, CTA has been preparing the Draft EIS based on analysis of the impacts identified for each of the project alternatives. The Draft EIS is expected to be published for public review in spring 2015. The Draft EIS will document potential benefits and impacts of the Locally Preferred Alternative. This first alternative includes three possibilities: an option running along the existing freight rail tracks of the Union Pacific Railroad (UPRR) right-of-way (ROW Option), in addition to an East Option and a West Option adjacent to the UPRR tracks. The Draft EIS will also describe other build alternatives that are under consideration, including a rail alternative along Halsted Street, and a bus rapid transit (BRT) alternative along Michigan Avenue, in addition to the No Build Alternative.

In developing the Draft EIS over the last year, CTA has reached out to a number of participating agencies regarding input on the impact assessment methodologies and the draft technical

analyses in each agency's area of expertise. As the project moves forward and the Draft EIS is further developed, as a participating agency, you may be asked to review and comment on sections of the document. This will be your opportunity to communicate any concerns of your agency on the adequacy of the document, the alternatives considered, the anticipated impacts and proposed mitigation.

Your agency has previously agreed to be a participating agency for this project. At this time, we would like to reconfirm your involvement as a participating agency and your contact information. If you are not the right contact within your organization, or would like to designate another person for future coordination efforts, please email Sonali Tandon, CTA Project Manager, at STandon@transitchicago.com with the contact's name, title, and email address. FTA and CTA will use this contact information to provide future updates about the project.

Additional information about the project is available at: transitchicago.com/RedEIS.

If you have questions regarding this process, please contact either:

Sonali Tandon, Project Manager Strategic Planning and Policy Chicago Transit Authority 567 West Lake Street Chicago, IL 60661-1465

Phone: (312) 681-4246

Email: standon@transitchicago.com

Reginald Arkell, Community Planner U.S. DOT

Federal Transit Administration, Region V 200 West Adams Street, Suite 320

Chicago, IL 60606 Phone: (312) 886-3704

Email: reginald.arkell@dot.gov

Thank you for your participation on this project.

Sincerely,

Marisol R. Simón Regional Administrator April 17, 2014

Ms. Melanie Haywood Field Environmental Officer Department of Housing and Urban Development 77 W. Jackson Blvd. Rm 2420 Chicago, IL 60604

Re: CTA Red Line Extension (RLE) Project Environmental Review Process Update

Dear Ms. Melanie Haywood:

The Federal Transit Administration (FTA) as lead agency, in cooperation with the Chicago Transit Authority (CTA) as a joint lead agency, has been working to prepare an Environmental Impact Statement (EIS) for the proposed Red Line Extension (RLE) project. The proposed project would extend the Red Line from the existing 95th Street Terminal to the vicinity of 130th Street, subject to the availability of funding.

CTA will be hosting an open house on May 13, 2014 from 5:30 p.m. to 7:30 p.m. at Palmer Park, 201 E. 111th Street, Chicago, IL 60628 to update the community on results of the environmental analysis to date and project progress. Your agency is cordially invited to attend this open house meeting. CTA continues to receive feedback on the project and potential impacts, which will be addressed in the Draft EIS. The meeting format will be an open exchange of information between the attendees and the CTA staff. There will be no formal presentation or testimony.

CTA previously held agency and public scoping meetings in September 2009, and hosted a public open house in August 2011. Since this time, CTA has been preparing the Draft EIS based on analysis of the impacts identified for each of the project alternatives. The Draft EIS is expected to be published for public review in spring 2015. The Draft EIS will document potential benefits and impacts of the Locally Preferred Alternative. This first alternative includes three possibilities: an option running along the existing freight rail tracks of the Union Pacific Railroad (UPRR) right-of-way (ROW Option), in addition to an East Option and a West Option adjacent to the UPRR tracks. The Draft EIS will also describe other build alternatives that are under consideration, including a rail alternative along Halsted Street, and a bus rapid transit (BRT) alternative along Michigan Avenue, in addition to the No Build Alternative.

In developing the Draft EIS over the last year, CTA has reached out to a number of participating agencies regarding input on the impact assessment methodologies and the draft technical

analyses in each agency's area of expertise. As the project moves forward and the Draft EIS is further developed, as a participating agency, you may be asked to review and comment on sections of the document. This will be your opportunity to communicate any concerns of your agency on the adequacy of the document, the alternatives considered, the anticipated impacts and proposed mitigation.

Your agency has previously agreed to be a participating agency for this project. At this time, we would like to reconfirm your involvement as a participating agency and your contact information. If you are not the right contact within your organization, or would like to designate another person for future coordination efforts, please email Sonali Tandon, CTA Project Manager, at STandon@transitchicago.com with the contact's name, title, and email address. FTA and CTA will use this contact information to provide future updates about the project.

Additional information about the project is available at: transitchicago.com/RedEIS.

If you have questions regarding this process, please contact either:

Sonali Tandon, Project Manager Strategic Planning and Policy Chicago Transit Authority 567 West Lake Street Chicago, IL 60661-1465

Phone: (312) 681-4246

Email: standon@transitchicago.com

Reginald Arkell, Community Planner U.S. DOT

Federal Transit Administration, Region V 200 West Adams Street, Suite 320

Chicago, IL 60606 Phone: (312) 886-3704

Email: reginald.arkell@dot.gov

Thank you for your participation on this project.

Sincerely,

Marisol R. Simón Regional Administrator

Mr. Steve Vahl Region 5 Environmental Officer Department of Housing and Urban Development 77 W. Jackson Blvd. Rm 2420 Chicago, IL 60604

Re: CTA Red Line Extension (RLE) Project Environmental Review Process Update

Dear Mr. Steve Vahl:

The Federal Transit Administration (FTA) as lead agency, in cooperation with the Chicago Transit Authority (CTA) as a joint lead agency, has been working to prepare an Environmental Impact Statement (EIS) for the proposed Red Line Extension (RLE) project. The proposed project would extend the Red Line from the existing 95th Street Terminal to the vicinity of 130th Street, subject to the availability of funding.

CTA will be hosting an open house on May 13, 2014 from 5:30 p.m. to 7:30 p.m. at Palmer Park, 201 E. 111th Street, Chicago, IL 60628 to update the community on results of the environmental analysis to date and project progress. Your agency is cordially invited to attend this open house meeting. CTA continues to receive feedback on the project and potential impacts, which will be addressed in the Draft EIS. The meeting format will be an open exchange of information between the attendees and the CTA staff. There will be no formal presentation or testimony.

CTA previously held agency and public scoping meetings in September 2009, and hosted a public open house in August 2011. Since this time, CTA has been preparing the Draft EIS based on analysis of the impacts identified for each of the project alternatives. The Draft EIS is expected to be published for public review in spring 2015. The Draft EIS will document potential benefits and impacts of the Locally Preferred Alternative. This first alternative includes three possibilities: an option running along the existing freight rail tracks of the Union Pacific Railroad (UPRR) right-of-way (ROW Option), in addition to an East Option and a West Option adjacent to the UPRR tracks. The Draft EIS will also describe other build alternatives that are under consideration, including a rail alternative along Halsted Street, and a bus rapid transit (BRT) alternative along Michigan Avenue, in addition to the No Build Alternative.

Your agency has previously agreed to be a participating agency for this project. At this time, we would like to reconfirm your involvement as a participating agency and your contact information. If you are not the right contact within your organization, or would like to designate another person for future coordination efforts, please email Sonali Tandon, CTA Project Manager, at STandon@transitchicago.com with the contact's name, title, and email address. FTA and CTA will use this contact information to provide future updates about the project.

Additional information about the project is available at: transitchicago.com/RedEIS.

If you have questions regarding this process, please contact either:

Sonali Tandon, Project Manager Strategic Planning and Policy Chicago Transit Authority 567 West Lake Street Chicago, IL 60661-1465

Phone: (312) 681-4246

Email: standon@transitchicago.com

Reginald Arkell, Community Planner U.S. DOT

Federal Transit Administration, Region V 200 West Adams Street, Suite 320

Chicago, IL 60606 Phone: (312) 886-3704

Email: reginald.arkell@dot.gov

Thank you for your participation on this project.

Sincerely,

Ms. Janet Odeshoo Deputy Regional Administrator, Region V Federal Emergency Management Agency 536 S. Clark St. 6th floor Chicago, IL 60605

Re: CTA Red Line Extension (RLE) Project Environmental Review Process Update

Dear Ms. Janet Odeshoo:

The Federal Transit Administration (FTA) as lead agency, in cooperation with the Chicago Transit Authority (CTA) as a joint lead agency, has been working to prepare an Environmental Impact Statement (EIS) for the proposed Red Line Extension (RLE) project. The proposed project would extend the Red Line from the existing 95th Street Terminal to the vicinity of 130th Street, subject to the availability of funding.

CTA will be hosting an open house on May 13, 2014 from 5:30 p.m. to 7:30 p.m. at Palmer Park, 201 E. 111th Street, Chicago, IL 60628 to update the community on results of the environmental analysis to date and project progress. Your agency is cordially invited to attend this open house meeting. CTA continues to receive feedback on the project and potential impacts, which will be addressed in the Draft EIS. The meeting format will be an open exchange of information between the attendees and the CTA staff. There will be no formal presentation or testimony.

CTA previously held agency and public scoping meetings in September 2009, and hosted a public open house in August 2011. Since this time, CTA has been preparing the Draft EIS based on analysis of the impacts identified for each of the project alternatives. The Draft EIS is expected to be published for public review in spring 2015. The Draft EIS will document potential benefits and impacts of the Locally Preferred Alternative. This first alternative includes three possibilities: an option running along the existing freight rail tracks of the Union Pacific Railroad (UPRR) right-of-way (ROW Option), in addition to an East Option and a West Option adjacent to the UPRR tracks. The Draft EIS will also describe other build alternatives that are under consideration, including a rail alternative along Halsted Street, and a bus rapid transit (BRT) alternative along Michigan Avenue, in addition to the No Build Alternative.

Your agency has previously agreed to be a participating agency for this project. At this time, we would like to reconfirm your involvement as a participating agency and your contact information. If you are not the right contact within your organization, or would like to designate another person for future coordination efforts, please email Sonali Tandon, CTA Project Manager, at STandon@transitchicago.com with the contact's name, title, and email address. FTA and CTA will use this contact information to provide future updates about the project.

Additional information about the project is available at: transitchicago.com/RedEIS.

If you have questions regarding this process, please contact either:

Sonali Tandon, Project Manager Strategic Planning and Policy Chicago Transit Authority 567 West Lake Street Chicago, IL 60661-1465

Phone: (312) 681-4246

Email: standon@transitchicago.com

Reginald Arkell, Community Planner U.S. DOT

Federal Transit Administration, Region V 200 West Adams Street, Suite 320

Chicago, IL 60606 Phone: (312) 886-3704

Email: reginald.arkell@dot.gov

Thank you for your participation on this project.

Sincerely,

Mr. Nicholas Mueller Regional Environmental Officer Federal Emergency Management Agency 536 S. Clark St. 6th floor Chicago, IL 60605

Re: CTA Red Line Extension (RLE) Project Environmental Review Process Update

Dear Mr. Nicholas Mueller:

The Federal Transit Administration (FTA) as lead agency, in cooperation with the Chicago Transit Authority (CTA) as a joint lead agency, has been working to prepare an Environmental Impact Statement (EIS) for the proposed Red Line Extension (RLE) project. The proposed project would extend the Red Line from the existing 95th Street Terminal to the vicinity of 130th Street, subject to the availability of funding.

CTA will be hosting an open house on May 13, 2014 from 5:30 p.m. to 7:30 p.m. at Palmer Park, 201 E. 111th Street, Chicago, IL 60628 to update the community on results of the environmental analysis to date and project progress. Your agency is cordially invited to attend this open house meeting. CTA continues to receive feedback on the project and potential impacts, which will be addressed in the Draft EIS. The meeting format will be an open exchange of information between the attendees and the CTA staff. There will be no formal presentation or testimony.

CTA previously held agency and public scoping meetings in September 2009, and hosted a public open house in August 2011. Since this time, CTA has been preparing the Draft EIS based on analysis of the impacts identified for each of the project alternatives. The Draft EIS is expected to be published for public review in spring 2015. The Draft EIS will document potential benefits and impacts of the Locally Preferred Alternative. This first alternative includes three possibilities: an option running along the existing freight rail tracks of the Union Pacific Railroad (UPRR) right-of-way (ROW Option), in addition to an East Option and a West Option adjacent to the UPRR tracks. The Draft EIS will also describe other build alternatives that are under consideration, including a rail alternative along Halsted Street, and a bus rapid transit (BRT) alternative along Michigan Avenue, in addition to the No Build Alternative.

Your agency has previously agreed to be a participating agency for this project. At this time, we would like to reconfirm your involvement as a participating agency and your contact information. If you are not the right contact within your organization, or would like to designate another person for future coordination efforts, please email Sonali Tandon, CTA Project Manager, at STandon@transitchicago.com with the contact's name, title, and email address. FTA and CTA will use this contact information to provide future updates about the project.

Additional information about the project is available at: transitchicago.com/RedEIS.

If you have questions regarding this process, please contact either:

Sonali Tandon, Project Manager Strategic Planning and Policy Chicago Transit Authority 567 West Lake Street Chicago, IL 60661-1465

Phone: (312) 681-4246

Email: standon@transitchicago.com

Reginald Arkell, Community Planner U.S. DOT

Federal Transit Administration, Region V 200 West Adams Street, Suite 320

Chicago, IL 60606 Phone: (312) 886-3704

Email: reginald.arkell@dot.gov

Thank you for your participation on this project.

Sincerely,

Mr. Laurence Hasvold Regional Administrator Federal Railroad Administration 200 West Adams Suite 310 Chicago, IL 60606

Re: CTA Red Line Extension (RLE) Project Environmental Review Process Update

Dear Mr. Laurence Hasvold:

The Federal Transit Administration (FTA) as lead agency, in cooperation with the Chicago Transit Authority (CTA) as a joint lead agency, has been working to prepare an Environmental Impact Statement (EIS) for the proposed Red Line Extension (RLE) project. The proposed project would extend the Red Line from the existing 95th Street Terminal to the vicinity of 130th Street, subject to the availability of funding.

CTA will be hosting an open house on May 13, 2014 from 5:30 p.m. to 7:30 p.m. at Palmer Park, 201 E. 111th Street, Chicago, IL 60628 to update the community on results of the environmental analysis to date and project progress. Your agency is cordially invited to attend this open house meeting. CTA continues to receive feedback on the project and potential impacts, which will be addressed in the Draft EIS. The meeting format will be an open exchange of information between the attendees and the CTA staff. There will be no formal presentation or testimony.

CTA previously held agency and public scoping meetings in September 2009, and hosted a public open house in August 2011. Since this time, CTA has been preparing the Draft EIS based on analysis of the impacts identified for each of the project alternatives. The Draft EIS is expected to be published for public review in spring 2015. The Draft EIS will document potential benefits and impacts of the Locally Preferred Alternative. This first alternative includes three possibilities: an option running along the existing freight rail tracks of the Union Pacific Railroad (UPRR) right-of-way (ROW Option), in addition to an East Option and a West Option adjacent to the UPRR tracks. The Draft EIS will also describe other build alternatives that are under consideration, including a rail alternative along Halsted Street, and a bus rapid transit (BRT) alternative along Michigan Avenue, in addition to the No Build Alternative.

Your agency has previously agreed to be a participating agency for this project. At this time, we would like to reconfirm your involvement as a participating agency and your contact information. If you are not the right contact within your organization, or would like to designate another person for future coordination efforts, please email Sonali Tandon, CTA Project Manager, at STandon@transitchicago.com with the contact's name, title, and email address. FTA and CTA will use this contact information to provide future updates about the project.

Additional information about the project is available at: transitchicago.com/RedEIS.

If you have questions regarding this process, please contact either:

Sonali Tandon, Project Manager Strategic Planning and Policy Chicago Transit Authority 567 West Lake Street Chicago, IL 60661-1465

Phone: (312) 681-4246

Email: standon@transitchicago.com

Reginald Arkell, Community Planner U.S. DOT

Federal Transit Administration, Region V 200 West Adams Street, Suite 320

Chicago, IL 60606 Phone: (312) 886-3704

Email: reginald.arkell@dot.gov

Thank you for your participation on this project.

Sincerely,

Mr. John Pistole Administrator Transportation Security Administration 601 S. 12th St. Arlington, VA 20598

Re: CTA Red Line Extension (RLE) Project Environmental Review Process Update

Dear Mr. John Pistole:

The Federal Transit Administration (FTA) as lead agency, in cooperation with the Chicago Transit Authority (CTA) as a joint lead agency, has been working to prepare an Environmental Impact Statement (EIS) for the proposed Red Line Extension (RLE) project. The proposed project would extend the Red Line from the existing 95th Street Terminal to the vicinity of 130th Street, subject to the availability of funding.

CTA will be hosting an open house on May 13, 2014 from 5:30 p.m. to 7:30 p.m. at Palmer Park, 201 E. 111th Street, Chicago, IL 60628 to update the community on results of the environmental analysis to date and project progress. Your agency is cordially invited to attend this open house meeting. CTA continues to receive feedback on the project and potential impacts, which will be addressed in the Draft EIS. The meeting format will be an open exchange of information between the attendees and the CTA staff. There will be no formal presentation or testimony.

CTA previously held agency and public scoping meetings in September 2009, and hosted a public open house in August 2011. Since this time, CTA has been preparing the Draft EIS based on analysis of the impacts identified for each of the project alternatives. The Draft EIS is expected to be published for public review in spring 2015. The Draft EIS will document potential benefits and impacts of the Locally Preferred Alternative. This first alternative includes three possibilities: an option running along the existing freight rail tracks of the Union Pacific Railroad (UPRR) right-of-way (ROW Option), in addition to an East Option and a West Option adjacent to the UPRR tracks. The Draft EIS will also describe other build alternatives that are under consideration, including a rail alternative along Halsted Street, and a bus rapid transit (BRT) alternative along Michigan Avenue, in addition to the No Build Alternative.

Your agency has previously agreed to be a participating agency for this project. At this time, we would like to reconfirm your involvement as a participating agency and your contact information. If you are not the right contact within your organization, or would like to designate another person for future coordination efforts, please email Sonali Tandon, CTA Project Manager, at STandon@transitchicago.com with the contact's name, title, and email address. FTA and CTA will use this contact information to provide future updates about the project.

Additional information about the project is available at: transitchicago.com/RedEIS.

If you have questions regarding this process, please contact either:

Sonali Tandon, Project Manager Strategic Planning and Policy Chicago Transit Authority 567 West Lake Street Chicago, IL 60661-1465

Phone: (312) 681-4246

Email: standon@transitchicago.com

Reginald Arkell, Community Planner U.S. DOT

Federal Transit Administration, Region V 200 West Adams Street, Suite 320

Chicago, IL 60606 Phone: (312) 886-3704

Email: reginald.arkell@dot.gov

Thank you for your participation on this project.

Sincerely,

Mr. Fred Goodine Section Chief, Risk Reduction, Mass Transit and Passenger Rail Branch Transportation Security Administration 601 S. 12th St. Arlington, VA 20598

Re: CTA Red Line Extension (RLE) Project Environmental Review Process Update

Dear Mr. Fred Goodine:

The Federal Transit Administration (FTA) as lead agency, in cooperation with the Chicago Transit Authority (CTA) as a joint lead agency, has been working to prepare an Environmental Impact Statement (EIS) for the proposed Red Line Extension (RLE) project. The proposed project would extend the Red Line from the existing 95th Street Terminal to the vicinity of 130th Street, subject to the availability of funding.

CTA will be hosting an open house on May 13, 2014 from 5:30 p.m. to 7:30 p.m. at Palmer Park, 201 E. 111th Street, Chicago, IL 60628 to update the community on results of the environmental analysis to date and project progress. Your agency is cordially invited to attend this open house meeting. CTA continues to receive feedback on the project and potential impacts, which will be addressed in the Draft EIS. The meeting format will be an open exchange of information between the attendees and the CTA staff. There will be no formal presentation or testimony.

CTA previously held agency and public scoping meetings in September 2009, and hosted a public open house in August 2011. Since this time, CTA has been preparing the Draft EIS based on analysis of the impacts identified for each of the project alternatives. The Draft EIS is expected to be published for public review in spring 2015. The Draft EIS will document potential benefits and impacts of the Locally Preferred Alternative. This first alternative includes three possibilities: an option running along the existing freight rail tracks of the Union Pacific Railroad (UPRR) right-of-way (ROW Option), in addition to an East Option and a West Option adjacent to the UPRR tracks. The Draft EIS will also describe other build alternatives that are under consideration, including a rail alternative along Halsted Street, and a bus rapid transit (BRT) alternative along Michigan Avenue, in addition to the No Build Alternative.

Your agency has previously agreed to be a participating agency for this project. At this time, we would like to reconfirm your involvement as a participating agency and your contact information. If you are not the right contact within your organization, or would like to designate another person for future coordination efforts, please email Sonali Tandon, CTA Project Manager, at STandon@transitchicago.com with the contact's name, title, and email address. FTA and CTA will use this contact information to provide future updates about the project.

Additional information about the project is available at: transitchicago.com/RedEIS.

If you have questions regarding this process, please contact either:

Sonali Tandon, Project Manager Strategic Planning and Policy Chicago Transit Authority 567 West Lake Street Chicago, IL 60661-1465

Phone: (312) 681-4246

Email: standon@transitchicago.com

Reginald Arkell, Community Planner U.S. DOT

Federal Transit Administration, Region V 200 West Adams Street, Suite 320

Chicago, IL 60606 Phone: (312) 886-3704

Email: reginald.arkell@dot.gov

Thank you for your participation on this project.

Sincerely,

Ms. Susan Hedman Regional Administrator - Region 5 U.S. Environmental Protection Agency 77 W. Jackson Blvd. Chicago, IL 60604

Re: CTA Red Line Extension (RLE) Project Environmental Review Process Update

Dear Ms. Susan Hedman:

The Federal Transit Administration (FTA) as lead agency, in cooperation with the Chicago Transit Authority (CTA) as a joint lead agency, has been working to prepare an Environmental Impact Statement (EIS) for the proposed Red Line Extension (RLE) project. The proposed project would extend the Red Line from the existing 95th Street Terminal to the vicinity of 130th Street, subject to the availability of funding.

CTA will be hosting an open house on May 13, 2014 from 5:30 p.m. to 7:30 p.m. at Palmer Park, 201 E. 111th Street, Chicago, IL 60628 to update the community on results of the environmental analysis to date and project progress. Your agency is cordially invited to attend this open house meeting. CTA continues to receive feedback on the project and potential impacts, which will be addressed in the Draft EIS. The meeting format will be an open exchange of information between the attendees and the CTA staff. There will be no formal presentation or testimony.

CTA previously held agency and public scoping meetings in September 2009, and hosted a public open house in August 2011. Since this time, CTA has been preparing the Draft EIS based on analysis of the impacts identified for each of the project alternatives. The Draft EIS is expected to be published for public review in spring 2015. The Draft EIS will document potential benefits and impacts of the Locally Preferred Alternative. This first alternative includes three possibilities: an option running along the existing freight rail tracks of the Union Pacific Railroad (UPRR) right-of-way (ROW Option), in addition to an East Option and a West Option adjacent to the UPRR tracks. The Draft EIS will also describe other build alternatives that are under consideration, including a rail alternative along Halsted Street, and a bus rapid transit (BRT) alternative along Michigan Avenue, in addition to the No Build Alternative.

Your agency has previously agreed to be a participating agency for this project. At this time, we would like to reconfirm your involvement as a participating agency and your contact information. If you are not the right contact within your organization, or would like to designate another person for future coordination efforts, please email Sonali Tandon, CTA Project Manager, at STandon@transitchicago.com with the contact's name, title, and email address. FTA and CTA will use this contact information to provide future updates about the project.

Additional information about the project is available at: transitchicago.com/RedEIS.

If you have questions regarding this process, please contact either:

Sonali Tandon, Project Manager Strategic Planning and Policy Chicago Transit Authority 567 West Lake Street Chicago, IL 60661-1465

Phone: (312) 681-4246

Email: standon@transitchicago.com

Reginald Arkell, Community Planner U.S. DOT

Federal Transit Administration, Region V 200 West Adams Street, Suite 320

Chicago, IL 60606 Phone: (312) 886-3704

Email: reginald.arkell@dot.gov

Thank you for your participation on this project.

Sincerely,

Mr. Norm West NEPA Review U.S. Environmental Protection Agency 77 W Jackson Blvd. Chicago, IL 60604

Re: CTA Red Line Extension (RLE) Project Environmental Review Process Update

Dear Mr. Norm West:

The Federal Transit Administration (FTA) as lead agency, in cooperation with the Chicago Transit Authority (CTA) as a joint lead agency, has been working to prepare an Environmental Impact Statement (EIS) for the proposed Red Line Extension (RLE) project. The proposed project would extend the Red Line from the existing 95th Street Terminal to the vicinity of 130th Street, subject to the availability of funding.

CTA will be hosting an open house on May 13, 2014 from 5:30 p.m. to 7:30 p.m. at Palmer Park, 201 E. 111th Street, Chicago, IL 60628 to update the community on results of the environmental analysis to date and project progress. Your agency is cordially invited to attend this open house meeting. CTA continues to receive feedback on the project and potential impacts, which will be addressed in the Draft EIS. The meeting format will be an open exchange of information between the attendees and the CTA staff. There will be no formal presentation or testimony.

CTA previously held agency and public scoping meetings in September 2009, and hosted a public open house in August 2011. Since this time, CTA has been preparing the Draft EIS based on analysis of the impacts identified for each of the project alternatives. The Draft EIS is expected to be published for public review in spring 2015. The Draft EIS will document potential benefits and impacts of the Locally Preferred Alternative. This first alternative includes three possibilities: an option running along the existing freight rail tracks of the Union Pacific Railroad (UPRR) right-of-way (ROW Option), in addition to an East Option and a West Option adjacent to the UPRR tracks. The Draft EIS will also describe other build alternatives that are under consideration, including a rail alternative along Halsted Street, and a bus rapid transit (BRT) alternative along Michigan Avenue, in addition to the No Build Alternative.

Your agency has previously agreed to be a participating agency for this project. At this time, we would like to reconfirm your involvement as a participating agency and your contact information. If you are not the right contact within your organization, or would like to designate another person for future coordination efforts, please email Sonali Tandon, CTA Project Manager, at STandon@transitchicago.com with the contact's name, title, and email address. FTA and CTA will use this contact information to provide future updates about the project.

Additional information about the project is available at: transitchicago.com/RedEIS.

If you have questions regarding this process, please contact either:

Sonali Tandon, Project Manager Strategic Planning and Policy Chicago Transit Authority 567 West Lake Street Chicago, IL 60661-1465

Phone: (312) 681-4246

Email: standon@transitchicago.com

Reginald Arkell, Community Planner U.S. DOT

Federal Transit Administration, Region V 200 West Adams Street, Suite 320

Chicago, IL 60606 Phone: (312) 886-3704

Email: reginald.arkell@dot.gov

Thank you for your participation on this project.

Sincerely,

Mr. John Rogner Field Supervisor - Chicago Field Office U.S. Fish and Wildlife Service 1250 S. Grove Ste. 103 Barrington, IL 60010

Re: CTA Red Line Extension (RLE) Project Environmental Review Process Update

Dear Mr. John Rogner:

The Federal Transit Administration (FTA) as lead agency, in cooperation with the Chicago Transit Authority (CTA) as a joint lead agency, has been working to prepare an Environmental Impact Statement (EIS) for the proposed Red Line Extension (RLE) project. The proposed project would extend the Red Line from the existing 95th Street Terminal to the vicinity of 130th Street, subject to the availability of funding.

CTA will be hosting an open house on May 13, 2014 from 5:30 p.m. to 7:30 p.m. at Palmer Park, 201 E. 111th Street, Chicago, IL 60628 to update the community on results of the environmental analysis to date and project progress. Your agency is cordially invited to attend this open house meeting. CTA continues to receive feedback on the project and potential impacts, which will be addressed in the Draft EIS. The meeting format will be an open exchange of information between the attendees and the CTA staff. There will be no formal presentation or testimony.

CTA previously held agency and public scoping meetings in September 2009, and hosted a public open house in August 2011. Since this time, CTA has been preparing the Draft EIS based on analysis of the impacts identified for each of the project alternatives. The Draft EIS is expected to be published for public review in spring 2015. The Draft EIS will document potential benefits and impacts of the Locally Preferred Alternative. This first alternative includes three possibilities: an option running along the existing freight rail tracks of the Union Pacific Railroad (UPRR) right-of-way (ROW Option), in addition to an East Option and a West Option adjacent to the UPRR tracks. The Draft EIS will also describe other build alternatives that are under consideration, including a rail alternative along Halsted Street, and a bus rapid transit (BRT) alternative along Michigan Avenue, in addition to the No Build Alternative.

Your agency has previously agreed to be a participating agency for this project. At this time, we would like to reconfirm your involvement as a participating agency and your contact information. If you are not the right contact within your organization, or would like to designate another person for future coordination efforts, please email Sonali Tandon, CTA Project Manager, at STandon@transitchicago.com with the contact's name, title, and email address. FTA and CTA will use this contact information to provide future updates about the project.

Additional information about the project is available at: transitchicago.com/RedEIS.

If you have questions regarding this process, please contact either:

Sonali Tandon, Project Manager Strategic Planning and Policy Chicago Transit Authority 567 West Lake Street Chicago, IL 60661-1465

Phone: (312) 681-4246

Email: standon@transitchicago.com

Reginald Arkell, Community Planner U.S. DOT

Federal Transit Administration, Region V 200 West Adams Street, Suite 320

Chicago, IL 60606 Phone: (312) 886-3704

Email: reginald.arkell@dot.gov

Thank you for your participation on this project.

Sincerely,

Mr. John F. Froman Chief Peoria Tribe of Indians of Oklahoma 118 S. Eight Tribes Trail Miami, OK 74354

Re: CTA Red Line Extension (RLE) Project Environmental Review Process Update

Dear Mr. John F. Froman:

The Federal Transit Administration (FTA) as lead agency, in cooperation with the Chicago Transit Authority (CTA) as a joint lead agency, has been working to prepare an Environmental Impact Statement (EIS) for the proposed Red Line Extension (RLE) project. The proposed project would extend the Red Line from the existing 95th Street Terminal to the vicinity of 130th Street, subject to the availability of funding.

CTA will be hosting an open house on May 13, 2014 from 5:30 p.m. to 7:30 p.m. at Palmer Park, 201 E. 111th Street, Chicago, IL 60628 to update the community on results of the environmental analysis to date and project progress. Your agency is cordially invited to attend this open house meeting. CTA continues to receive feedback on the project and potential impacts, which will be addressed in the Draft EIS. The meeting format will be an open exchange of information between the attendees and the CTA staff. There will be no formal presentation or testimony.

CTA previously held agency and public scoping meetings in September 2009, and hosted a public open house in August 2011. Since this time, CTA has been preparing the Draft EIS based on analysis of the impacts identified for each of the project alternatives. The Draft EIS is expected to be published for public review in spring 2015. The Draft EIS will document potential benefits and impacts of the Locally Preferred Alternative. This first alternative includes three possibilities: an option running along the existing freight rail tracks of the Union Pacific Railroad (UPRR) right-of-way (ROW Option), in addition to an East Option and a West Option adjacent to the UPRR tracks. The Draft EIS will also describe other build alternatives that are under consideration, including a rail alternative along Halsted Street, and a bus rapid transit (BRT) alternative along Michigan Avenue, in addition to the No Build Alternative.

Your agency has previously agreed to be a participating agency for this project. At this time, we would like to reconfirm your involvement as a participating agency and your contact information. If you are not the right contact within your organization, or would like to designate another person for future coordination efforts, please email Sonali Tandon, CTA Project Manager, at STandon@transitchicago.com with the contact's name, title, and email address. FTA and CTA will use this contact information to provide future updates about the project.

Additional information about the project is available at: transitchicago.com/RedEIS.

If you have questions regarding this process, please contact either:

Sonali Tandon, Project Manager Strategic Planning and Policy Chicago Transit Authority 567 West Lake Street Chicago, IL 60661-1465

Phone: (312) 681-4246

Email: standon@transitchicago.com

Reginald Arkell, Community Planner U.S. DOT

Federal Transit Administration, Region V 200 West Adams Street, Suite 320

Chicago, IL 60606 Phone: (312) 886-3704

Email: reginald.arkell@dot.gov

Thank you for your participation on this project.

Sincerely,

Mr. Steve Ortiz Chief Prairie Band of Potawatomi Nation 16281 Q Road Mayetta, KS 66509

Re: CTA Red Line Extension (RLE) Project Environmental Review Process Update

Dear Mr. Steve Ortiz:

The Federal Transit Administration (FTA) as lead agency, in cooperation with the Chicago Transit Authority (CTA) as a joint lead agency, has been working to prepare an Environmental Impact Statement (EIS) for the proposed Red Line Extension (RLE) project. The proposed project would extend the Red Line from the existing 95th Street Terminal to the vicinity of 130th Street, subject to the availability of funding.

CTA will be hosting an open house on May 13, 2014 from 5:30 p.m. to 7:30 p.m. at Palmer Park, 201 E. 111th Street, Chicago, IL 60628 to update the community on results of the environmental analysis to date and project progress. Your agency is cordially invited to attend this open house meeting. CTA continues to receive feedback on the project and potential impacts, which will be addressed in the Draft EIS. The meeting format will be an open exchange of information between the attendees and the CTA staff. There will be no formal presentation or testimony.

CTA previously held agency and public scoping meetings in September 2009, and hosted a public open house in August 2011. Since this time, CTA has been preparing the Draft EIS based on analysis of the impacts identified for each of the project alternatives. The Draft EIS is expected to be published for public review in spring 2015. The Draft EIS will document potential benefits and impacts of the Locally Preferred Alternative. This first alternative includes three possibilities: an option running along the existing freight rail tracks of the Union Pacific Railroad (UPRR) right-of-way (ROW Option), in addition to an East Option and a West Option adjacent to the UPRR tracks. The Draft EIS will also describe other build alternatives that are under consideration, including a rail alternative along Halsted Street, and a bus rapid transit (BRT) alternative along Michigan Avenue, in addition to the No Build Alternative.

Your agency has previously agreed to be a participating agency for this project. At this time, we would like to reconfirm your involvement as a participating agency and your contact information. If you are not the right contact within your organization, or would like to designate another person for future coordination efforts, please email Sonali Tandon, CTA Project Manager, at STandon@transitchicago.com with the contact's name, title, and email address. FTA and CTA will use this contact information to provide future updates about the project.

Additional information about the project is available at: transitchicago.com/RedEIS.

If you have questions regarding this process, please contact either:

Sonali Tandon, Project Manager Strategic Planning and Policy Chicago Transit Authority 567 West Lake Street Chicago, IL 60661-1465

Phone: (312) 681-4246

Email: standon@transitchicago.com

Reginald Arkell, Community Planner U.S. DOT

Federal Transit Administration, Region V 200 West Adams Street, Suite 320

Chicago, IL 60606 Phone: (312) 886-3704

Email: reginald.arkell@dot.gov

Thank you for your participation on this project.

Sincerely,

Mr. George Strack Tribal Historic Preservation Officer Miami Tribe of Oklahoma 202 S. Eight Tribes Trail Miami, OK 74354

Re: CTA Red Line Extension (RLE) Project Environmental Review Process Update

Dear Mr. George Strack:

The Federal Transit Administration (FTA) as lead agency, in cooperation with the Chicago Transit Authority (CTA) as a joint lead agency, has been working to prepare an Environmental Impact Statement (EIS) for the proposed Red Line Extension (RLE) project. The proposed project would extend the Red Line from the existing 95th Street Terminal to the vicinity of 130th Street, subject to the availability of funding.

CTA will be hosting an open house on May 13, 2014 from 5:30 p.m. to 7:30 p.m. at Palmer Park, 201 E. 111th Street, Chicago, IL 60628 to update the community on results of the environmental analysis to date and project progress. Your agency is cordially invited to attend this open house meeting. CTA continues to receive feedback on the project and potential impacts, which will be addressed in the Draft EIS. The meeting format will be an open exchange of information between the attendees and the CTA staff. There will be no formal presentation or testimony.

CTA previously held agency and public scoping meetings in September 2009, and hosted a public open house in August 2011. Since this time, CTA has been preparing the Draft EIS based on analysis of the impacts identified for each of the project alternatives. The Draft EIS is expected to be published for public review in spring 2015. The Draft EIS will document potential benefits and impacts of the Locally Preferred Alternative. This first alternative includes three possibilities: an option running along the existing freight rail tracks of the Union Pacific Railroad (UPRR) right-of-way (ROW Option), in addition to an East Option and a West Option adjacent to the UPRR tracks. The Draft EIS will also describe other build alternatives that are under consideration, including a rail alternative along Halsted Street, and a bus rapid transit (BRT) alternative along Michigan Avenue, in addition to the No Build Alternative.

Your agency has previously agreed to be a participating agency for this project. At this time, we would like to reconfirm your involvement as a participating agency and your contact information. If you are not the right contact within your organization, or would like to designate another person for future coordination efforts, please email Sonali Tandon, CTA Project Manager, at STandon@transitchicago.com with the contact's name, title, and email address. FTA and CTA will use this contact information to provide future updates about the project.

Additional information about the project is available at: transitchicago.com/RedEIS.

If you have questions regarding this process, please contact either:

Sonali Tandon, Project Manager Strategic Planning and Policy Chicago Transit Authority 567 West Lake Street Chicago, IL 60661-1465

Phone: (312) 681-4246

Email: standon@transitchicago.com

Reginald Arkell, Community Planner U.S. DOT

Federal Transit Administration, Region V 200 West Adams Street, Suite 320

Chicago, IL 60606 Phone: (312) 886-3704

Email: reginald.arkell@dot.gov

Thank you for your participation on this project.

Sincerely,

Ms. Twen Barton Chairperson Sac and Fox Nation of Missouri 305 N. Main Street Reserve, KS 66434

Re: CTA Red Line Extension (RLE) Project Environmental Review Process Update

Dear Ms. Twen Barton:

The Federal Transit Administration (FTA) as lead agency, in cooperation with the Chicago Transit Authority (CTA) as a joint lead agency, has been working to prepare an Environmental Impact Statement (EIS) for the proposed Red Line Extension (RLE) project. The proposed project would extend the Red Line from the existing 95th Street Terminal to the vicinity of 130th Street, subject to the availability of funding.

CTA will be hosting an open house on May 13, 2014 from 5:30 p.m. to 7:30 p.m. at Palmer Park, 201 E. 111th Street, Chicago, IL 60628 to update the community on results of the environmental analysis to date and project progress. Your agency is cordially invited to attend this open house meeting. CTA continues to receive feedback on the project and potential impacts, which will be addressed in the Draft EIS. The meeting format will be an open exchange of information between the attendees and the CTA staff. There will be no formal presentation or testimony.

CTA previously held agency and public scoping meetings in September 2009, and hosted a public open house in August 2011. Since this time, CTA has been preparing the Draft EIS based on analysis of the impacts identified for each of the project alternatives. The Draft EIS is expected to be published for public review in spring 2015. The Draft EIS will document potential benefits and impacts of the Locally Preferred Alternative. This first alternative includes three possibilities: an option running along the existing freight rail tracks of the Union Pacific Railroad (UPRR) right-of-way (ROW Option), in addition to an East Option and a West Option adjacent to the UPRR tracks. The Draft EIS will also describe other build alternatives that are under consideration, including a rail alternative along Halsted Street, and a bus rapid transit (BRT) alternative along Michigan Avenue, in addition to the No Build Alternative.

Your agency has previously agreed to be a participating agency for this project. At this time, we would like to reconfirm your involvement as a participating agency and your contact information. If you are not the right contact within your organization, or would like to designate another person for future coordination efforts, please email Sonali Tandon, CTA Project Manager, at STandon@transitchicago.com with the contact's name, title, and email address. FTA and CTA will use this contact information to provide future updates about the project.

Additional information about the project is available at: transitchicago.com/RedEIS.

If you have questions regarding this process, please contact either:

Sonali Tandon, Project Manager Strategic Planning and Policy Chicago Transit Authority 567 West Lake Street Chicago, IL 60661-1465

Phone: (312) 681-4246

Email: standon@transitchicago.com

Reginald Arkell, Community Planner U.S. DOT

Federal Transit Administration, Region V 200 West Adams Street, Suite 320

Chicago, IL 60606 Phone: (312) 886-3704

Email: reginald.arkell@dot.gov

Thank you for your participation on this project.

Sincerely,

Mr. Homer Bear, Jr. Chairman Sac and Fox Nation of Mississippi in Iowa 394 Meskwaki Road Tama, IA 52339

Re: CTA Red Line Extension (RLE) Project Environmental Review Process Update

Dear Mr. Homer Bear, Jr.:

The Federal Transit Administration (FTA) as lead agency, in cooperation with the Chicago Transit Authority (CTA) as a joint lead agency, has been working to prepare an Environmental Impact Statement (EIS) for the proposed Red Line Extension (RLE) project. The proposed project would extend the Red Line from the existing 95th Street Terminal to the vicinity of 130th Street, subject to the availability of funding.

CTA will be hosting an open house on May 13, 2014 from 5:30 p.m. to 7:30 p.m. at Palmer Park, 201 E. 111th Street, Chicago, IL 60628 to update the community on results of the environmental analysis to date and project progress. Your agency is cordially invited to attend this open house meeting. CTA continues to receive feedback on the project and potential impacts, which will be addressed in the Draft EIS. The meeting format will be an open exchange of information between the attendees and the CTA staff. There will be no formal presentation or testimony.

CTA previously held agency and public scoping meetings in September 2009, and hosted a public open house in August 2011. Since this time, CTA has been preparing the Draft EIS based on analysis of the impacts identified for each of the project alternatives. The Draft EIS is expected to be published for public review in spring 2015. The Draft EIS will document potential benefits and impacts of the Locally Preferred Alternative. This first alternative includes three possibilities: an option running along the existing freight rail tracks of the Union Pacific Railroad (UPRR) right-of-way (ROW Option), in addition to an East Option and a West Option adjacent to the UPRR tracks. The Draft EIS will also describe other build alternatives that are under consideration, including a rail alternative along Halsted Street, and a bus rapid transit (BRT) alternative along Michigan Avenue, in addition to the No Build Alternative.

Your agency has previously agreed to be a participating agency for this project. At this time, we would like to reconfirm your involvement as a participating agency and your contact information. If you are not the right contact within your organization, or would like to designate another person for future coordination efforts, please email Sonali Tandon, CTA Project Manager, at STandon@transitchicago.com with the contact's name, title, and email address. FTA and CTA will use this contact information to provide future updates about the project.

Additional information about the project is available at: transitchicago.com/RedEIS.

If you have questions regarding this process, please contact either:

Sonali Tandon, Project Manager Strategic Planning and Policy Chicago Transit Authority 567 West Lake Street Chicago, IL 60661-1465

Phone: (312) 681-4246

Email: standon@transitchicago.com

Reginald Arkell, Community Planner U.S. DOT

Federal Transit Administration, Region V 200 West Adams Street, Suite 320

Chicago, IL 60606 Phone: (312) 886-3704

Email: reginald.arkell@dot.gov

Thank you for your participation on this project.

Sincerely,

Michael Zimmerman Tribal Historic Preservation Officer Pokagon Band of Potawatomi Indians 58620 Sink Road Dowagiac, MI 49047

Re: CTA Red Line Extension (RLE) Project Environmental Review Process Update

Dear Michael Zimmerman:

The Federal Transit Administration (FTA) as lead agency, in cooperation with the Chicago Transit Authority (CTA) as a joint lead agency, has been working to prepare an Environmental Impact Statement (EIS) for the proposed Red Line Extension (RLE) project. The proposed project would extend the Red Line from the existing 95th Street Terminal to the vicinity of 130th Street, subject to the availability of funding.

CTA will be hosting an open house on May 13, 2014 from 5:30 p.m. to 7:30 p.m. at Palmer Park, 201 E. 111th Street, Chicago, IL 60628 to update the community on results of the environmental analysis to date and project progress. Your agency is cordially invited to attend this open house meeting. CTA continues to receive feedback on the project and potential impacts, which will be addressed in the Draft EIS. The meeting format will be an open exchange of information between the attendees and the CTA staff. There will be no formal presentation or testimony.

CTA previously held agency and public scoping meetings in September 2009, and hosted a public open house in August 2011. Since this time, CTA has been preparing the Draft EIS based on analysis of the impacts identified for each of the project alternatives. The Draft EIS is expected to be published for public review in spring 2015. The Draft EIS will document potential benefits and impacts of the Locally Preferred Alternative. This first alternative includes three possibilities: an option running along the existing freight rail tracks of the Union Pacific Railroad (UPRR) right-of-way (ROW Option), in addition to an East Option and a West Option adjacent to the UPRR tracks. The Draft EIS will also describe other build alternatives that are under consideration, including a rail alternative along Halsted Street, and a bus rapid transit (BRT) alternative along Michigan Avenue, in addition to the No Build Alternative.

Your agency has previously agreed to be a participating agency for this project. At this time, we would like to reconfirm your involvement as a participating agency and your contact information. If you are not the right contact within your organization, or would like to designate another person for future coordination efforts, please email Sonali Tandon, CTA Project Manager, at STandon@transitchicago.com with the contact's name, title, and email address. FTA and CTA will use this contact information to provide future updates about the project.

Additional information about the project is available at: transitchicago.com/RedEIS.

If you have questions regarding this process, please contact either:

Sonali Tandon, Project Manager Strategic Planning and Policy Chicago Transit Authority 567 West Lake Street Chicago, IL 60661-1465

Phone: (312) 681-4246

Email: standon@transitchicago.com

Reginald Arkell, Community Planner U.S. DOT

Federal Transit Administration, Region V 200 West Adams Street, Suite 320

Chicago, IL 60606 Phone: (312) 886-3704

Email: reginald.arkell@dot.gov

Thank you for your participation on this project.

Sincerely,

Mr. Earl Meshiguad Potawatomi Nation-Hannahville Indian Community N14911 Hannahville Blvd. Wilson, MI 49896

Re: CTA Red Line Extension (RLE) Project Environmental Review Process Update

Dear Mr. Earl Meshiguad:

The Federal Transit Administration (FTA) as lead agency, in cooperation with the Chicago Transit Authority (CTA) as a joint lead agency, has been working to prepare an Environmental Impact Statement (EIS) for the proposed Red Line Extension (RLE) project. The proposed project would extend the Red Line from the existing 95th Street Terminal to the vicinity of 130th Street, subject to the availability of funding.

CTA will be hosting an open house on May 13, 2014 from 5:30 p.m. to 7:30 p.m. at Palmer Park, 201 E. 111th Street, Chicago, IL 60628 to update the community on results of the environmental analysis to date and project progress. Your agency is cordially invited to attend this open house meeting. CTA continues to receive feedback on the project and potential impacts, which will be addressed in the Draft EIS. The meeting format will be an open exchange of information between the attendees and the CTA staff. There will be no formal presentation or testimony.

CTA previously held agency and public scoping meetings in September 2009, and hosted a public open house in August 2011. Since this time, CTA has been preparing the Draft EIS based on analysis of the impacts identified for each of the project alternatives. The Draft EIS is expected to be published for public review in spring 2015. The Draft EIS will document potential benefits and impacts of the Locally Preferred Alternative. This first alternative includes three possibilities: an option running along the existing freight rail tracks of the Union Pacific Railroad (UPRR) right-of-way (ROW Option), in addition to an East Option and a West Option adjacent to the UPRR tracks. The Draft EIS will also describe other build alternatives that are under consideration, including a rail alternative along Halsted Street, and a bus rapid transit (BRT) alternative along Michigan Avenue, in addition to the No Build Alternative.

In developing the Draft EIS over the last year, CTA has reached out to a number of participating agencies regarding input on the impact assessment methodologies and the draft technical analyses in each agency's area of expertise. As the project moves forward and the Draft EIS is

further developed, as a participating agency, you may be asked to review and comment on sections of the document. This will be your opportunity to communicate any concerns of your agency on the adequacy of the document, the alternatives considered, the anticipated impacts and proposed mitigation.

Your agency has previously agreed to be a participating agency for this project. At this time, we would like to reconfirm your involvement as a participating agency and your contact information. If you are not the right contact within your organization, or would like to designate another person for future coordination efforts, please email Sonali Tandon, CTA Project Manager, at STandon@transitchicago.com with the contact's name, title, and email address. FTA and CTA will use this contact information to provide future updates about the project.

Additional information about the project is available at: transitchicago.com/RedEIS.

If you have questions regarding this process, please contact either:

Sonali Tandon, Project Manager Strategic Planning and Policy Chicago Transit Authority 567 West Lake Street Chicago, IL 60661-1465

Phone: (312) 681-4246

Email: standon@transitchicago.com

Reginald Arkell, Community Planner

U.S. DOT

Federal Transit Administration, Region V

200 West Adams Street, Suite 320

Chicago, IL 60606

Phone: (312) 886-3704

Email: reginald.arkell@dot.gov

Thank you for your participation on this project.

Sincerely,

Mr. Phillip Shopodock Chariperson Forest Country Potawatomi P.O. Box 340 Crandon, WI 54520

Re: CTA Red Line Extension (RLE) Project Environmental Review Process Update

Dear Mr. Phillip Shopodock:

The Federal Transit Administration (FTA) as lead agency, in cooperation with the Chicago Transit Authority (CTA) as a joint lead agency, has been working to prepare an Environmental Impact Statement (EIS) for the proposed Red Line Extension (RLE) project. The proposed project would extend the Red Line from the existing 95th Street Terminal to the vicinity of 130th Street, subject to the availability of funding.

CTA will be hosting an open house on May 13, 2014 from 5:30 p.m. to 7:30 p.m. at Palmer Park, 201 E. 111th Street, Chicago, IL 60628 to update the community on results of the environmental analysis to date and project progress. Your agency is cordially invited to attend this open house meeting. CTA continues to receive feedback on the project and potential impacts, which will be addressed in the Draft EIS. The meeting format will be an open exchange of information between the attendees and the CTA staff. There will be no formal presentation or testimony.

CTA previously held agency and public scoping meetings in September 2009, and hosted a public open house in August 2011. Since this time, CTA has been preparing the Draft EIS based on analysis of the impacts identified for each of the project alternatives. The Draft EIS is expected to be published for public review in spring 2015. The Draft EIS will document potential benefits and impacts of the Locally Preferred Alternative. This first alternative includes three possibilities: an option running along the existing freight rail tracks of the Union Pacific Railroad (UPRR) right-of-way (ROW Option), in addition to an East Option and a West Option adjacent to the UPRR tracks. The Draft EIS will also describe other build alternatives that are under consideration, including a rail alternative along Halsted Street, and a bus rapid transit (BRT) alternative along Michigan Avenue, in addition to the No Build Alternative.

Your agency has previously agreed to be a participating agency for this project. At this time, we would like to reconfirm your involvement as a participating agency and your contact information. If you are not the right contact within your organization, or would like to designate another person for future coordination efforts, please email Sonali Tandon, CTA Project Manager, at STandon@transitchicago.com with the contact's name, title, and email address. FTA and CTA will use this contact information to provide future updates about the project.

Additional information about the project is available at: transitchicago.com/RedEIS.

If you have questions regarding this process, please contact either:

Sonali Tandon, Project Manager Strategic Planning and Policy Chicago Transit Authority 567 West Lake Street Chicago, IL 60661-1465

Phone: (312) 681-4246

Email: standon@transitchicago.com

Reginald Arkell, Community Planner U.S. DOT

Federal Transit Administration, Region V 200 West Adams Street, Suite 320

Chicago, IL 60606 Phone: (312) 886-3704

Email: reginald.arkell@dot.gov

Thank you for your participation on this project.

Sincerely,

Mr. Bill Quackenbush Tribal Historic Preservation Officer Ho-Chunk Nation P.O. Box 667P Black River, WI 54815

Re: CTA Red Line Extension (RLE) Project Environmental Review Process Update

Dear Mr. Bill Quackenbush:

The Federal Transit Administration (FTA) as lead agency, in cooperation with the Chicago Transit Authority (CTA) as a joint lead agency, has been working to prepare an Environmental Impact Statement (EIS) for the proposed Red Line Extension (RLE) project. The proposed project would extend the Red Line from the existing 95th Street Terminal to the vicinity of 130th Street, subject to the availability of funding.

CTA will be hosting an open house on May 13, 2014 from 5:30 p.m. to 7:30 p.m. at Palmer Park, 201 E. 111th Street, Chicago, IL 60628 to update the community on results of the environmental analysis to date and project progress. Your agency is cordially invited to attend this open house meeting. CTA continues to receive feedback on the project and potential impacts, which will be addressed in the Draft EIS. The meeting format will be an open exchange of information between the attendees and the CTA staff. There will be no formal presentation or testimony.

CTA previously held agency and public scoping meetings in September 2009, and hosted a public open house in August 2011. Since this time, CTA has been preparing the Draft EIS based on analysis of the impacts identified for each of the project alternatives. The Draft EIS is expected to be published for public review in spring 2015. The Draft EIS will document potential benefits and impacts of the Locally Preferred Alternative. This first alternative includes three possibilities: an option running along the existing freight rail tracks of the Union Pacific Railroad (UPRR) right-of-way (ROW Option), in addition to an East Option and a West Option adjacent to the UPRR tracks. The Draft EIS will also describe other build alternatives that are under consideration, including a rail alternative along Halsted Street, and a bus rapid transit (BRT) alternative along Michigan Avenue, in addition to the No Build Alternative.

Your agency has previously agreed to be a participating agency for this project. At this time, we would like to reconfirm your involvement as a participating agency and your contact information. If you are not the right contact within your organization, or would like to designate another person for future coordination efforts, please email Sonali Tandon, CTA Project Manager, at STandon@transitchicago.com with the contact's name, title, and email address. FTA and CTA will use this contact information to provide future updates about the project.

Additional information about the project is available at: transitchicago.com/RedEIS.

If you have questions regarding this process, please contact either:

Sonali Tandon, Project Manager Strategic Planning and Policy Chicago Transit Authority 567 West Lake Street Chicago, IL 60661-1465

Phone: (312) 681-4246

Email: standon@transitchicago.com

Reginald Arkell, Community Planner U.S. DOT

Federal Transit Administration, Region V 200 West Adams Street, Suite 320

Chicago, IL 60606 Phone: (312) 886-3704

Email: reginald.arkell@dot.gov

Thank you for your participation on this project.

Sincerely,

April 17, 2014

Ms. Sandra Massey Tribal Historic Preservation Officer Sac and Fox Nation of Oklahoma Rt. 2 Box 246 Stroud, OK 74079

Re: CTA Red Line Extension (RLE) Project Environmental Review Process Update

Dear Ms. Sandra Massey:

The Federal Transit Administration (FTA) as lead agency, in cooperation with the Chicago Transit Authority (CTA) as a joint lead agency, has been working to prepare an Environmental Impact Statement (EIS) for the proposed Red Line Extension (RLE) project. The proposed project would extend the Red Line from the existing 95th Street Terminal to the vicinity of 130th Street, subject to the availability of funding.

CTA will be hosting an open house on May 13, 2014 from 5:30 p.m. to 7:30 p.m. at Palmer Park, 201 E. 111th Street, Chicago, IL 60628 to update the community on results of the environmental analysis to date and project progress. Your agency is cordially invited to attend this open house meeting. CTA continues to receive feedback on the project and potential impacts, which will be addressed in the Draft EIS. The meeting format will be an open exchange of information between the attendees and the CTA staff. There will be no formal presentation or testimony.

CTA previously held agency and public scoping meetings in September 2009, and hosted a public open house in August 2011. Since this time, CTA has been preparing the Draft EIS based on analysis of the impacts identified for each of the project alternatives. The Draft EIS is expected to be published for public review in spring 2015. The Draft EIS will document potential benefits and impacts of the Locally Preferred Alternative. This first alternative includes three possibilities: an option running along the existing freight rail tracks of the Union Pacific Railroad (UPRR) right-of-way (ROW Option), in addition to an East Option and a West Option adjacent to the UPRR tracks. The Draft EIS will also describe other build alternatives that are under consideration, including a rail alternative along Halsted Street, and a bus rapid transit (BRT) alternative along Michigan Avenue, in addition to the No Build Alternative.

In developing the Draft EIS over the last year, CTA has reached out to a number of participating agencies regarding input on the impact assessment methodologies and the draft technical

analyses in each agency's area of expertise. As the project moves forward and the Draft EIS is further developed, as a participating agency, you may be asked to review and comment on sections of the document. This will be your opportunity to communicate any concerns of your agency on the adequacy of the document, the alternatives considered, the anticipated impacts and proposed mitigation.

Your agency has previously agreed to be a participating agency for this project. At this time, we would like to reconfirm your involvement as a participating agency and your contact information. If you are not the right contact within your organization, or would like to designate another person for future coordination efforts, please email Sonali Tandon, CTA Project Manager, at STandon@transitchicago.com with the contact's name, title, and email address. FTA and CTA will use this contact information to provide future updates about the project.

Additional information about the project is available at: transitchicago.com/RedEIS.

If you have questions regarding this process, please contact either:

Sonali Tandon, Project Manager Strategic Planning and Policy Chicago Transit Authority 567 West Lake Street Chicago, IL 60661-1465

Phone: (312) 681-4246

Email: standon@transitchicago.com

Reginald Arkell, Community Planner U.S. DOT

Federal Transit Administration, Region V 200 West Adams Street, Suite 320

Chicago, IL 60606 Phone: (312) 886-3704

Email: reginald.arkell@dot.gov

Thank you for your participation on this project.

Sincerely,

Marisol R. Simón Regional Administrator April 17, 2014

Mr. John Barrett Chairperson Citizen Potawatomi Nation 1601 S. Gordon Cooper Shawnee, OK 74801

Re: CTA Red Line Extension (RLE) Project Environmental Review Process Update

Dear Mr. John Barrett:

The Federal Transit Administration (FTA) as lead agency, in cooperation with the Chicago Transit Authority (CTA) as a joint lead agency, has been working to prepare an Environmental Impact Statement (EIS) for the proposed Red Line Extension (RLE) project. The proposed project would extend the Red Line from the existing 95th Street Terminal to the vicinity of 130th Street, subject to the availability of funding.

CTA will be hosting an open house on May 13, 2014 from 5:30 p.m. to 7:30 p.m. at Palmer Park, 201 E. 111th Street, Chicago, IL 60628 to update the community on results of the environmental analysis to date and project progress. Your agency is cordially invited to attend this open house meeting. CTA continues to receive feedback on the project and potential impacts, which will be addressed in the Draft EIS. The meeting format will be an open exchange of information between the attendees and the CTA staff. There will be no formal presentation or testimony.

CTA previously held agency and public scoping meetings in September 2009, and hosted a public open house in August 2011. Since this time, CTA has been preparing the Draft EIS based on analysis of the impacts identified for each of the project alternatives. The Draft EIS is expected to be published for public review in spring 2015. The Draft EIS will document potential benefits and impacts of the Locally Preferred Alternative. This first alternative includes three possibilities: an option running along the existing freight rail tracks of the Union Pacific Railroad (UPRR) right-of-way (ROW Option), in addition to an East Option and a West Option adjacent to the UPRR tracks. The Draft EIS will also describe other build alternatives that are under consideration, including a rail alternative along Halsted Street, and a bus rapid transit (BRT) alternative along Michigan Avenue, in addition to the No Build Alternative.

In developing the Draft EIS over the last year, CTA has reached out to a number of participating agencies regarding input on the impact assessment methodologies and the draft technical

analyses in each agency's area of expertise. As the project moves forward and the Draft EIS is further developed, as a participating agency, you may be asked to review and comment on sections of the document. This will be your opportunity to communicate any concerns of your agency on the adequacy of the document, the alternatives considered, the anticipated impacts and proposed mitigation.

Your agency has previously agreed to be a participating agency for this project. At this time, we would like to reconfirm your involvement as a participating agency and your contact information. If you are not the right contact within your organization, or would like to designate another person for future coordination efforts, please email Sonali Tandon, CTA Project Manager, at STandon@transitchicago.com with the contact's name, title, and email address. FTA and CTA will use this contact information to provide future updates about the project.

Additional information about the project is available at: transitchicago.com/RedEIS.

If you have questions regarding this process, please contact either:

Sonali Tandon, Project Manager Strategic Planning and Policy Chicago Transit Authority 567 West Lake Street Chicago, IL 60661-1465

Phone: (312) 681-4246

Email: standon@transitchicago.com

Reginald Arkell, Community Planner U.S. DOT

Federal Transit Administration, Region V 200 West Adams Street, Suite 320

Chicago, IL 60606 Phone: (312) 886-3704

Email: reginald.arkell@dot.gov

Thank you for your participation on this project.

Sincerely,

Marisol R. Simón Regional Administrator



April 17, 2014

Mr. John Gerut Senior Vice President Chicago Housing Authority 60 E. Van Buren Chicago, IL 60605

Re: CTA Red Line Extension (RLE) Project Environmental Review Process Update

Dear Mr. Gerut:

The Federal Transit Administration (FTA) as lead agency, in cooperation with the Chicago Transit Authority (CTA) as a joint lead agency, has been working to prepare an Environmental Impact Statement (EIS) for the proposed Red Line Extension (RLE) project. The proposed project would extend the Red Line from the existing 95th Street Terminal to the vicinity of 130th Street, subject to the availability of funding.

CTA will be hosting an open house on May 13, 2014 from 5:30 p.m. to 7:30 p.m. at Palmer Park, 201 E. 111th Street, Chicago, IL 60628 to update the community on results of the environmental analysis to date and project progress. Your agency is cordially invited to attend this open house meeting. CTA continues to receive feedback on the project and potential impacts, which will be addressed in the Draft EIS. The meeting format will be an open exchange of information between the attendees and the CTA staff. There will be no formal presentation or testimony.

CTA previously held agency and public scoping meetings in September 2009, and hosted a public open house in August 2011. Since this time, CTA has been preparing the Draft EIS based on analysis of the impacts identified for each of the project alternatives. The Draft EIS is expected to be published for public review in spring 2015. The Draft EIS will document potential benefits and impacts of the Locally Preferred Alternative. This first alternative includes three possibilities: an option running along the existing freight rail tracks of the Union Pacific Railroad (UPRR) right-of-way (ROW Option), in addition to an East Option and a West Option adjacent to the UPRR tracks. The Draft EIS will also describe other build alternatives that are under consideration, including a rail alternative along Halsted Street, and a bus rapid transit (BRT) alternative along Michigan Avenue, in addition to the No Build Alternative.

In developing the Draft EIS over the last year, CTA has reached out to a number of participating agencies regarding input on the impact assessment methodologies and the draft technical analyses in each agency's area of expertise. As the project moves forward and the Draft EIS is further developed, as a participating agency, you may be asked to review and comment on sections of the document. This will be your opportunity to communicate any concerns of your

agency on the adequacy of the document, the alternatives considered, the anticipated impacts and proposed mitigation.

Your agency has previously agreed to be a participating agency for this project. At this time, we would like to reconfirm your involvement as a participating agency and your contact information. If you are not the right contact within your organization or would like to designate another person for future coordination efforts, please email me at standon@transitchicago.com with the contact's name, title, and email address. FTA and CTA will use this contact information to provide future updates about the project.

Additional information about the project is available at: transitchicago.com/RedEIS.

If you have any questions, please do not hesitate to contact me. Thank you for your participation on this project.

Sincerely,

Sonali Tandon

Smals

Project Manager

Strategic Planning and Policy

312.681.4246

standon@transitchicago.com



April 17, 2014

Mr. Jose Anthony Alvarez Development Manager, Office of Development Management Chicago Housing Authority 60 E. Van Buren Chicago, IL 60605

Re: CTA Red Line Extension (RLE) Project Environmental Review Process Update

Dear Mr. Alvarez:

The Federal Transit Administration (FTA) as lead agency, in cooperation with the Chicago Transit Authority (CTA) as a joint lead agency, has been working to prepare an Environmental Impact Statement (EIS) for the proposed Red Line Extension (RLE) project. The proposed project would extend the Red Line from the existing 95th Street Terminal to the vicinity of 130th Street, subject to the availability of funding.

CTA will be hosting an open house on May 13, 2014 from 5:30 p.m. to 7:30 p.m. at Palmer Park, 201 E. 111th Street, Chicago, IL 60628 to update the community on results of the environmental analysis to date and project progress. Your agency is cordially invited to attend this open house meeting. CTA continues to receive feedback on the project and potential impacts, which will be addressed in the Draft EIS. The meeting format will be an open exchange of information between the attendees and the CTA staff. There will be no formal presentation or testimony.

CTA previously held agency and public scoping meetings in September 2009, and hosted a public open house in August 2011. Since this time, CTA has been preparing the Draft EIS based on analysis of the impacts identified for each of the project alternatives. The Draft EIS is expected to be published for public review in spring 2015. The Draft EIS will document potential benefits and impacts of the Locally Preferred Alternative. This first alternative includes three possibilities: an option running along the existing freight rail tracks of the Union Pacific Railroad (UPRR) right-of-way (ROW Option), in addition to an East Option and a West Option adjacent to the UPRR tracks. The Draft EIS will also describe other build alternatives that are under consideration, including a rail alternative along Halsted Street, and a bus rapid transit (BRT) alternative along Michigan Avenue, in addition to the No Build Alternative.

In developing the Draft EIS over the last year, CTA has reached out to a number of participating agencies regarding input on the impact assessment methodologies and the draft technical analyses in each agency's area of expertise. As the project moves forward and the Draft EIS is further developed, as a participating agency, you may be asked to review and comment on

sections of the document. This will be your opportunity to communicate any concerns of your agency on the adequacy of the document, the alternatives considered, the anticipated impacts and proposed mitigation.

Your agency has previously agreed to be a participating agency for this project. At this time, we would like to reconfirm your involvement as a participating agency and your contact information. If you are not the right contact within your organization or would like to designate another person for future coordination efforts, please email me at standon@transitchicago.com with the contact's name, title, and email address. FTA and CTA will use this contact information to provide future updates about the project.

Additional information about the project is available at: transitchicago.com/RedEIS.

If you have any questions, please do not hesitate to contact me. Thank you for your participation on this project.

Sincerely,

Sonali Tandon

Project Manager

Strategic Planning and Policy

312.681.4246

standon@transitchicago.com



April 17, 2014

Mr. Rob Rejman Chicago Park District 541 N. Fairbanks Chicago, IL 60611

Re: CTA Red Line Extension (RLE) Project Environmental Review Process Update

Dear Mr. Rejman:

The Federal Transit Administration (FTA) as lead agency, in cooperation with the Chicago Transit Authority (CTA) as a joint lead agency, has been working to prepare an Environmental Impact Statement (EIS) for the proposed Red Line Extension (RLE) project. The proposed project would extend the Red Line from the existing 95th Street Terminal to the vicinity of 130th Street, subject to the availability of funding.

CTA will be hosting an open house on May 13, 2014 from 5:30 p.m. to 7:30 p.m. at Palmer Park, 201 E. 111th Street, Chicago, IL 60628 to update the community on results of the environmental analysis to date and project progress. Your agency is cordially invited to attend this open house meeting. CTA continues to receive feedback on the project and potential impacts, which will be addressed in the Draft EIS. The meeting format will be an open exchange of information between the attendees and the CTA staff. There will be no formal presentation or testimony.

CTA previously held agency and public scoping meetings in September 2009, and hosted a public open house in August 2011. Since this time, CTA has been preparing the Draft EIS based on analysis of the impacts identified for each of the project alternatives. The Draft EIS is expected to be published for public review in spring 2015. The Draft EIS will document potential benefits and impacts of the Locally Preferred Alternative. This first alternative includes three possibilities: an option running along the existing freight rail tracks of the Union Pacific Railroad (UPRR) right-of-way (ROW Option), in addition to an East Option and a West Option adjacent to the UPRR tracks. The Draft EIS will also describe other build alternatives that are under consideration, including a rail alternative along Halsted Street, and a bus rapid transit (BRT) alternative along Michigan Avenue, in addition to the No Build Alternative.

In developing the Draft EIS over the last year, CTA has reached out to a number of participating agencies regarding input on the impact assessment methodologies and the draft technical analyses in each agency's area of expertise. As the project moves forward and the Draft EIS is further developed, as a participating agency, you may be asked to review and comment on sections of the document. This will be your opportunity to communicate any concerns of your

agency on the adequacy of the document, the alternatives considered, the anticipated impacts and proposed mitigation.

Your agency has previously agreed to be a participating agency for this project. At this time, we would like to reconfirm your involvement as a participating agency and your contact information. If you are not the right contact within your organization or would like to designate another person for future coordination efforts, please email me at standon@transitchicago.com with the contact's name, title, and email address. FTA and CTA will use this contact information to provide future updates about the project.

Additional information about the project is available at: transitchicago.com/RedEIS.

If you have any questions, please do not hesitate to contact me. Thank you for your participation on this project.

Sincerely,

Sonali Tandon

Smals

Project Manager

Strategic Planning and Policy

312.681.4246

standon@transitchicago.com



April 17, 2014

Ms. Doreen O'Donnell Research and Planning Manager Chicago Park District 541 N. Fairbanks Chicago, IL 60611

Re: CTA Red Line Extension (RLE) Project Environmental Review Process Update

Dear Ms. O'Donnell:

The Federal Transit Administration (FTA) as lead agency, in cooperation with the Chicago Transit Authority (CTA) as a joint lead agency, has been working to prepare an Environmental Impact Statement (EIS) for the proposed Red Line Extension (RLE) project. The proposed project would extend the Red Line from the existing 95th Street Terminal to the vicinity of 130th Street, subject to the availability of funding.

CTA will be hosting an open house on May 13, 2014 from 5:30 p.m. to 7:30 p.m. at Palmer Park, 201 E. 111th Street, Chicago, IL 60628 to update the community on results of the environmental analysis to date and project progress. Your agency is cordially invited to attend this open house meeting. CTA continues to receive feedback on the project and potential impacts, which will be addressed in the Draft EIS. The meeting format will be an open exchange of information between the attendees and the CTA staff. There will be no formal presentation or testimony.

CTA previously held agency and public scoping meetings in September 2009, and hosted a public open house in August 2011. Since this time, CTA has been preparing the Draft EIS based on analysis of the impacts identified for each of the project alternatives. The Draft EIS is expected to be published for public review in spring 2015. The Draft EIS will document potential benefits and impacts of the Locally Preferred Alternative. This first alternative includes three possibilities: an option running along the existing freight rail tracks of the Union Pacific Railroad (UPRR) right-of-way (ROW Option), in addition to an East Option and a West Option adjacent to the UPRR tracks. The Draft EIS will also describe other build alternatives that are under consideration, including a rail alternative along Halsted Street, and a bus rapid transit (BRT) alternative along Michigan Avenue, in addition to the No Build Alternative.

In developing the Draft EIS over the last year, CTA has reached out to a number of participating agencies regarding input on the impact assessment methodologies and the draft technical analyses in each agency's area of expertise. As the project moves forward and the Draft EIS is further developed, as a participating agency, you may be asked to review and comment on

sections of the document. This will be your opportunity to communicate any concerns of your agency on the adequacy of the document, the alternatives considered, the anticipated impacts and proposed mitigation.

Your agency has previously agreed to be a participating agency for this project. At this time, we would like to reconfirm your involvement as a participating agency and your contact information. If you are not the right contact within your organization or would like to designate another person for future coordination efforts, please email me at standon@transitchicago.com with the contact's name, title, and email address. FTA and CTA will use this contact information to provide future updates about the project.

Additional information about the project is available at: transitchicago.com/RedEIS.

If you have any questions, please do not hesitate to contact me. Thank you for your participation on this project.

Sincerely,

Sonali Tandon

Project Manager

Strategic Planning and Policy

312.681.4246

standon@transitchicago.com



April 17, 2014

Ms. Gia Biagi Chicago Park District 541 N. Fairbanks Chicago, IL 60611

Re: CTA Red Line Extension (RLE) Project Environmental Review Process Update

Dear Ms. Biagi:

The Federal Transit Administration (FTA) as lead agency, in cooperation with the Chicago Transit Authority (CTA) as a joint lead agency, has been working to prepare an Environmental Impact Statement (EIS) for the proposed Red Line Extension (RLE) project. The proposed project would extend the Red Line from the existing 95th Street Terminal to the vicinity of 130th Street, subject to the availability of funding.

CTA will be hosting an open house on May 13, 2014 from 5:30 p.m. to 7:30 p.m. at Palmer Park, 201 E. 111th Street, Chicago, IL 60628 to update the community on results of the environmental analysis to date and project progress. Your agency is cordially invited to attend this open house meeting. CTA continues to receive feedback on the project and potential impacts, which will be addressed in the Draft EIS. The meeting format will be an open exchange of information between the attendees and the CTA staff. There will be no formal presentation or testimony.

CTA previously held agency and public scoping meetings in September 2009, and hosted a public open house in August 2011. Since this time, CTA has been preparing the Draft EIS based on analysis of the impacts identified for each of the project alternatives. The Draft EIS is expected to be published for public review in spring 2015. The Draft EIS will document potential benefits and impacts of the Locally Preferred Alternative. This first alternative includes three possibilities: an option running along the existing freight rail tracks of the Union Pacific Railroad (UPRR) right-of-way (ROW Option), in addition to an East Option and a West Option adjacent to the UPRR tracks. The Draft EIS will also describe other build alternatives that are under consideration, including a rail alternative along Halsted Street, and a bus rapid transit (BRT) alternative along Michigan Avenue, in addition to the No Build Alternative.

In developing the Draft EIS over the last year, CTA has reached out to a number of participating agencies regarding input on the impact assessment methodologies and the draft technical analyses in each agency's area of expertise. As the project moves forward and the Draft EIS is further developed, as a participating agency, you may be asked to review and comment on sections of the document. This will be your opportunity to communicate any concerns of your

agency on the adequacy of the document, the alternatives considered, the anticipated impacts and proposed mitigation.

Your agency has previously agreed to be a participating agency for this project. At this time, we would like to reconfirm your involvement as a participating agency and your contact information. If you are not the right contact within your organization or would like to designate another person for future coordination efforts, please email me at standon@transitchicago.com with the contact's name, title, and email address. FTA and CTA will use this contact information to provide future updates about the project.

Additional information about the project is available at: transitchicago.com/RedEIS.

If you have any questions, please do not hesitate to contact me. Thank you for your participation on this project.

Sincerely,

Sonali Tandon

Smals

Project Manager

Strategic Planning and Policy

312.681.4246

standon@transitchicago.com



April 17, 2014

Ms. Norma I. Reyes Commissioner City of Chicago Department of Business Affairs and Consumer Protection 50 W. Washington St. Room 208 Chicago, IL 60602

Re: CTA Red Line Extension (RLE) Project Environmental Review Process Update

Dear Ms. Reyes:

The Federal Transit Administration (FTA) as lead agency, in cooperation with the Chicago Transit Authority (CTA) as a joint lead agency, has been working to prepare an Environmental Impact Statement (EIS) for the proposed Red Line Extension (RLE) project. The proposed project would extend the Red Line from the existing 95th Street Terminal to the vicinity of 130th Street, subject to the availability of funding.

CTA will be hosting an open house on May 13, 2014 from 5:30 p.m. to 7:30 p.m. at Palmer Park, 201 E. 111th Street, Chicago, IL 60628 to update the community on results of the environmental analysis to date and project progress. Your agency is cordially invited to attend this open house meeting. CTA continues to receive feedback on the project and potential impacts, which will be addressed in the Draft EIS. The meeting format will be an open exchange of information between the attendees and the CTA staff. There will be no formal presentation or testimony.

CTA previously held agency and public scoping meetings in September 2009, and hosted a public open house in August 2011. Since this time, CTA has been preparing the Draft EIS based on analysis of the impacts identified for each of the project alternatives. The Draft EIS is expected to be published for public review in spring 2015. The Draft EIS will document potential benefits and impacts of the Locally Preferred Alternative. This first alternative includes three possibilities: an option running along the existing freight rail tracks of the Union Pacific Railroad (UPRR) right-of-way (ROW Option), in addition to an East Option and a West Option adjacent to the UPRR tracks. The Draft EIS will also describe other build alternatives that are under consideration, including a rail alternative along Halsted Street, and a bus rapid transit (BRT) alternative along Michigan Avenue, in addition to the No Build Alternative.

Your agency has previously agreed to be a participating agency for this project. At this time, we would like to reconfirm your involvement as a participating agency and your contact information. If you are not the right contact within your organization or would like to designate another person for future coordination efforts, please email me at standon@transitchicago.com with the contact's name, title, and email address. FTA and CTA will use this contact information to provide future updates about the project.

Additional information about the project is available at: transitchicago.com/RedEIS.

If you have any questions, please do not hesitate to contact me. Thank you for your participation on this project.

Sincerely,

Sonali Tandon

Project Manager Strategic Planning and Policy

312.681.4246

standon@transitchicago.com



April 17, 2014

Mr. Benet Haller City of Chicago Department of Housing and Economic Development 121 N. LaSalle St. 10th Floor Chicago, IL 60602

Re: CTA Red Line Extension (RLE) Project Environmental Review Process Update

Dear Mr. Haller:

The Federal Transit Administration (FTA) as lead agency, in cooperation with the Chicago Transit Authority (CTA) as a joint lead agency, has been working to prepare an Environmental Impact Statement (EIS) for the proposed Red Line Extension (RLE) project. The proposed project would extend the Red Line from the existing 95th Street Terminal to the vicinity of 130th Street, subject to the availability of funding.

CTA will be hosting an open house on May 13, 2014 from 5:30 p.m. to 7:30 p.m. at Palmer Park, 201 E. 111th Street, Chicago, IL 60628 to update the community on results of the environmental analysis to date and project progress. Your agency is cordially invited to attend this open house meeting. CTA continues to receive feedback on the project and potential impacts, which will be addressed in the Draft EIS. The meeting format will be an open exchange of information between the attendees and the CTA staff. There will be no formal presentation or testimony.

CTA previously held agency and public scoping meetings in September 2009, and hosted a public open house in August 2011. Since this time, CTA has been preparing the Draft EIS based on analysis of the impacts identified for each of the project alternatives. The Draft EIS is expected to be published for public review in spring 2015. The Draft EIS will document potential benefits and impacts of the Locally Preferred Alternative. This first alternative includes three possibilities: an option running along the existing freight rail tracks of the Union Pacific Railroad (UPRR) right-of-way (ROW Option), in addition to an East Option and a West Option adjacent to the UPRR tracks. The Draft EIS will also describe other build alternatives that are under consideration, including a rail alternative along Halsted Street, and a bus rapid transit (BRT) alternative along Michigan Avenue, in addition to the No Build Alternative.

In developing the Draft EIS over the last year, CTA has reached out to a number of participating agencies regarding input on the impact assessment methodologies and the draft technical analyses in each agency's area of expertise. As the project moves forward and the Draft EIS is further developed, as a participating agency, you may be asked to review and comment on

sections of the document. This will be your opportunity to communicate any concerns of your agency on the adequacy of the document, the alternatives considered, the anticipated impacts and proposed mitigation.

Your agency has previously agreed to be a participating agency for this project. At this time, we would like to reconfirm your involvement as a participating agency and your contact information. If you are not the right contact within your organization or would like to designate another person for future coordination efforts, please email me at standon@transitchicago.com with the contact's name, title, and email address. FTA and CTA will use this contact information to provide future updates about the project.

Additional information about the project is available at: transitchicago.com/RedEIS.

If you have any questions, please do not hesitate to contact me. Thank you for your participation on this project.

Sincerely,

Sonali Tandon

Project Manager

Strategic Planning and Policy

312.681.4246

standon@transitchicago.com



April 17, 2014

Mr. Kevin Laberge Bureau of Environmental, Health & Safety Management City of Chicago Department of Fleet and Facility Management 30 N. LaSalle St. Suite 300 Chicago, IL 60602

Re: CTA Red Line Extension (RLE) Project Environmental Review Process Update

Dear Mr. Laberge:

The Federal Transit Administration (FTA) as lead agency, in cooperation with the Chicago Transit Authority (CTA) as a joint lead agency, has been working to prepare an Environmental Impact Statement (EIS) for the proposed Red Line Extension (RLE) project. The proposed project would extend the Red Line from the existing 95th Street Terminal to the vicinity of 130th Street, subject to the availability of funding.

CTA will be hosting an open house on May 13, 2014 from 5:30 p.m. to 7:30 p.m. at Palmer Park, 201 E. 111th Street, Chicago, IL 60628 to update the community on results of the environmental analysis to date and project progress. Your agency is cordially invited to attend this open house meeting. CTA continues to receive feedback on the project and potential impacts, which will be addressed in the Draft EIS. The meeting format will be an open exchange of information between the attendees and the CTA staff. There will be no formal presentation or testimony.

CTA previously held agency and public scoping meetings in September 2009, and hosted a public open house in August 2011. Since this time, CTA has been preparing the Draft EIS based on analysis of the impacts identified for each of the project alternatives. The Draft EIS is expected to be published for public review in spring 2015. The Draft EIS will document potential benefits and impacts of the Locally Preferred Alternative. This first alternative includes three possibilities: an option running along the existing freight rail tracks of the Union Pacific Railroad (UPRR) right-of-way (ROW Option), in addition to an East Option and a West Option adjacent to the UPRR tracks. The Draft EIS will also describe other build alternatives that are under consideration, including a rail alternative along Halsted Street, and a bus rapid transit (BRT) alternative along Michigan Avenue, in addition to the No Build Alternative.

Your agency has previously agreed to be a participating agency for this project. At this time, we would like to reconfirm your involvement as a participating agency and your contact information. If you are not the right contact within your organization or would like to designate another person for future coordination efforts, please email me at standon@transitchicago.com with the contact's name, title, and email address. FTA and CTA will use this contact information to provide future updates about the project.

Additional information about the project is available at: transitchicago.com/RedEIS.

If you have any questions, please do not hesitate to contact me. Thank you for your participation on this project.

Sincerely,

Sonali Tandon

Project Manager Strategic Planning and Policy

312.681.4246

standon@transitchicago.com



April 17, 2014

Ms. Luann Hamilton
Director, Transportation Planning
City of Chicago Department of Transportation
30 N. LaSalle St.
Suite 500
Chicago, IL 60602

Re: CTA Red Line Extension (RLE) Project Environmental Review Process Update

Dear Ms. Hamilton:

The Federal Transit Administration (FTA) as lead agency, in cooperation with the Chicago Transit Authority (CTA) as a joint lead agency, has been working to prepare an Environmental Impact Statement (EIS) for the proposed Red Line Extension (RLE) project. The proposed project would extend the Red Line from the existing 95th Street Terminal to the vicinity of 130th Street, subject to the availability of funding.

CTA will be hosting an open house on May 13, 2014 from 5:30 p.m. to 7:30 p.m. at Palmer Park, 201 E. 111th Street, Chicago, IL 60628 to update the community on results of the environmental analysis to date and project progress. Your agency is cordially invited to attend this open house meeting. CTA continues to receive feedback on the project and potential impacts, which will be addressed in the Draft EIS. The meeting format will be an open exchange of information between the attendees and the CTA staff. There will be no formal presentation or testimony.

CTA previously held agency and public scoping meetings in September 2009, and hosted a public open house in August 2011. Since this time, CTA has been preparing the Draft EIS based on analysis of the impacts identified for each of the project alternatives. The Draft EIS is expected to be published for public review in spring 2015. The Draft EIS will document potential benefits and impacts of the Locally Preferred Alternative. This first alternative includes three possibilities: an option running along the existing freight rail tracks of the Union Pacific Railroad (UPRR) right-of-way (ROW Option), in addition to an East Option and a West Option adjacent to the UPRR tracks. The Draft EIS will also describe other build alternatives that are under consideration, including a rail alternative along Halsted Street, and a bus rapid transit (BRT) alternative along Michigan Avenue, in addition to the No Build Alternative.

Your agency has previously agreed to be a participating agency for this project. At this time, we would like to reconfirm your involvement as a participating agency and your contact information. If you are not the right contact within your organization or would like to designate another person for future coordination efforts, please email me at standon@transitchicago.com with the contact's name, title, and email address. FTA and CTA will use this contact information to provide future updates about the project.

Additional information about the project is available at: transitchicago.com/RedEIS.

If you have any questions, please do not hesitate to contact me. Thank you for your participation on this project.

Sincerely,

Sonali Tandon

Project Manager Strategic Planning and Policy

312.681.4246

standon@transitchicago.com



April 17, 2014

Mr. Jeffrey Sriver Projects Administrator City of Chicago Department of Transportation 30 N. LaSalle Street Suite 500 Chicago, IL 60602

Re: CTA Red Line Extension (RLE) Project Environmental Review Process Update

Dear Mr. Sriver:

The Federal Transit Administration (FTA) as lead agency, in cooperation with the Chicago Transit Authority (CTA) as a joint lead agency, has been working to prepare an Environmental Impact Statement (EIS) for the proposed Red Line Extension (RLE) project. The proposed project would extend the Red Line from the existing 95th Street Terminal to the vicinity of 130th Street, subject to the availability of funding.

CTA will be hosting an open house on May 13, 2014 from 5:30 p.m. to 7:30 p.m. at Palmer Park, 201 E. 111th Street, Chicago, IL 60628 to update the community on results of the environmental analysis to date and project progress. Your agency is cordially invited to attend this open house meeting. CTA continues to receive feedback on the project and potential impacts, which will be addressed in the Draft EIS. The meeting format will be an open exchange of information between the attendees and the CTA staff. There will be no formal presentation or testimony.

CTA previously held agency and public scoping meetings in September 2009, and hosted a public open house in August 2011. Since this time, CTA has been preparing the Draft EIS based on analysis of the impacts identified for each of the project alternatives. The Draft EIS is expected to be published for public review in spring 2015. The Draft EIS will document potential benefits and impacts of the Locally Preferred Alternative. This first alternative includes three possibilities: an option running along the existing freight rail tracks of the Union Pacific Railroad (UPRR) right-of-way (ROW Option), in addition to an East Option and a West Option adjacent to the UPRR tracks. The Draft EIS will also describe other build alternatives that are under consideration, including a rail alternative along Halsted Street, and a bus rapid transit (BRT) alternative along Michigan Avenue, in addition to the No Build Alternative.

Your agency has previously agreed to be a participating agency for this project. At this time, we would like to reconfirm your involvement as a participating agency and your contact information. If you are not the right contact within your organization or would like to designate another person for future coordination efforts, please email me at standon@transitchicago.com with the contact's name, title, and email address. FTA and CTA will use this contact information to provide future updates about the project.

Additional information about the project is available at: transitchicago.com/RedEIS.

If you have any questions, please do not hesitate to contact me. Thank you for your participation on this project.

Sincerely,

Sonali Tandon

Project Manager Strategic Planning and Policy

312.681.4246

standon@transitchicago.com



April 17, 2014

Mr. Joe Deal Director of Regional Programs City of Chicago Office of the Mayor 121 N. LaSalle St. Room 509 Chicago, IL 60602

Re: CTA Red Line Extension (RLE) Project Environmental Review Process Update

Dear Mr. Deal:

The Federal Transit Administration (FTA) as lead agency, in cooperation with the Chicago Transit Authority (CTA) as a joint lead agency, has been working to prepare an Environmental Impact Statement (EIS) for the proposed Red Line Extension (RLE) project. The proposed project would extend the Red Line from the existing 95th Street Terminal to the vicinity of 130th Street, subject to the availability of funding.

CTA will be hosting an open house on May 13, 2014 from 5:30 p.m. to 7:30 p.m. at Palmer Park, 201 E. 111th Street, Chicago, IL 60628 to update the community on results of the environmental analysis to date and project progress. Your agency is cordially invited to attend this open house meeting. CTA continues to receive feedback on the project and potential impacts, which will be addressed in the Draft EIS. The meeting format will be an open exchange of information between the attendees and the CTA staff. There will be no formal presentation or testimony.

CTA previously held agency and public scoping meetings in September 2009, and hosted a public open house in August 2011. Since this time, CTA has been preparing the Draft EIS based on analysis of the impacts identified for each of the project alternatives. The Draft EIS is expected to be published for public review in spring 2015. The Draft EIS will document potential benefits and impacts of the Locally Preferred Alternative. This first alternative includes three possibilities: an option running along the existing freight rail tracks of the Union Pacific Railroad (UPRR) right-of-way (ROW Option), in addition to an East Option and a West Option adjacent to the UPRR tracks. The Draft EIS will also describe other build alternatives that are under consideration, including a rail alternative along Halsted Street, and a bus rapid transit (BRT) alternative along Michigan Avenue, in addition to the No Build Alternative.

Your agency has previously agreed to be a participating agency for this project. At this time, we would like to reconfirm your involvement as a participating agency and your contact information. If you are not the right contact within your organization or would like to designate another person for future coordination efforts, please email me at standon@transitchicago.com with the contact's name, title, and email address. FTA and CTA will use this contact information to provide future updates about the project.

Additional information about the project is available at: transitchicago.com/RedEIS.

If you have any questions, please do not hesitate to contact me. Thank you for your participation on this project.

Sincerely,

Sonali Tandon

Project Manager Strategic Planning and Policy

312.681.4246

standon@transitchicago.com



April 17, 2014

Mr. Garry McCarthy Superintendent City of Chicago Police Department 3510 S. Michigan Ave. Chicago, IL 60653

Re: CTA Red Line Extension (RLE) Project Environmental Review Process Update

Dear Mr. McCarthy:

The Federal Transit Administration (FTA) as lead agency, in cooperation with the Chicago Transit Authority (CTA) as a joint lead agency, has been working to prepare an Environmental Impact Statement (EIS) for the proposed Red Line Extension (RLE) project. The proposed project would extend the Red Line from the existing 95th Street Terminal to the vicinity of 130th Street, subject to the availability of funding.

CTA will be hosting an open house on May 13, 2014 from 5:30 p.m. to 7:30 p.m. at Palmer Park, 201 E. 111th Street, Chicago, IL 60628 to update the community on results of the environmental analysis to date and project progress. Your agency is cordially invited to attend this open house meeting. CTA continues to receive feedback on the project and potential impacts, which will be addressed in the Draft EIS. The meeting format will be an open exchange of information between the attendees and the CTA staff. There will be no formal presentation or testimony.

CTA previously held agency and public scoping meetings in September 2009, and hosted a public open house in August 2011. Since this time, CTA has been preparing the Draft EIS based on analysis of the impacts identified for each of the project alternatives. The Draft EIS is expected to be published for public review in spring 2015. The Draft EIS will document potential benefits and impacts of the Locally Preferred Alternative. This first alternative includes three possibilities: an option running along the existing freight rail tracks of the Union Pacific Railroad (UPRR) right-of-way (ROW Option), in addition to an East Option and a West Option adjacent to the UPRR tracks. The Draft EIS will also describe other build alternatives that are under consideration, including a rail alternative along Halsted Street, and a bus rapid transit (BRT) alternative along Michigan Avenue, in addition to the No Build Alternative.

In developing the Draft EIS over the last year, CTA has reached out to a number of participating agencies regarding input on the impact assessment methodologies and the draft technical analyses in each agency's area of expertise. As the project moves forward and the Draft EIS is further developed, as a participating agency, you may be asked to review and comment on

sections of the document. This will be your opportunity to communicate any concerns of your agency on the adequacy of the document, the alternatives considered, the anticipated impacts and proposed mitigation.

Your agency has previously agreed to be a participating agency for this project. At this time, we would like to reconfirm your involvement as a participating agency and your contact information. If you are not the right contact within your organization or would like to designate another person for future coordination efforts, please email me at standon@transitchicago.com with the contact's name, title, and email address. FTA and CTA will use this contact information to provide future updates about the project.

Additional information about the project is available at: transitchicago.com/RedEIS.

If you have any questions, please do not hesitate to contact me. Thank you for your participation on this project.

Sincerely,

Sonali Tandon

Project Manager

Strategic Planning and Policy

312.681.4246

standon@transitchicago.com



April 17, 2014

Deputy Chief Steve Georgas Bureau of Patrol; Special Functions City of Chicago Police Department 3510 S. Michigan Ave. Chicago, IL 60653

Re: CTA Red Line Extension (RLE) Project Environmental Review Process Update

Dear Deputy Chief Georgas:

The Federal Transit Administration (FTA) as lead agency, in cooperation with the Chicago Transit Authority (CTA) as a joint lead agency, has been working to prepare an Environmental Impact Statement (EIS) for the proposed Red Line Extension (RLE) project. The proposed project would extend the Red Line from the existing 95th Street Terminal to the vicinity of 130th Street, subject to the availability of funding.

CTA will be hosting an open house on May 13, 2014 from 5:30 p.m. to 7:30 p.m. at Palmer Park, 201 E. 111th Street, Chicago, IL 60628 to update the community on results of the environmental analysis to date and project progress. Your agency is cordially invited to attend this open house meeting. CTA continues to receive feedback on the project and potential impacts, which will be addressed in the Draft EIS. The meeting format will be an open exchange of information between the attendees and the CTA staff. There will be no formal presentation or testimony.

CTA previously held agency and public scoping meetings in September 2009, and hosted a public open house in August 2011. Since this time, CTA has been preparing the Draft EIS based on analysis of the impacts identified for each of the project alternatives. The Draft EIS is expected to be published for public review in spring 2015. The Draft EIS will document potential benefits and impacts of the Locally Preferred Alternative. This first alternative includes three possibilities: an option running along the existing freight rail tracks of the Union Pacific Railroad (UPRR) right-of-way (ROW Option), in addition to an East Option and a West Option adjacent to the UPRR tracks. The Draft EIS will also describe other build alternatives that are under consideration, including a rail alternative along Halsted Street, and a bus rapid transit (BRT) alternative along Michigan Avenue, in addition to the No Build Alternative.

In developing the Draft EIS over the last year, CTA has reached out to a number of participating agencies regarding input on the impact assessment methodologies and the draft technical analyses in each agency's area of expertise. As the project moves forward and the Draft EIS is further developed, as a participating agency, you may be asked to review and comment on

sections of the document. This will be your opportunity to communicate any concerns of your agency on the adequacy of the document, the alternatives considered, the anticipated impacts and proposed mitigation.

Your agency has previously agreed to be a participating agency for this project. At this time, we would like to reconfirm your involvement as a participating agency and your contact information. If you are not the right contact within your organization or would like to designate another person for future coordination efforts, please email me at standon@transitchicago.com with the contact's name, title, and email address. FTA and CTA will use this contact information to provide future updates about the project.

Additional information about the project is available at: transitchicago.com/RedEIS.

If you have any questions, please do not hesitate to contact me. Thank you for your participation on this project.

Sincerely,

Sonali Tandon

Project Manager

Strategic Planning and Policy

312.681.4246

standon@transitchicago.com



April 17, 2014

Commander Nancy Lipman
Public Transportation Section
City of Chicago Police Department
1718 S. State St.
Annex Building
Chicago, IL 60616

Re: CTA Red Line Extension (RLE) Project Environmental Review Process Update

Dear Commander Lipman:

The Federal Transit Administration (FTA) as lead agency, in cooperation with the Chicago Transit Authority (CTA) as a joint lead agency, has been working to prepare an Environmental Impact Statement (EIS) for the proposed Red Line Extension (RLE) project. The proposed project would extend the Red Line from the existing 95th Street Terminal to the vicinity of 130th Street, subject to the availability of funding.

CTA will be hosting an open house on May 13, 2014 from 5:30 p.m. to 7:30 p.m. at Palmer Park, 201 E. 111th Street, Chicago, IL 60628 to update the community on results of the environmental analysis to date and project progress. Your agency is cordially invited to attend this open house meeting. CTA continues to receive feedback on the project and potential impacts, which will be addressed in the Draft EIS. The meeting format will be an open exchange of information between the attendees and the CTA staff. There will be no formal presentation or testimony.

CTA previously held agency and public scoping meetings in September 2009, and hosted a public open house in August 2011. Since this time, CTA has been preparing the Draft EIS based on analysis of the impacts identified for each of the project alternatives. The Draft EIS is expected to be published for public review in spring 2015. The Draft EIS will document potential benefits and impacts of the Locally Preferred Alternative. This first alternative includes three possibilities: an option running along the existing freight rail tracks of the Union Pacific Railroad (UPRR) right-of-way (ROW Option), in addition to an East Option and a West Option adjacent to the UPRR tracks. The Draft EIS will also describe other build alternatives that are under consideration, including a rail alternative along Halsted Street, and a bus rapid transit (BRT) alternative along Michigan Avenue, in addition to the No Build Alternative.

Your agency has previously agreed to be a participating agency for this project. At this time, we would like to reconfirm your involvement as a participating agency and your contact information. If you are not the right contact within your organization or would like to designate another person for future coordination efforts, please email me at standon@transitchicago.com with the contact's name, title, and email address. FTA and CTA will use this contact information to provide future updates about the project.

Additional information about the project is available at: transitchicago.com/RedEIS.

If you have any questions, please do not hesitate to contact me. Thank you for your participation on this project.

Sincerely,

Sonali Tandon

Project Manager Strategic Planning and Policy

312.681.4246

standon@transitchicago.com



April 17, 2014

Ms. Lynette Ciavarella Director, Planning and Analysis Metra Commuter Rail 547 W. Jackson Blvd. 13th Floor Chicago, IL 60661

Re: CTA Red Line Extension (RLE) Project Environmental Review Process Update

Dear Ms. Ciavarella:

The Federal Transit Administration (FTA) as lead agency, in cooperation with the Chicago Transit Authority (CTA) as a joint lead agency, has been working to prepare an Environmental Impact Statement (EIS) for the proposed Red Line Extension (RLE) project. The proposed project would extend the Red Line from the existing 95th Street Terminal to the vicinity of 130th Street, subject to the availability of funding.

CTA will be hosting an open house on May 13, 2014 from 5:30 p.m. to 7:30 p.m. at Palmer Park, 201 E. 111th Street, Chicago, IL 60628 to update the community on results of the environmental analysis to date and project progress. Your agency is cordially invited to attend this open house meeting. CTA continues to receive feedback on the project and potential impacts, which will be addressed in the Draft EIS. The meeting format will be an open exchange of information between the attendees and the CTA staff. There will be no formal presentation or testimony.

CTA previously held agency and public scoping meetings in September 2009, and hosted a public open house in August 2011. Since this time, CTA has been preparing the Draft EIS based on analysis of the impacts identified for each of the project alternatives. The Draft EIS is expected to be published for public review in spring 2015. The Draft EIS will document potential benefits and impacts of the Locally Preferred Alternative. This first alternative includes three possibilities: an option running along the existing freight rail tracks of the Union Pacific Railroad (UPRR) right-of-way (ROW Option), in addition to an East Option and a West Option adjacent to the UPRR tracks. The Draft EIS will also describe other build alternatives that are under consideration, including a rail alternative along Halsted Street, and a bus rapid transit (BRT) alternative along Michigan Avenue, in addition to the No Build Alternative.

Your agency has previously agreed to be a participating agency for this project. At this time, we would like to reconfirm your involvement as a participating agency and your contact information. If you are not the right contact within your organization or would like to designate another person for future coordination efforts, please email me at standon@transitchicago.com with the contact's name, title, and email address. FTA and CTA will use this contact information to provide future updates about the project.

Additional information about the project is available at: transitchicago.com/RedEIS.

If you have any questions, please do not hesitate to contact me. Thank you for your participation on this project.

Sincerely,

Sonali Tandon

Project Manager Strategic Planning and Policy

312.681.4246

standon@transitchicago.com



April 17, 2014

Mr. David Kralik
Department Head, Long Range Planning
Metra Commuter Rail
547 W. Jackson Blvd.
13th Floor
Chicago, IL 60661

Re: CTA Red Line Extension (RLE) Project Environmental Review Process Update

Dear Mr. Kralik:

The Federal Transit Administration (FTA) as lead agency, in cooperation with the Chicago Transit Authority (CTA) as a joint lead agency, has been working to prepare an Environmental Impact Statement (EIS) for the proposed Red Line Extension (RLE) project. The proposed project would extend the Red Line from the existing 95th Street Terminal to the vicinity of 130th Street, subject to the availability of funding.

CTA will be hosting an open house on May 13, 2014 from 5:30 p.m. to 7:30 p.m. at Palmer Park, 201 E. 111th Street, Chicago, IL 60628 to update the community on results of the environmental analysis to date and project progress. Your agency is cordially invited to attend this open house meeting. CTA continues to receive feedback on the project and potential impacts, which will be addressed in the Draft EIS. The meeting format will be an open exchange of information between the attendees and the CTA staff. There will be no formal presentation or testimony.

CTA previously held agency and public scoping meetings in September 2009, and hosted a public open house in August 2011. Since this time, CTA has been preparing the Draft EIS based on analysis of the impacts identified for each of the project alternatives. The Draft EIS is expected to be published for public review in spring 2015. The Draft EIS will document potential benefits and impacts of the Locally Preferred Alternative. This first alternative includes three possibilities: an option running along the existing freight rail tracks of the Union Pacific Railroad (UPRR) right-of-way (ROW Option), in addition to an East Option and a West Option adjacent to the UPRR tracks. The Draft EIS will also describe other build alternatives that are under consideration, including a rail alternative along Halsted Street, and a bus rapid transit (BRT) alternative along Michigan Avenue, in addition to the No Build Alternative.

Your agency has previously agreed to be a participating agency for this project. At this time, we would like to reconfirm your involvement as a participating agency and your contact information. If you are not the right contact within your organization or would like to designate another person for future coordination efforts, please email me at standon@transitchicago.com with the contact's name, title, and email address. FTA and CTA will use this contact information to provide future updates about the project.

Additional information about the project is available at: transitchicago.com/RedEIS.

If you have any questions, please do not hesitate to contact me. Thank you for your participation on this project.

Sincerely,

Sonali Tandon

Project Manager Strategic Planning and Policy

312.681.4246

standon@transitchicago.com



April 17, 2014

Ms. Kathleen Meany President, Board of Commissioners Metropolitan Water Reclamation District of Greater Chicago 100 E. Erie St. Chicago, IL 60611

Re: CTA Red Line Extension (RLE) Project Environmental Review Process Update

Dear Ms. Meany:

The Federal Transit Administration (FTA) as lead agency, in cooperation with the Chicago Transit Authority (CTA) as a joint lead agency, has been working to prepare an Environmental Impact Statement (EIS) for the proposed Red Line Extension (RLE) project. The proposed project would extend the Red Line from the existing 95th Street Terminal to the vicinity of 130th Street, subject to the availability of funding.

CTA will be hosting an open house on May 13, 2014 from 5:30 p.m. to 7:30 p.m. at Palmer Park, 201 E. 111th Street, Chicago, IL 60628 to update the community on results of the environmental analysis to date and project progress. Your agency is cordially invited to attend this open house meeting. CTA continues to receive feedback on the project and potential impacts, which will be addressed in the Draft EIS. The meeting format will be an open exchange of information between the attendees and the CTA staff. There will be no formal presentation or testimony.

CTA previously held agency and public scoping meetings in September 2009, and hosted a public open house in August 2011. Since this time, CTA has been preparing the Draft EIS based on analysis of the impacts identified for each of the project alternatives. The Draft EIS is expected to be published for public review in spring 2015. The Draft EIS will document potential benefits and impacts of the Locally Preferred Alternative. This first alternative includes three possibilities: an option running along the existing freight rail tracks of the Union Pacific Railroad (UPRR) right-of-way (ROW Option), in addition to an East Option and a West Option adjacent to the UPRR tracks. The Draft EIS will also describe other build alternatives that are under consideration, including a rail alternative along Halsted Street, and a bus rapid transit (BRT) alternative along Michigan Avenue, in addition to the No Build Alternative.

Your agency has previously agreed to be a participating agency for this project. At this time, we would like to reconfirm your involvement as a participating agency and your contact information. If you are not the right contact within your organization or would like to designate another person for future coordination efforts, please email me at standon@transitchicago.com with the contact's name, title, and email address. FTA and CTA will use this contact information to provide future updates about the project.

Additional information about the project is available at: transitchicago.com/RedEIS.

If you have any questions, please do not hesitate to contact me. Thank you for your participation on this project.

Sincerely,

Sonali Tandon

Project Manager

Strategic Planning and Policy

312.681.4246

standon@transitchicago.com



April 17, 2014

Mr. Joseph Schuessler Principal Civil Engineer Metropolitan Water Reclamation District of Greater Chicago 100 East Erie Street Chicago, IL 60611

Re: CTA Red Line Extension (RLE) Project Environmental Review Process Update

Dear Mr. Schuessler:

The Federal Transit Administration (FTA) as lead agency, in cooperation with the Chicago Transit Authority (CTA) as a joint lead agency, has been working to prepare an Environmental Impact Statement (EIS) for the proposed Red Line Extension (RLE) project. The proposed project would extend the Red Line from the existing 95th Street Terminal to the vicinity of 130th Street, subject to the availability of funding.

CTA will be hosting an open house on May 13, 2014 from 5:30 p.m. to 7:30 p.m. at Palmer Park, 201 E. 111th Street, Chicago, IL 60628 to update the community on results of the environmental analysis to date and project progress. Your agency is cordially invited to attend this open house meeting. CTA continues to receive feedback on the project and potential impacts, which will be addressed in the Draft EIS. The meeting format will be an open exchange of information between the attendees and the CTA staff. There will be no formal presentation or testimony.

CTA previously held agency and public scoping meetings in September 2009, and hosted a public open house in August 2011. Since this time, CTA has been preparing the Draft EIS based on analysis of the impacts identified for each of the project alternatives. The Draft EIS is expected to be published for public review in spring 2015. The Draft EIS will document potential benefits and impacts of the Locally Preferred Alternative. This first alternative includes three possibilities: an option running along the existing freight rail tracks of the Union Pacific Railroad (UPRR) right-of-way (ROW Option), in addition to an East Option and a West Option adjacent to the UPRR tracks. The Draft EIS will also describe other build alternatives that are under consideration, including a rail alternative along Halsted Street, and a bus rapid transit (BRT) alternative along Michigan Avenue, in addition to the No Build Alternative.

Your agency has previously agreed to be a participating agency for this project. At this time, we would like to reconfirm your involvement as a participating agency and your contact information. If you are not the right contact within your organization or would like to designate another person for future coordination efforts, please email me at standon@transitchicago.com with the contact's name, title, and email address. FTA and CTA will use this contact information to provide future updates about the project.

Additional information about the project is available at: transitchicago.com/RedEIS.

If you have any questions, please do not hesitate to contact me. Thank you for your participation on this project.

Sincerely,

Sonali Tandon

Project Manager

Strategic Planning and Policy

312.681.4246

standon@transitchicago.com



April 17, 2014

Ms. Leanne Redden
Senior Deputy, Executive Director of Planning
Regional Transportation Authority
175 W. Jackson Blvd.
Suite 1550
Chicago, IL 60604

Re: CTA Red Line Extension (RLE) Project Environmental Review Process Update

Dear Ms. Redden:

The Federal Transit Administration (FTA) as lead agency, in cooperation with the Chicago Transit Authority (CTA) as a joint lead agency, has been working to prepare an Environmental Impact Statement (EIS) for the proposed Red Line Extension (RLE) project. The proposed project would extend the Red Line from the existing 95th Street Terminal to the vicinity of 130th Street, subject to the availability of funding.

CTA will be hosting an open house on May 13, 2014 from 5:30 p.m. to 7:30 p.m. at Palmer Park, 201 E. 111th Street, Chicago, IL 60628 to update the community on results of the environmental analysis to date and project progress. Your agency is cordially invited to attend this open house meeting. CTA continues to receive feedback on the project and potential impacts, which will be addressed in the Draft EIS. The meeting format will be an open exchange of information between the attendees and the CTA staff. There will be no formal presentation or testimony.

CTA previously held agency and public scoping meetings in September 2009, and hosted a public open house in August 2011. Since this time, CTA has been preparing the Draft EIS based on analysis of the impacts identified for each of the project alternatives. The Draft EIS is expected to be published for public review in spring 2015. The Draft EIS will document potential benefits and impacts of the Locally Preferred Alternative. This first alternative includes three possibilities: an option running along the existing freight rail tracks of the Union Pacific Railroad (UPRR) right-of-way (ROW Option), in addition to an East Option and a West Option adjacent to the UPRR tracks. The Draft EIS will also describe other build alternatives that are under consideration, including a rail alternative along Halsted Street, and a bus rapid transit (BRT) alternative along Michigan Avenue, in addition to the No Build Alternative.

In developing the Draft EIS over the last year, CTA has reached out to a number of participating agencies regarding input on the impact assessment methodologies and the draft technical analyses in each agency's area of expertise. As the project moves forward and the Draft EIS is

further developed, as a participating agency, you may be asked to review and comment on sections of the document. This will be your opportunity to communicate any concerns of your agency on the adequacy of the document, the alternatives considered, the anticipated impacts and proposed mitigation.

Your agency has previously agreed to be a participating agency for this project. At this time, we would like to reconfirm your involvement as a participating agency and your contact information. If you are not the right contact within your organization or would like to designate another person for future coordination efforts, please email me at standon@transitchicago.com with the contact's name, title, and email address. FTA and CTA will use this contact information to provide future updates about the project.

Additional information about the project is available at: transitchicago.com/RedEIS.

If you have any questions, please do not hesitate to contact me. Thank you for your participation on this project.

Sincerely,

Sonali Tandon

Project Manager Strategic Planning and Policy

312.681.4246

standon@transitchicago.com



April 17, 2014

Mr. Peter Fahrenwald Manager, Regional and Corridor Planning Regional Transportation Authority 175 W. Jackson Blvd. Suite 1550 Chicago, IL 60604

Re: CTA Red Line Extension (RLE) Project Environmental Review Process Update

Dear Mr. Fahrenwald:

The Federal Transit Administration (FTA) as lead agency, in cooperation with the Chicago Transit Authority (CTA) as a joint lead agency, has been working to prepare an Environmental Impact Statement (EIS) for the proposed Red Line Extension (RLE) project. The proposed project would extend the Red Line from the existing 95th Street Terminal to the vicinity of 130th Street, subject to the availability of funding.

CTA will be hosting an open house on May 13, 2014 from 5:30 p.m. to 7:30 p.m. at Palmer Park, 201 E. 111th Street, Chicago, IL 60628 to update the community on results of the environmental analysis to date and project progress. Your agency is cordially invited to attend this open house meeting. CTA continues to receive feedback on the project and potential impacts, which will be addressed in the Draft EIS. The meeting format will be an open exchange of information between the attendees and the CTA staff. There will be no formal presentation or testimony.

CTA previously held agency and public scoping meetings in September 2009, and hosted a public open house in August 2011. Since this time, CTA has been preparing the Draft EIS based on analysis of the impacts identified for each of the project alternatives. The Draft EIS is expected to be published for public review in spring 2015. The Draft EIS will document potential benefits and impacts of the Locally Preferred Alternative. This first alternative includes three possibilities: an option running along the existing freight rail tracks of the Union Pacific Railroad (UPRR) right-of-way (ROW Option), in addition to an East Option and a West Option adjacent to the UPRR tracks. The Draft EIS will also describe other build alternatives that are under consideration, including a rail alternative along Halsted Street, and a bus rapid transit (BRT) alternative along Michigan Avenue, in addition to the No Build Alternative.

In developing the Draft EIS over the last year, CTA has reached out to a number of participating agencies regarding input on the impact assessment methodologies and the draft technical analyses in each agency's area of expertise. As the project moves forward and the Draft EIS is

further developed, as a participating agency, you may be asked to review and comment on sections of the document. This will be your opportunity to communicate any concerns of your agency on the adequacy of the document, the alternatives considered, the anticipated impacts and proposed mitigation.

Your agency has previously agreed to be a participating agency for this project. At this time, we would like to reconfirm your involvement as a participating agency and your contact information. If you are not the right contact within your organization or would like to designate another person for future coordination efforts, please email me at standon@transitchicago.com with the contact's name, title, and email address. FTA and CTA will use this contact information to provide future updates about the project.

Additional information about the project is available at: transitchicago.com/RedEIS.

If you have any questions, please do not hesitate to contact me. Thank you for your participation on this project.

Sincerely,

Sonali Tandon

Project Manager Strategic Planning and Policy

312.681.4246

standon@transitchicago.com



April 17, 2014

Mr. David Tomzik Manager, Long Range Planning Pace 550 W. Algonquin Road Arlington Heights, IL 60005

Re: CTA Red Line Extension (RLE) Project Environmental Review Process Update

Dear Mr. Tomzik:

The Federal Transit Administration (FTA) as lead agency, in cooperation with the Chicago Transit Authority (CTA) as a joint lead agency, has been working to prepare an Environmental Impact Statement (EIS) for the proposed Red Line Extension (RLE) project. The proposed project would extend the Red Line from the existing 95th Street Terminal to the vicinity of 130th Street, subject to the availability of funding.

CTA will be hosting an open house on May 13, 2014 from 5:30 p.m. to 7:30 p.m. at Palmer Park, 201 E. 111th Street, Chicago, IL 60628 to update the community on results of the environmental analysis to date and project progress. Your agency is cordially invited to attend this open house meeting. CTA continues to receive feedback on the project and potential impacts, which will be addressed in the Draft EIS. The meeting format will be an open exchange of information between the attendees and the CTA staff. There will be no formal presentation or testimony.

CTA previously held agency and public scoping meetings in September 2009, and hosted a public open house in August 2011. Since this time, CTA has been preparing the Draft EIS based on analysis of the impacts identified for each of the project alternatives. The Draft EIS is expected to be published for public review in spring 2015. The Draft EIS will document potential benefits and impacts of the Locally Preferred Alternative. This first alternative includes three possibilities: an option running along the existing freight rail tracks of the Union Pacific Railroad (UPRR) right-of-way (ROW Option), in addition to an East Option and a West Option adjacent to the UPRR tracks. The Draft EIS will also describe other build alternatives that are under consideration, including a rail alternative along Halsted Street, and a bus rapid transit (BRT) alternative along Michigan Avenue, in addition to the No Build Alternative.

Your agency has previously agreed to be a participating agency for this project. At this time, we would like to reconfirm your involvement as a participating agency and your contact information. If you are not the right contact within your organization or would like to designate another person for future coordination efforts, please email me at standon@transitchicago.com with the contact's name, title, and email address. FTA and CTA will use this contact information to provide future updates about the project.

Additional information about the project is available at: transitchicago.com/RedEIS.

If you have any questions, please do not hesitate to contact me. Thank you for your participation on this project.

Sincerely,

Sonali Tandon

Project Manager

Strategic Planning and Policy

312.681.4246

standon@transitchicago.com



April 17, 2014

Ms. Lorraine Snorden Manager, Department of Planning Services Pace 550 W. Algonquin Road Arlington Heights, IL 60005

Re: CTA Red Line Extension (RLE) Project Environmental Review Process Update

Dear Ms. Snorden:

The Federal Transit Administration (FTA) as lead agency, in cooperation with the Chicago Transit Authority (CTA) as a joint lead agency, has been working to prepare an Environmental Impact Statement (EIS) for the proposed Red Line Extension (RLE) project. The proposed project would extend the Red Line from the existing 95th Street Terminal to the vicinity of 130th Street, subject to the availability of funding.

CTA will be hosting an open house on May 13, 2014 from 5:30 p.m. to 7:30 p.m. at Palmer Park, 201 E. 111th Street, Chicago, IL 60628 to update the community on results of the environmental analysis to date and project progress. Your agency is cordially invited to attend this open house meeting. CTA continues to receive feedback on the project and potential impacts, which will be addressed in the Draft EIS. The meeting format will be an open exchange of information between the attendees and the CTA staff. There will be no formal presentation or testimony.

CTA previously held agency and public scoping meetings in September 2009, and hosted a public open house in August 2011. Since this time, CTA has been preparing the Draft EIS based on analysis of the impacts identified for each of the project alternatives. The Draft EIS is expected to be published for public review in spring 2015. The Draft EIS will document potential benefits and impacts of the Locally Preferred Alternative. This first alternative includes three possibilities: an option running along the existing freight rail tracks of the Union Pacific Railroad (UPRR) right-of-way (ROW Option), in addition to an East Option and a West Option adjacent to the UPRR tracks. The Draft EIS will also describe other build alternatives that are under consideration, including a rail alternative along Halsted Street, and a bus rapid transit (BRT) alternative along Michigan Avenue, in addition to the No Build Alternative.

Your agency has previously agreed to be a participating agency for this project. At this time, we would like to reconfirm your involvement as a participating agency and your contact information. If you are not the right contact within your organization or would like to designate another person for future coordination efforts, please email me at standon@transitchicago.com with the contact's name, title, and email address. FTA and CTA will use this contact information to provide future updates about the project.

Additional information about the project is available at: transitchicago.com/RedEIS.

If you have any questions, please do not hesitate to contact me. Thank you for your participation on this project.

Sincerely,

Sonali Tandon

Project Manager

Strategic Planning and Policy

312.681.4246

standon@transitchicago.com



April 17, 2014

Ms. Shauna Kelley Bureau of Transportation Chief Illinois Commerce Commission 160 N. LaSalle St. C800 Chicago, IL 60601

Re: CTA Red Line Extension (RLE) Project Environmental Review Process Update

Dear Ms. Kelley:

The Federal Transit Administration (FTA) as lead agency, in cooperation with the Chicago Transit Authority (CTA) as a joint lead agency, has been working to prepare an Environmental Impact Statement (EIS) for the proposed Red Line Extension (RLE) project. The proposed project would extend the Red Line from the existing 95th Street Terminal to the vicinity of 130th Street, subject to the availability of funding.

CTA will be hosting an open house on May 13, 2014 from 5:30 p.m. to 7:30 p.m. at Palmer Park, 201 E. 111th Street, Chicago, IL 60628 to update the community on results of the environmental analysis to date and project progress. Your agency is cordially invited to attend this open house meeting. CTA continues to receive feedback on the project and potential impacts, which will be addressed in the Draft EIS. The meeting format will be an open exchange of information between the attendees and the CTA staff. There will be no formal presentation or testimony.

CTA previously held agency and public scoping meetings in September 2009, and hosted a public open house in August 2011. Since this time, CTA has been preparing the Draft EIS based on analysis of the impacts identified for each of the project alternatives. The Draft EIS is expected to be published for public review in spring 2015. The Draft EIS will document potential benefits and impacts of the Locally Preferred Alternative. This first alternative includes three possibilities: an option running along the existing freight rail tracks of the Union Pacific Railroad (UPRR) right-of-way (ROW Option), in addition to an East Option and a West Option adjacent to the UPRR tracks. The Draft EIS will also describe other build alternatives that are under consideration, including a rail alternative along Halsted Street, and a bus rapid transit (BRT) alternative along Michigan Avenue, in addition to the No Build Alternative.

In developing the Draft EIS over the last year, CTA has reached out to a number of participating agencies regarding input on the impact assessment methodologies and the draft technical analyses in each agency's area of expertise. As the project moves forward and the Draft EIS is

further developed, as a participating agency, you may be asked to review and comment on sections of the document. This will be your opportunity to communicate any concerns of your agency on the adequacy of the document, the alternatives considered, the anticipated impacts and proposed mitigation.

Your agency has previously agreed to be a participating agency for this project. At this time, we would like to reconfirm your involvement as a participating agency and your contact information. If you are not the right contact within your organization or would like to designate another person for future coordination efforts, please email me at standon@transitchicago.com with the contact's name, title, and email address. FTA and CTA will use this contact information to provide future updates about the project.

Additional information about the project is available at: transitchicago.com/RedEIS.

If you have any questions, please do not hesitate to contact me. Thank you for your participation on this project.

Sincerely,

Sonali Tandon

Project Manager Strategic Planning and Policy

312.681.4246

standon@transitchicago.com



April 17, 2014

Mr. Dan Powers Senior Rail Safety Specialist Illinois Commerce Commission 527 East Capitol Avenue Springfield, IL 62701

Re: CTA Red Line Extension (RLE) Project Environmental Review Process Update

Dear Mr. Powers:

The Federal Transit Administration (FTA) as lead agency, in cooperation with the Chicago Transit Authority (CTA) as a joint lead agency, has been working to prepare an Environmental Impact Statement (EIS) for the proposed Red Line Extension (RLE) project. The proposed project would extend the Red Line from the existing 95th Street Terminal to the vicinity of 130th Street, subject to the availability of funding.

CTA will be hosting an open house on May 13, 2014 from 5:30 p.m. to 7:30 p.m. at Palmer Park, 201 E. 111th Street, Chicago, IL 60628 to update the community on results of the environmental analysis to date and project progress. Your agency is cordially invited to attend this open house meeting. CTA continues to receive feedback on the project and potential impacts, which will be addressed in the Draft EIS. The meeting format will be an open exchange of information between the attendees and the CTA staff. There will be no formal presentation or testimony.

CTA previously held agency and public scoping meetings in September 2009, and hosted a public open house in August 2011. Since this time, CTA has been preparing the Draft EIS based on analysis of the impacts identified for each of the project alternatives. The Draft EIS is expected to be published for public review in spring 2015. The Draft EIS will document potential benefits and impacts of the Locally Preferred Alternative. This first alternative includes three possibilities: an option running along the existing freight rail tracks of the Union Pacific Railroad (UPRR) right-of-way (ROW Option), in addition to an East Option and a West Option adjacent to the UPRR tracks. The Draft EIS will also describe other build alternatives that are under consideration, including a rail alternative along Halsted Street, and a bus rapid transit (BRT) alternative along Michigan Avenue, in addition to the No Build Alternative.

Your agency has previously agreed to be a participating agency for this project. At this time, we would like to reconfirm your involvement as a participating agency and your contact information. If you are not the right contact within your organization or would like to designate another person for future coordination efforts, please email me at standon@transitchicago.com with the contact's name, title, and email address. FTA and CTA will use this contact information to provide future updates about the project.

Additional information about the project is available at: transitchicago.com/RedEIS.

If you have any questions, please do not hesitate to contact me. Thank you for your participation on this project.

Sincerely,

Sonali Tandon

Project Manager

Strategic Planning and Policy

312.681.4246

standon@transitchicago.com



April 17, 2014

Mr. Marc Miller Director Illinois Department of Natural Resources One Natural Resources Way Springfield, IL 62702

Re: CTA Red Line Extension (RLE) Project Environmental Review Process Update

Dear Mr. Miller:

The Federal Transit Administration (FTA) as lead agency, in cooperation with the Chicago Transit Authority (CTA) as a joint lead agency, has been working to prepare an Environmental Impact Statement (EIS) for the proposed Red Line Extension (RLE) project. The proposed project would extend the Red Line from the existing 95th Street Terminal to the vicinity of 130th Street, subject to the availability of funding.

CTA will be hosting an open house on May 13, 2014 from 5:30 p.m. to 7:30 p.m. at Palmer Park, 201 E. 111th Street, Chicago, IL 60628 to update the community on results of the environmental analysis to date and project progress. Your agency is cordially invited to attend this open house meeting. CTA continues to receive feedback on the project and potential impacts, which will be addressed in the Draft EIS. The meeting format will be an open exchange of information between the attendees and the CTA staff. There will be no formal presentation or testimony.

CTA previously held agency and public scoping meetings in September 2009, and hosted a public open house in August 2011. Since this time, CTA has been preparing the Draft EIS based on analysis of the impacts identified for each of the project alternatives. The Draft EIS is expected to be published for public review in spring 2015. The Draft EIS will document potential benefits and impacts of the Locally Preferred Alternative. This first alternative includes three possibilities: an option running along the existing freight rail tracks of the Union Pacific Railroad (UPRR) right-of-way (ROW Option), in addition to an East Option and a West Option adjacent to the UPRR tracks. The Draft EIS will also describe other build alternatives that are under consideration, including a rail alternative along Halsted Street, and a bus rapid transit (BRT) alternative along Michigan Avenue, in addition to the No Build Alternative.

Your agency has previously agreed to be a participating agency for this project. At this time, we would like to reconfirm your involvement as a participating agency and your contact information. If you are not the right contact within your organization or would like to designate another person for future coordination efforts, please email me at standon@transitchicago.com with the contact's name, title, and email address. FTA and CTA will use this contact information to provide future updates about the project.

Additional information about the project is available at: transitchicago.com/RedEIS.

If you have any questions, please do not hesitate to contact me. Thank you for your participation on this project.

Sincerely,

Sonali Tandon

Project Manager

Strategic Planning and Policy

312.681.4246

standon@transitchicago.com



April 17, 2014

Mr. Steve Hamer
Office of Realty & Environmental Planning, Division of Ecosystems & Environment
Illinois Department of Natural Resources
One Natural Resources Way
Springfield, IL 62702

Re: CTA Red Line Extension (RLE) Project Environmental Review Process Update

Dear Mr. Hamer:

The Federal Transit Administration (FTA) as lead agency, in cooperation with the Chicago Transit Authority (CTA) as a joint lead agency, has been working to prepare an Environmental Impact Statement (EIS) for the proposed Red Line Extension (RLE) project. The proposed project would extend the Red Line from the existing 95th Street Terminal to the vicinity of 130th Street, subject to the availability of funding.

CTA will be hosting an open house on May 13, 2014 from 5:30 p.m. to 7:30 p.m. at Palmer Park, 201 E. 111th Street, Chicago, IL 60628 to update the community on results of the environmental analysis to date and project progress. Your agency is cordially invited to attend this open house meeting. CTA continues to receive feedback on the project and potential impacts, which will be addressed in the Draft EIS. The meeting format will be an open exchange of information between the attendees and the CTA staff. There will be no formal presentation or testimony.

CTA previously held agency and public scoping meetings in September 2009, and hosted a public open house in August 2011. Since this time, CTA has been preparing the Draft EIS based on analysis of the impacts identified for each of the project alternatives. The Draft EIS is expected to be published for public review in spring 2015. The Draft EIS will document potential benefits and impacts of the Locally Preferred Alternative. This first alternative includes three possibilities: an option running along the existing freight rail tracks of the Union Pacific Railroad (UPRR) right-of-way (ROW Option), in addition to an East Option and a West Option adjacent to the UPRR tracks. The Draft EIS will also describe other build alternatives that are under consideration, including a rail alternative along Halsted Street, and a bus rapid transit (BRT) alternative along Michigan Avenue, in addition to the No Build Alternative.

Your agency has previously agreed to be a participating agency for this project. At this time, we would like to reconfirm your involvement as a participating agency and your contact information. If you are not the right contact within your organization or would like to designate another person for future coordination efforts, please email me at standon@transitchicago.com with the contact's name, title, and email address. FTA and CTA will use this contact information to provide future updates about the project.

Additional information about the project is available at: transitchicago.com/RedEIS.

If you have any questions, please do not hesitate to contact me. Thank you for your participation on this project.

Sincerely,

Sonali Tandon

Project Manager

Strategic Planning and Policy

312.681.4246

standon@transitchicago.com



April 17, 2014

Mr. John Fortman Deputy Director, Region 1 Engineer Illinois Department of Transportation 201 W. Center Court Schaumburg, IL 60196

Re: CTA Red Line Extension (RLE) Project Environmental Review Process Update

Dear Mr. Fortman:

The Federal Transit Administration (FTA) as lead agency, in cooperation with the Chicago Transit Authority (CTA) as a joint lead agency, has been working to prepare an Environmental Impact Statement (EIS) for the proposed Red Line Extension (RLE) project. The proposed project would extend the Red Line from the existing 95th Street Terminal to the vicinity of 130th Street, subject to the availability of funding.

CTA will be hosting an open house on May 13, 2014 from 5:30 p.m. to 7:30 p.m. at Palmer Park, 201 E. 111th Street, Chicago, IL 60628 to update the community on results of the environmental analysis to date and project progress. Your agency is cordially invited to attend this open house meeting. CTA continues to receive feedback on the project and potential impacts, which will be addressed in the Draft EIS. The meeting format will be an open exchange of information between the attendees and the CTA staff. There will be no formal presentation or testimony.

CTA previously held agency and public scoping meetings in September 2009, and hosted a public open house in August 2011. Since this time, CTA has been preparing the Draft EIS based on analysis of the impacts identified for each of the project alternatives. The Draft EIS is expected to be published for public review in spring 2015. The Draft EIS will document potential benefits and impacts of the Locally Preferred Alternative. This first alternative includes three possibilities: an option running along the existing freight rail tracks of the Union Pacific Railroad (UPRR) right-of-way (ROW Option), in addition to an East Option and a West Option adjacent to the UPRR tracks. The Draft EIS will also describe other build alternatives that are under consideration, including a rail alternative along Halsted Street, and a bus rapid transit (BRT) alternative along Michigan Avenue, in addition to the No Build Alternative.

Your agency has previously agreed to be a participating agency for this project. At this time, we would like to reconfirm your involvement as a participating agency and your contact information. If you are not the right contact within your organization or would like to designate another person for future coordination efforts, please email me at standon@transitchicago.com with the contact's name, title, and email address. FTA and CTA will use this contact information to provide future updates about the project.

Additional information about the project is available at: transitchicago.com/RedEIS.

If you have any questions, please do not hesitate to contact me. Thank you for your participation on this project.

Sincerely,

Sonali Tandon

Project Manager

Strategic Planning and Policy

312.681.4246

standon@transitchicago.com



April 17, 2014

Mr. Charles Abraham
Division of Public and Intermodal Transportation
Illinois Department of Transportation
100 W. Randolph
Suite 6-600
Chicago, IL 60601

Re: CTA Red Line Extension (RLE) Project Environmental Review Process Update

Dear Mr. Abraham:

The Federal Transit Administration (FTA) as lead agency, in cooperation with the Chicago Transit Authority (CTA) as a joint lead agency, has been working to prepare an Environmental Impact Statement (EIS) for the proposed Red Line Extension (RLE) project. The proposed project would extend the Red Line from the existing 95th Street Terminal to the vicinity of 130th Street, subject to the availability of funding.

CTA will be hosting an open house on May 13, 2014 from 5:30 p.m. to 7:30 p.m. at Palmer Park, 201 E. 111th Street, Chicago, IL 60628 to update the community on results of the environmental analysis to date and project progress. Your agency is cordially invited to attend this open house meeting. CTA continues to receive feedback on the project and potential impacts, which will be addressed in the Draft EIS. The meeting format will be an open exchange of information between the attendees and the CTA staff. There will be no formal presentation or testimony.

CTA previously held agency and public scoping meetings in September 2009, and hosted a public open house in August 2011. Since this time, CTA has been preparing the Draft EIS based on analysis of the impacts identified for each of the project alternatives. The Draft EIS is expected to be published for public review in spring 2015. The Draft EIS will document potential benefits and impacts of the Locally Preferred Alternative. This first alternative includes three possibilities: an option running along the existing freight rail tracks of the Union Pacific Railroad (UPRR) right-of-way (ROW Option), in addition to an East Option and a West Option adjacent to the UPRR tracks. The Draft EIS will also describe other build alternatives that are under consideration, including a rail alternative along Halsted Street, and a bus rapid transit (BRT) alternative along Michigan Avenue, in addition to the No Build Alternative.

In developing the Draft EIS over the last year, CTA has reached out to a number of participating agencies regarding input on the impact assessment methodologies and the draft technical analyses in each agency's area of expertise. As the project moves forward and the Draft EIS is

further developed, as a participating agency, you may be asked to review and comment on sections of the document. This will be your opportunity to communicate any concerns of your agency on the adequacy of the document, the alternatives considered, the anticipated impacts and proposed mitigation.

Your agency has previously agreed to be a participating agency for this project. At this time, we would like to reconfirm your involvement as a participating agency and your contact information. If you are not the right contact within your organization or would like to designate another person for future coordination efforts, please email me at standon@transitchicago.com with the contact's name, title, and email address. FTA and CTA will use this contact information to provide future updates about the project.

Additional information about the project is available at: transitchicago.com/RedEIS.

If you have any questions, please do not hesitate to contact me. Thank you for your participation on this project.

Sincerely,

Sonali Tandon

Project Manager Strategic Planning and Policy

312.681.4246

standon@transitchicago.com



April 17, 2014

Mr. Joe Shacter
Director, Department of Public and Intermodal Transportation
Illinois Department of Transportation
100 W. Randolph
Suite 6-600
Chicago, IL 60601

Re: CTA Red Line Extension (RLE) Project Environmental Review Process Update

Dear Mr. Shacter:

The Federal Transit Administration (FTA) as lead agency, in cooperation with the Chicago Transit Authority (CTA) as a joint lead agency, has been working to prepare an Environmental Impact Statement (EIS) for the proposed Red Line Extension (RLE) project. The proposed project would extend the Red Line from the existing 95th Street Terminal to the vicinity of 130th Street, subject to the availability of funding.

CTA will be hosting an open house on May 13, 2014 from 5:30 p.m. to 7:30 p.m. at Palmer Park, 201 E. 111th Street, Chicago, IL 60628 to update the community on results of the environmental analysis to date and project progress. Your agency is cordially invited to attend this open house meeting. CTA continues to receive feedback on the project and potential impacts, which will be addressed in the Draft EIS. The meeting format will be an open exchange of information between the attendees and the CTA staff. There will be no formal presentation or testimony.

CTA previously held agency and public scoping meetings in September 2009, and hosted a public open house in August 2011. Since this time, CTA has been preparing the Draft EIS based on analysis of the impacts identified for each of the project alternatives. The Draft EIS is expected to be published for public review in spring 2015. The Draft EIS will document potential benefits and impacts of the Locally Preferred Alternative. This first alternative includes three possibilities: an option running along the existing freight rail tracks of the Union Pacific Railroad (UPRR) right-of-way (ROW Option), in addition to an East Option and a West Option adjacent to the UPRR tracks. The Draft EIS will also describe other build alternatives that are under consideration, including a rail alternative along Halsted Street, and a bus rapid transit (BRT) alternative along Michigan Avenue, in addition to the No Build Alternative.

In developing the Draft EIS over the last year, CTA has reached out to a number of participating agencies regarding input on the impact assessment methodologies and the draft technical analyses in each agency's area of expertise. As the project moves forward and the Draft EIS is

further developed, as a participating agency, you may be asked to review and comment on sections of the document. This will be your opportunity to communicate any concerns of your agency on the adequacy of the document, the alternatives considered, the anticipated impacts and proposed mitigation.

Your agency has previously agreed to be a participating agency for this project. At this time, we would like to reconfirm your involvement as a participating agency and your contact information. If you are not the right contact within your organization or would like to designate another person for future coordination efforts, please email me at standon@transitchicago.com with the contact's name, title, and email address. FTA and CTA will use this contact information to provide future updates about the project.

Additional information about the project is available at: transitchicago.com/RedEIS.

If you have any questions, please do not hesitate to contact me. Thank you for your participation on this project.

Sincerely,

Sonali Tandon

Project Manager Strategic Planning and Policy

312.681.4246

standon@transitchicago.com



April 17, 2014

Ms. John Baczek Environmental Studies Section Chief Illinois Department of Transportation 201 W. Center Court Schaumburg, IL 60196

Re: CTA Red Line Extension (RLE) Project Environmental Review Process Update

Dear Ms. Baczek:

The Federal Transit Administration (FTA) as lead agency, in cooperation with the Chicago Transit Authority (CTA) as a joint lead agency, has been working to prepare an Environmental Impact Statement (EIS) for the proposed Red Line Extension (RLE) project. The proposed project would extend the Red Line from the existing 95th Street Terminal to the vicinity of 130th Street, subject to the availability of funding.

CTA will be hosting an open house on May 13, 2014 from 5:30 p.m. to 7:30 p.m. at Palmer Park, 201 E. 111th Street, Chicago, IL 60628 to update the community on results of the environmental analysis to date and project progress. Your agency is cordially invited to attend this open house meeting. CTA continues to receive feedback on the project and potential impacts, which will be addressed in the Draft EIS. The meeting format will be an open exchange of information between the attendees and the CTA staff. There will be no formal presentation or testimony.

CTA previously held agency and public scoping meetings in September 2009, and hosted a public open house in August 2011. Since this time, CTA has been preparing the Draft EIS based on analysis of the impacts identified for each of the project alternatives. The Draft EIS is expected to be published for public review in spring 2015. The Draft EIS will document potential benefits and impacts of the Locally Preferred Alternative. This first alternative includes three possibilities: an option running along the existing freight rail tracks of the Union Pacific Railroad (UPRR) right-of-way (ROW Option), in addition to an East Option and a West Option adjacent to the UPRR tracks. The Draft EIS will also describe other build alternatives that are under consideration, including a rail alternative along Halsted Street, and a bus rapid transit (BRT) alternative along Michigan Avenue, in addition to the No Build Alternative.

Your agency has previously agreed to be a participating agency for this project. At this time, we would like to reconfirm your involvement as a participating agency and your contact information. If you are not the right contact within your organization or would like to designate another person for future coordination efforts, please email me at standon@transitchicago.com with the contact's name, title, and email address. FTA and CTA will use this contact information to provide future updates about the project.

Additional information about the project is available at: transitchicago.com/RedEIS.

If you have any questions, please do not hesitate to contact me. Thank you for your participation on this project.

Sincerely,

Sonali Tandon

Project Manager

Strategic Planning and Policy

312.681.4246

standon@transitchicago.com



April 17, 2014

Ms. Lisa Bonnett Director Illinois Environmental Protection Agency 500 Stratton Office Building Springfield, IL 62076

Re: CTA Red Line Extension (RLE) Project Environmental Review Process Update

Dear Ms. Bonnett:

The Federal Transit Administration (FTA) as lead agency, in cooperation with the Chicago Transit Authority (CTA) as a joint lead agency, has been working to prepare an Environmental Impact Statement (EIS) for the proposed Red Line Extension (RLE) project. The proposed project would extend the Red Line from the existing 95th Street Terminal to the vicinity of 130th Street, subject to the availability of funding.

CTA will be hosting an open house on May 13, 2014 from 5:30 p.m. to 7:30 p.m. at Palmer Park, 201 E. 111th Street, Chicago, IL 60628 to update the community on results of the environmental analysis to date and project progress. Your agency is cordially invited to attend this open house meeting. CTA continues to receive feedback on the project and potential impacts, which will be addressed in the Draft EIS. The meeting format will be an open exchange of information between the attendees and the CTA staff. There will be no formal presentation or testimony.

CTA previously held agency and public scoping meetings in September 2009, and hosted a public open house in August 2011. Since this time, CTA has been preparing the Draft EIS based on analysis of the impacts identified for each of the project alternatives. The Draft EIS is expected to be published for public review in spring 2015. The Draft EIS will document potential benefits and impacts of the Locally Preferred Alternative. This first alternative includes three possibilities: an option running along the existing freight rail tracks of the Union Pacific Railroad (UPRR) right-of-way (ROW Option), in addition to an East Option and a West Option adjacent to the UPRR tracks. The Draft EIS will also describe other build alternatives that are under consideration, including a rail alternative along Halsted Street, and a bus rapid transit (BRT) alternative along Michigan Avenue, in addition to the No Build Alternative.

Your agency has previously agreed to be a participating agency for this project. At this time, we would like to reconfirm your involvement as a participating agency and your contact information. If you are not the right contact within your organization or would like to designate another person for future coordination efforts, please email me at standon@transitchicago.com with the contact's name, title, and email address. FTA and CTA will use this contact information to provide future updates about the project.

Additional information about the project is available at: transitchicago.com/RedEIS.

If you have any questions, please do not hesitate to contact me. Thank you for your participation on this project.

Sincerely,

Sonali Tandon

Project Manager

Strategic Planning and Policy

312.681.4246

standon@transitchicago.com



April 17, 2014

Ms. DiAnne Schuerman Illinois Environmental Protection Agency Deputy Director's Office/MC#1, P.O. Box 19276 Springfield, IL 0

Re: CTA Red Line Extension (RLE) Project Environmental Review Process Update

Dear Ms. Schuerman:

The Federal Transit Administration (FTA) as lead agency, in cooperation with the Chicago Transit Authority (CTA) as a joint lead agency, has been working to prepare an Environmental Impact Statement (EIS) for the proposed Red Line Extension (RLE) project. The proposed project would extend the Red Line from the existing 95th Street Terminal to the vicinity of 130th Street, subject to the availability of funding.

CTA will be hosting an open house on May 13, 2014 from 5:30 p.m. to 7:30 p.m. at Palmer Park, 201 E. 111th Street, Chicago, IL 60628 to update the community on results of the environmental analysis to date and project progress. Your agency is cordially invited to attend this open house meeting. CTA continues to receive feedback on the project and potential impacts, which will be addressed in the Draft EIS. The meeting format will be an open exchange of information between the attendees and the CTA staff. There will be no formal presentation or testimony.

CTA previously held agency and public scoping meetings in September 2009, and hosted a public open house in August 2011. Since this time, CTA has been preparing the Draft EIS based on analysis of the impacts identified for each of the project alternatives. The Draft EIS is expected to be published for public review in spring 2015. The Draft EIS will document potential benefits and impacts of the Locally Preferred Alternative. This first alternative includes three possibilities: an option running along the existing freight rail tracks of the Union Pacific Railroad (UPRR) right-of-way (ROW Option), in addition to an East Option and a West Option adjacent to the UPRR tracks. The Draft EIS will also describe other build alternatives that are under consideration, including a rail alternative along Halsted Street, and a bus rapid transit (BRT) alternative along Michigan Avenue, in addition to the No Build Alternative.

In developing the Draft EIS over the last year, CTA has reached out to a number of participating agencies regarding input on the impact assessment methodologies and the draft technical analyses in each agency's area of expertise. As the project moves forward and the Draft EIS is further developed, as a participating agency, you may be asked to review and comment on sections of the document. This will be your opportunity to communicate any concerns of your

agency on the adequacy of the document, the alternatives considered, the anticipated impacts and proposed mitigation.

Your agency has previously agreed to be a participating agency for this project. At this time, we would like to reconfirm your involvement as a participating agency and your contact information. If you are not the right contact within your organization or would like to designate another person for future coordination efforts, please email me at standon@transitchicago.com with the contact's name, title, and email address. FTA and CTA will use this contact information to provide future updates about the project.

Additional information about the project is available at: transitchicago.com/RedEIS.

If you have any questions, please do not hesitate to contact me. Thank you for your participation on this project.

Sincerely,

Sonali Tandon

Smals

Project Manager

Strategic Planning and Policy

312.681.4246

standon@transitchicago.com



April 17, 2014

Mr. David Halpin Cultural Resources Manager Illinois Historic Preservation Agency #1 Old State Capitol Plaza Springfield, IL 62701

Re: CTA Red Line Extension (RLE) Project Environmental Review Process Update

Dear Mr. Halpin:

The Federal Transit Administration (FTA) as lead agency, in cooperation with the Chicago Transit Authority (CTA) as a joint lead agency, has been working to prepare an Environmental Impact Statement (EIS) for the proposed Red Line Extension (RLE) project. The proposed project would extend the Red Line from the existing 95th Street Terminal to the vicinity of 130th Street, subject to the availability of funding.

CTA will be hosting an open house on May 13, 2014 from 5:30 p.m. to 7:30 p.m. at Palmer Park, 201 E. 111th Street, Chicago, IL 60628 to update the community on results of the environmental analysis to date and project progress. Your agency is cordially invited to attend this open house meeting. CTA continues to receive feedback on the project and potential impacts, which will be addressed in the Draft EIS. The meeting format will be an open exchange of information between the attendees and the CTA staff. There will be no formal presentation or testimony.

CTA previously held agency and public scoping meetings in September 2009, and hosted a public open house in August 2011. Since this time, CTA has been preparing the Draft EIS based on analysis of the impacts identified for each of the project alternatives. The Draft EIS is expected to be published for public review in spring 2015. The Draft EIS will document potential benefits and impacts of the Locally Preferred Alternative. This first alternative includes three possibilities: an option running along the existing freight rail tracks of the Union Pacific Railroad (UPRR) right-of-way (ROW Option), in addition to an East Option and a West Option adjacent to the UPRR tracks. The Draft EIS will also describe other build alternatives that are under consideration, including a rail alternative along Halsted Street, and a bus rapid transit (BRT) alternative along Michigan Avenue, in addition to the No Build Alternative.

Your agency has previously agreed to be a participating agency for this project. At this time, we would like to reconfirm your involvement as a participating agency and your contact information. If you are not the right contact within your organization or would like to designate another person for future coordination efforts, please email me at standon@transitchicago.com with the contact's name, title, and email address. FTA and CTA will use this contact information to provide future updates about the project.

Additional information about the project is available at: transitchicago.com/RedEIS.

If you have any questions, please do not hesitate to contact me. Thank you for your participation on this project.

Sincerely,

Sonali Tandon

Project Manager

Strategic Planning and Policy

312.681.4246

standon@transitchicago.com



April 17, 2014

Ms. Anne Haacker Deputy State Historic Preservation Officer Illinois Historic Preservation Agency #1 Old State Capitol Plaza Springfield, IL 62701

Re: CTA Red Line Extension (RLE) Project Environmental Review Process Update

Dear Ms. Haacker:

The Federal Transit Administration (FTA) as lead agency, in cooperation with the Chicago Transit Authority (CTA) as a joint lead agency, has been working to prepare an Environmental Impact Statement (EIS) for the proposed Red Line Extension (RLE) project. The proposed project would extend the Red Line from the existing 95th Street Terminal to the vicinity of 130th Street, subject to the availability of funding.

CTA will be hosting an open house on May 13, 2014 from 5:30 p.m. to 7:30 p.m. at Palmer Park, 201 E. 111th Street, Chicago, IL 60628 to update the community on results of the environmental analysis to date and project progress. Your agency is cordially invited to attend this open house meeting. CTA continues to receive feedback on the project and potential impacts, which will be addressed in the Draft EIS. The meeting format will be an open exchange of information between the attendees and the CTA staff. There will be no formal presentation or testimony.

CTA previously held agency and public scoping meetings in September 2009, and hosted a public open house in August 2011. Since this time, CTA has been preparing the Draft EIS based on analysis of the impacts identified for each of the project alternatives. The Draft EIS is expected to be published for public review in spring 2015. The Draft EIS will document potential benefits and impacts of the Locally Preferred Alternative. This first alternative includes three possibilities: an option running along the existing freight rail tracks of the Union Pacific Railroad (UPRR) right-of-way (ROW Option), in addition to an East Option and a West Option adjacent to the UPRR tracks. The Draft EIS will also describe other build alternatives that are under consideration, including a rail alternative along Halsted Street, and a bus rapid transit (BRT) alternative along Michigan Avenue, in addition to the No Build Alternative.

Your agency has previously agreed to be a participating agency for this project. At this time, we would like to reconfirm your involvement as a participating agency and your contact information. If you are not the right contact within your organization or would like to designate another person for future coordination efforts, please email me at standon@transitchicago.com with the contact's name, title, and email address. FTA and CTA will use this contact information to provide future updates about the project.

Additional information about the project is available at: transitchicago.com/RedEIS.

If you have any questions, please do not hesitate to contact me. Thank you for your participation on this project.

Sincerely,

Sonali Tandon

Project Manager

Strategic Planning and Policy

312.681.4246

standon@transitchicago.com

From: Fahrenwald, Peter [mailto:FahrenwaldP@RTACHICAGO.ORG]

Sent: Wednesday, April 23, 2014 11:06 AM

To: Tandon, Sonali

Subject: Red Line Extension Project Environmental Review Process

Sonali – thanks for your letter of April 17, 2014. Yes, RTA would like to continue to be a participating agency, and we appreciate the opportunity.

Regards, Peter

Peter Fahrenwald

Manager, Regional and Corridor Planning
Regional Transportation Authority • 175 W. Jackson Blvd • Suite 1650 • Chicago, IL 60604-2705
312-913-3247 • fahrenwaldp@rtachicago.org

Securely send me files

From: Hernandez, Nancy [mailto:nancy.hernandez@chicagoparkdistrict.com]

Sent: Monday, April 21, 2014 12:51 PM

To: Tandon, Sonali

Subject: Revised Contact Information

Hi there,

The new contacts for the Chicago Park District are:

Rob Rejman
Director of Capital, Planning and Facilities

Doreen O'Donnell Research and Planning Manager Department of Planning and Development

Nancy J. Hernandez Staff Assistant to: Gia Biagi, Chief of Staff Steve Lux, Chief Financial Officer Chicago Park District Commissioners

CHICAGO PARK DISTRICT

541 N. Fairbanks Ct. | Chicago, IL 60611 (312) 742-4743 | fax (312) 742-6098 Nancy.hernandez@chicagoparkdistrict.com



THIS COMMUNICATION MAY CONTAIN CONFIDENTIAL AND/OR OTHERWISE

PROPRIETARY MATERIAL and is thus for use only by the intended recipient. If you received this in error, please contact the sender and delete the e-mail and its attachments from all computers.

May 21, 2014

Ms. Sonali Tandon Project Manager Strategic Planning and Policy Chicago Transit Authority 567 W. Lake Street Chicago, IL 60661

Dear Ms. Tandon:

Thank you for your letter to the Illinois Department of Transportation (Department) regarding the Chicago Transit Authority's (CTA's) Red Line Extension.

The Department would like to confirm our involvement as a participating agency in this project. We look forward to working with the CTA in the development of this project and we ask that any reports or other documents that require Department review be sent to our Bureau of Programming with an attention to John Baczek, Project and Environmental Studies Section Chief.

If you have any questions or need additional information, please contact me or John Baczek, Project and Environmental Studies Section Chief, at (847) 705-4104.

Very truly yours,

John Fortmann, P.E.

Deputy Director of Highways

Region One Engineer

cc: Reginald Arkell - Federal Transit Authority

From: McKay, Christopher [mailto:Christopher.McKay@tsa.dhs.gov]

Sent: Thursday, May 01, 2014 1:57 PM

To: reginald.arkell@dot.gov

Cc: Tandon, Sonali; Mitchell, Cindy; 'Chris McKay' (christopher.mckay@dhs.gov)

Subject: Red Line Extension Project

Dear Mr. Arkell,

On April 17, 2014, we received a letter from the Regional Administrator, Federal Transit Administration, inviting the Transportation Security Administration (TSA) to attend an open house on May 13, 2014 to receive an update on results of the environmental analysis to date and progress in regards to the red line extension project.

TSA will not be able to participate in this open house, however, we do maintain a compelling interest in all areas related to security and security related risk reduction activities in the design, development, construction and eventual operation of the project. I will serve as your point-of-contact and appreciate the opportunity to partner with you going forward.

Sincerely yours, Chris

Christopher T. McKay

Industry Engagement Manager Mass Transit and Passenger Rail Transportation Security Administration

Office: 571-227-2160 Cell: 202-253-5029 From: McQuillen, Deirdre [mailto:Deirdre.McQuillen@Illinois.gov]

Sent: Wednesday, April 23, 2014 9:41 AM

To: Tandon, Sonali

Subject: Illinois EPA contact

DiAnne Schuerman is no longer with the Agency. I now coordinate the review and Agency's response to these requests, if you could please update your files.

If you need anything else please let me know.

Thank you.

Deirdre McQuillen Illinois EPA/Illinois Partners for Clean Air Outreach/Sponsorship Coordinator

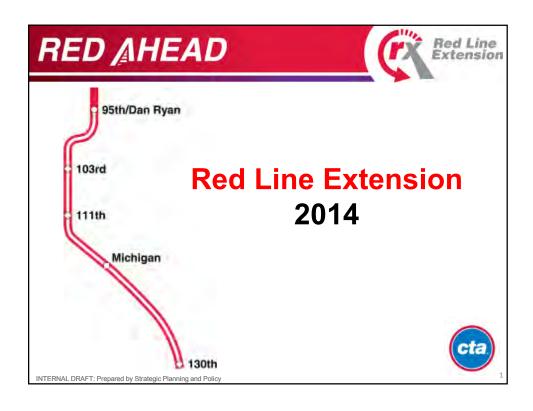
phone: 217-558-0073 fax: 217-785-8346

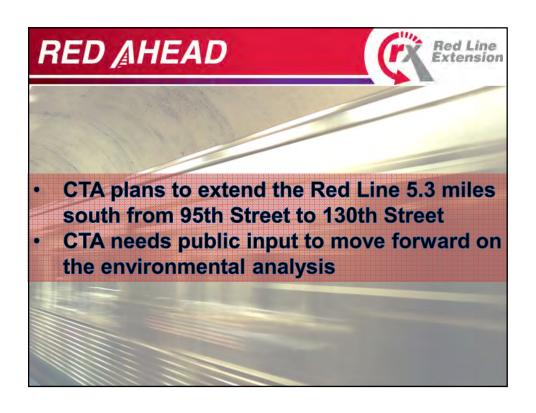




Appendix D Community Group Meeting Materials and Meeting Notes









RLE and the Red Ahead Program



Red Ahead is a comprehensive initiative for maintaining, modernizing, and expanding Chicago's most traveled rail line.

- Red Line Extension (RLE)
- Red North Station Interim Improvements (completed 2012)
- Red Line South (Dan Ryan) Reconstruction Project (completed 2013)
- Wilson Station Reconstruction Project (starting 2014)
- 95th Street Terminal Improvement Project (starting 2014)
- Red Purple Modernization (RPM)



INTERNAL DRAFT: Prepared by Strategic Planning and Policy

RED AHEAD **Red Line** Extension ine Extension (RLE) Pursuing Core Capacity federal funds Core Capacity projects are intended to jects expand rail service ncrease capacity of existing rail lines within he current transit footprint, therefore entail a in area that is not within the current transit footprint, therefore entail a relatively longer environmental and relatively shorter environmental and planning planning process CTA must compete with other New PM is the first and only Core Capacity Starts projects from across the country that are already in line for funding ject in the FTA's Project Development phase and is recommended for funding in the proposed FY2015 federal budget Multiple alternatives and their impacts are being evaluated Phase One includes two main projects and a single alternative is proposed for each of



Project Overview

- The end of the line for the CTA's Red Line South is currently the 95th/Dan Ryan Terminal.
- Later this year construction will begin on the 95th Street Terminal Improvement Project, which will expand and greatly improve the 95th/Dan Ryan Terminal.
- With the estimated \$2.3B Red Line Extension (RLE) Project, CTA is proposing to extend service from south of 95th/Dan Ryan Terminal to the vicinity of 130th Street.





INTERNAL DRAFT: Prepared by Strategic Planning and Policy

RED AHEAD



Project History and Public Involvement

Alternatives Analysis (2006-2009)

- Project alternatives were presented at six public meetings
- Locally Preferred Alternative adopted by the CTA Board in 2009

Environmental Scoping (2009)

 Community members and public agencies assessed the range of project actions, alternatives and potential environmental impacts

Early Technical Work & Open House (2011)

Draft Environmental Impact Statement (2012 – present)

- Under preparation by CTA and the Federal Transit Administration (FTA)
- Public feedback on the preliminary impact of the alternatives is necessary to complete the Draft EIS







INTERNAL DRAFT: Prepared by Strategic Planning and Policy





Community & Economic Development Benefits

- Increased transit access to affordable housing
- Encourages community investment and economic development
- Direct construction jobs created
 Estimate: 2,600 4,100
- · Increased access to jobs

Newly accessible jobs within an hour commute of the proposed 111th Street station would increase by 56% (CMAP, 2012)





INTERNAL DRAFT: Prepared by Strategic Planning and Policy



Environmental Impact Statement (EIS)

To acquire future federal funding, an EIS study is required by the National Environmental Policy Act (NEPA)

The EIS allows the public to fully understand the potential environmental impacts and provide input before final decisions are made

The EIS includes:

- · A description and comparison of alternatives
- An explanation of the existing environmental setting
- An analysis of potential positive and negative environmental impacts of construction and operation of each alternative
- Proposed mitigation measures to reduce or eliminate potential negative impacts

INTERNAL DRAFT: Prepared by Strategic Planning and Policy

RED AHEAD Red Line Extension **Project Alternatives** Union Pacific Railroad (UPRR) Rail **Alternative East Option** Right-of-Way (ROW) Option **West Option** Halsted Rail Alternative Bus Rapid Transit (BRT) Alternative No Build Alternative Based on the environmental analysis and public feedback during the Draft EIS process, a single alternative will be designated in the Final EIS INTERNAL DRAFT: Prepared by Strategic Planning and Policy

RED AHEAD Red Line Extension **UPRR Rail Alternative** UPRIX Rail AE. - ROW Option UPRIX Rail AE. - East Option UPRIX Rail AE. - West Option Common UPRIX Attenuative Common Rail Alternative Proposed Rail Yairs Chicago Transit Board Adopted Alternative 5.3-mile extension along the UPRR tracks Proposed Rail Station Existing CTA Res Line Three options **East Option** ROW Option (contingent upon the relocation of UPRR, significant cost and delay TBD) West Option Four stations (103rd, 111th, Michigan, 130th) Park & ride facilities (up to 3,700 total parking Bus facilities Elevated structure from 95th Street Terminal to 119th Street, then at-grade (ground level) tracks from 119th Street to 130th Street 120th Street Yard and Shop

INTERNAL DRAFT: Prepared by Strategic Planning and Policy

Wetlands

Historic properties

INTERNAL DRAFT: Prepared by Strategic Planning and Policy

Anticipated Project Impacts Feedback required from the public on: Parks Property displacements Visual Noise Community character



Parks

Parklands Affected by UPRR Rail Alternative Options					
Parkland	East Option	ROW Option	West Option		
Wendell Smith Park	0.4 acres	0.2 acres	0.2 acres		
Fernwood Parkway	-	-	1.9 acres		
Block Park	0.8 acres	-	-		
Total	1.2 acres	0.2 acres	2.1 acres		



Coordination with Chicago Park District is ongoing to identify mitigation including improvements to other parklands or replacement nearby if there are any displacements



INTERNAL DRAFT: Prepared by Strategic Planning and Policy

RED AHEAD



Property Displacements

Construction of the project would require the acquisition of private property

Potential Permanent Displacements by Alternative							
	UPRR						
	East Option	ROW Option	West Option	Halsted	BRT		
Affected Parcels without Building Displacements	149	112	144	72	49		
Affected Parcels with Building Displacements	110	22	51	38	3		
(Residential Building Displacements)	(95)	(17)	(30)	(17)	(1)		
Total Affected Parcels	259	134	195	110	52		

Impacts presented are

- based on Conceptual Engineering and represent maximum impacts on all alternatives
 for the purposes of comparing alternatives and will be confirmed in the Final EIS following more detailed
- for the purposes of comparing alternatives and will be confirmed in the Final EIS following more detaile conceptual design of the single NEPA preferred alternative

cta

INTERNAL DRAFT: Prepared by Strategic Planning and Policy



Property Displacements

All major transit construction projects have impacts:

- The Brown Line Expansion had 40 building displacements
- The RPM project (Phase 1) may displace 19 buildings

Mitigation Strategies

Property owners would be paid not less than fair market value for their land and buildings and may be eligible for compensation equal to the original purchase price of the property. They would also be assisted in relocating their businesses or dwellings, per the Federal Uniform Act on relocation assistance and property acquisition.

When a single option is chosen, CTA will work with the community and property owners (including the UPRR) to minimize property impacts.



INTERNAL DRAFT: Prepared by Strategic Planning and Policy





Visualizations

UPRR Rail Alternative

Note that appearance of project elements (such as parking structures beams, columns, etc.) in visualizations is intended to show scale of project elements. Actual construction appearance may differ based on design decisions for colors, textures, finishes, and choice of specific design features.



UPRR West Option



UPRR East Option



103rd Street Station

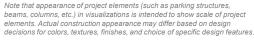






Visualizations

Halsted Rail Alternative













INTERNAL DRAFT: Prepared by Strategic Planning and Policy

RED AHEAD

Red Line Extension

Visual Impacts

Mitigation Strategies

- Provide new landscaping or other urban design amenities
- New structures would reflect the character of neighborhoods or communities to the extent feasible
- Careful placement of exterior lighting adjacent to residential communities
- Construction best management practices including maintaining vegetation and debrisfree construction areas



INTERNAL DRAFT: Prepared by Strategic Planning and Policy



Noise

Mitigation Strategies

- Continuous welded rail Fewer joints mean a smoother and quieter ride
- Closed deck structure Limits noise beneath the elevated tracks
- Noise barriers Absorb railway noise



Jointed versus Welded Rail



Open versus Closed Deck



Noise Barriers

Moderate noise impacts would remain along the Halsted Rail Alternative after mitigation. NTERNAL DRAFT: Prepared by Strategic Planning and Policy

RED AHEAD



Temporary Construction Impacts

Mitigation Strategies

- Notices of noise-generating activities would be posted
- Road closures would be announced
- Special advertising for affected businesses
- Limited idling of construction vehicles
- Alternative parking provisions





INTERNAL DRAFT: Prepared by Strategic Planning and Policy



Where Minimal Impacts Would Occur

- · Land use
- Safety & security
- Environmental justice
- Energy
- Transportation

- · Water resources
- Biological resources
- · Hazardous materials
- Air quality



INTERNAL DRAFT: Prepared by Strategic Planning and Policy

RED AHEAD



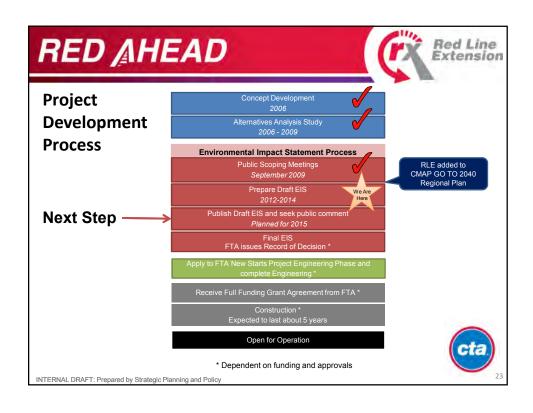
Project Funding

- CTA will pursue a wide range of local, state and federal (New Starts) sources with the help and support of the community.
- The New Starts process is very competitive and funds are limited.



INTERNAL DRAFT: Prepared by Strategic Planning and Policy

11





Meeting Notes

Date: Tuesday, April 29, 2014

Meeting: CTA with Chicago Neighborhood Initiatives and Greater Roseland Chamber of

Commerce

Meeting Purpose: CTA to share RLE Project updates

Present:

Andrea D. Reed, Greater Roseland Chamber of Commerce Anthony Beckham, Office of Congresswoman Robin Kelly Jason Swan, Chicago Neighborhood Initiatives David Doig, Chicago Neighborhood Initiatives Carole Morey, Chicago Transit Authority Gerald Nichols, Chicago Transit Authority Sonali Tandon, Chicago Transit Authority Melissa Williams (note taker), CWC Transit Group

Time: 10:03 am to 10:52 am

Location: Chicago Neighborhood Initiatives, 1000 E. 111th St., Chicago, IL

Presentation Highlights

CTA staff delivered a presentation about the proposed Red Line Extension (RLE) Project that would extend the Red Line from the existing 95th Street Terminal to the vicinity of 130th Street. Representatives from the CTA discussed:

Project Overview and Benefits

The RLE Project would mean a better served far south side, by providing direct CTA rail service and reducing commute times from the project area. The project would include four new stations, a new rail yard, and bus and parking facilities at all stations. The project would encourage economic development and benefit the community by adding construction jobs and increasing access to jobs.

CTA is preparing an Environmental Impact Statement (EIS)

CTA has been evaluating the project alternatives and is preparing a Draft EIS, which will analyze the potential positive and negative environmental impacts of construction and operation of each alternative and will propose mitigation measures to minimize potential negative impacts.

• RLE Project Alternatives and Potential Impacts

CTA is evaluating three options for the Locally Preferred Alternative along the Union Pacific Railroad (UPRR) tracks including an option within the existing freight right-of-way (ROW Option), an East Option, and a West Option. CTA is also evaluating a rail alternative along Halsted Street, a bus rapid transit (BRT) alternative along Michigan Avenue, and the No Build Alternative. Potential project impacts include impacts to parks, property displacements, visual impacts, noise impacts, community character, wetlands, and historic properties.

Funding and Next Steps

The CTA will pursue a wide range of local, state and federal (New Starts) sources with the help and support of the community. Once the CTA completes the Draft EIS, a public hearing will be held to share the findings of the Draft EIS.

Questions and Comments from Meeting Participants

- Anthony Beckham: An article in the Chicago Sun-Times stated that CTA will receive \$2B in funding for this project. How accurate is that statement?
 Carole Morey: The cost of the project has been estimated at approximately \$2.3B. The cost depends on the actual route that will be selected. That estimate is based on the Locally Preferred Alternative which is the UPRR Rail Alternative.
- Anthony Beckham: Will CTA seek funds from the TIGER grant?
 Carole Morey: In order for CTA to become eligible for a full funding grant agreement from Federal Transit Administration (FTA), the NEPA process and preliminary engineering have to be completed and local funding has to be committed.
- Jason Swan: Regarding the UPRR Alternative, it appears that the only viable route is the West Option? Is it possible to acquire part of a particular alternative? Carole Morey: No, a specific option will have to be selected.
- David Doig: What are the alternative options?
 Carole Morey: The four alternatives are UPRR Rail Alternative, Halsted Rail Alternative, BRT Alternative, and No Build Alternative.
- David Doig: What main streets are near the East Option?
 Sonali Tandon: The East Option is between Wentworth and the Union Pacific railroad.
- Anthony Beckham: With the line coming from the 130th Street area, has there been any communication with the Altgeld Gardens community?
 Gerald Nichols: Yes, a meeting was held with the community group. Another meeting is scheduled for the near future.

- Jason Swan: Will there be employment opportunities for the community during construction phase? One issue that will be posed is that most of the jobs are union. The people from the area are not part of the union.
 Gerald Nichols: Yes. CTA will make sure that jobs are available to those in the community as it did for the Red Line South project. It is important for the community to be involved with the process because these concerns can be expressed to the unions.
- Anthony Beckham: What other community groups have been engaged in this process?
 Gerald Nichols: Developing Communities Project has been involved. CTA will be
 - Gerald Nichols: Developing Communities Project has been involved. CTA will be meeting with the group tomorrow.
- Jason Swan: What church organizations if any have been engaged in this process?
 Gerald Nichols: CTA is working on engaging the various community churches. It is CTA's understanding that Developing Communities Project has over 130 churches within its organization.
- Jason Swan: What is the project construction process? Will the City be the general contractor and have subcontractors bidding on the various scopes?
 Gerald Nichols: No. There will be a bidding process to select the general contractor. The project bidding process will be similar to that of the Red Line South project.
- Anthony Beckham: What is the target date for construction?
 Carole Morey: It is a challenge to put a date in place because there are other items that have to be completed before securing a funding grant agreement from FTA.

Jason Swan and Anthony Beckham: CTA should have renderings for all alternative routes displaying before and after visuals. The drawings should also show bus routes and current and potential businesses.

Jason Swan: CNI is available to help galvanize community support. It has extensive involvement with the community in building of the local Walmart in the Pullman community.

Follow Up

CTA will keep communication lines open and consider issues discussed during this meeting in the upcoming Draft EIS.

CTA RED LINE EXTENSION 04.29.2014 1000 E 111 th Street, CHICAGO

HAME	ORGANIZATION	SIGN
Sonali Tandon	· · · · · · · · · · · · · · · · · · ·	voorali
Andrea D. Ree	d Greater Koseland	0
(113) 185-4000	chamber of Commerce	Indiend Red
Im I	greeworking a la	Nahoo. com
Melissa Williams	Com Tirinal	Refesso Williams
1 11 - 11	1 1100	1
Harthony Beckha	on long. Kelly Office	Ho
U	V	
JASON SWAN	CHICAGO NEIGHBORHOOD	John.
	INTITATIVES	
David Dol	is cat	2/2
		(



Meeting Notes

Date: Wednesday, April 30, 2014

Meeting: CTA with Developing Communities Projects (DCP)

Meeting Purpose: CTA to share RLE Project updates

Present:

Renett Arrington, I Have A Voice Phyllis Johnson, 95th St. POD Godfrey Lawson, Roseland Chamber of Commerce Lillie Muhammad, Medical POD Fred Jackson, 130th POD Rev. Paul Brown, 103rd POD Rev. J. Leon Thorn, 95th St. POD Michael LaFargue, West Chesterfield Community Association (WCCA) Mariann McGill, TCA Health Inc. Cherneecia Muhammad, 95th St. POD Tiffany D. Hightower, DCP Katherine Thornton, DCP Deborah L. Truss, DCP Rev. Rayford Grady, DCP Michael McLaughlin, Chicago Transit Authority Gerald Nichols, Chicago Transit Authority Sonali Tandon, Chicago Transit Authority Melissa Williams (note taker), CWC Transit Group

Time: 11:23 am to 1:32 pm

Location: Developing Communities Project, 212 E. 95th Street, Chicago, IL

Presentation Highlights

CTA staff delivered a presentation about the proposed Red Line Extension (RLE) Project that would extend the Red Line from the existing 95th Street Terminal to the vicinity of 130th Street. Representatives from the CTA discussed:

Project Overview and Benefits

The RLE Project would mean a better served far south side, by providing direct CTA rail service and reducing commute times from the project area. The project would include four new stations, a new rail yard, and bus and parking facilities at

all stations. The project would encourage economic development and benefit the community by adding construction jobs and increasing access to jobs.

CTA is preparing an Environmental Impact Statement (EIS)

CTA has been evaluating the project alternatives and is preparing a Draft EIS, which will analyze the potential positive and negative environmental impacts of construction and operation of each alternative and will propose mitigation measures to minimize potential negative impacts.

• RLE Project Alternatives and Potential Impacts

CTA is evaluating three options for the Locally Preferred Alternative along the Union Pacific Railroad (UPRR) tracks including an option within the existing freight right-of-way (ROW Option), an East Option, and a West Option. CTA is also evaluating a rail alternative along Halsted Street, a bus rapid transit (BRT) alternative along Michigan Avenue, and the No Build Alternative. Potential project impacts include impacts to parks, property displacements, visual impacts, noise impacts, community character, wetlands, and historic properties.

Funding and Next Steps

The CTA will pursue a wide range of local, state and federal (New Starts) sources with the help and support of the community. Once the CTA completes the EIS, a public hearing will be held to share the findings of the EIS.

Questions and Comments from Developing Communities Project (DCP)

- Rev. J. Leon Thorn: Where will the proposed rail yard will be located? Michael McLaughlin: The yard and maintenance facility will be located at the south end around 120th Street to 127th Street. It is not a residential area and currently has industrial, railroad, and MWRD properties.
- Phyllis Johnson: What is CMAP? What is the website address?
 Michael McLaughlin: CMAP is the acronym for the Chicago Metropolitan Agency for Planning (CMAP). In short, the agency integrates planning and land use for the seven counties. The website is www.cmap.illinois.gov
 Sonali Tandon: RLE is the only fiscally constrained extension project in the CMAP 2040 regional plan.
- Rev. Paul Brown: Is there a time limit on the completion and submission of the EIS? What is CTA's estimated timeframe?

Michael McLaughlin: Once CTA enters into the Project Development stage by submitting a letter to FTA, it has two years to complete the EIS. As of now, there is no time limit because the letter has not been submitted to FTA; the Draft EIS has to be completed first. The estimated timeframe is about 3 years to complete the Draft and Final EIS.

Sonali Tandon: CTA plans to publish the Draft EIS next year. It typically takes 2 years to complete the final EIS with preliminary engineering.

 Rev. Paul Brown: This project can not move forward until 3 to 5 years from now because the EIS has to be completed?

Michael McLaughlin: CTA is working to complete the Draft EIS and has biweekly coordination calls with Federal Transit Administration (FTA) on the project. EIS is FTA's document and requires coordinating with them. Once the environmental work and preliminary engineering (which involves 30% design) is finished, the Final EIS can be completed.

 Phyllis Johnson: Why does 30% of design have to be completed in order to create the document?

Michael McLaughlin: You need to complete about 30% design to complete the Final EIS as some of the information is needed for the Final EIS.

- Lillie Muhammad: Please clarify the purpose of this meeting.
 Michael McLaughlin: The purpose of this meeting is two-fold. First, CTA wants to inform the group of items that will be discussed at the public meeting. Secondly, information and feedback from these types of meetings help inform the EIS. CTA has met and will meet with other groups to get feedback.
- Michael LaFargue: Is money available and budgeted for costs related to the 30% design phase and the creation of the EIS?
 Deborah L. Truss: Is this cost separate from the estimated project cost of \$2.3B? Michael McLaughlin: The \$2.3B is inclusive of soft costs that include engineering and consultant costs. A budget is being put in place for the extensive cost relative to the preliminary engineering. CTA will seek funding for this process. Sonali Tandon: There is prior funding available that will be used for costs associated with drafting the EIS which is planned to be published next year.
- Deborah L. Truss: Is this project shown on CTA's budget?
 Michael McLaughlin: DCP has raised this concern previously. The budget writers are taking it into consideration. As of today, the budget does not show projects that are in the planning process. That does not mean that the budget structure cannot be changed.

Rev. Paul Brown: Please understand our concern. If these items are not shown, there is a great possibility that this project will be lost over the time period it will take to complete the EIS. The community feels that this project has been set aside while other projects in other communities are constantly being reported on in the newspapers as being completed. If this project is shown as a line item in the budget, it will not get lost. The community does not want to wait another 50 years before this project is done.

Deborah L. Truss: CTA will display good faith if the project is shown as a line item even if the amount is \$0.

Fred Jackson: The project is not as transparent as it should be. The project should be shown as a line item in the budget.

 Deborah L. Truss: Will the Metra - South Shore or Metra Electric tracks be used for the extension?

Michael McLaughlin: The Metra tracks will not be used but will be near the RLE tracks. CTA trains are different from those of Metra.

- Lillie Muhammad: What parks would be affected? With the replacement of parks, has there been consideration as to where they will be relocated? Michael McLaughlin: Wendell Smith Park, Fernwood Parkway, and Block Park would be affected depending on the alternative and option selected. Parks could be replaced if there are vacant parcels. The West Option will affect Fernwood Parkway and the East Option would impact Wendell Smith Park and Block Park. Sonali Tandon: A park would be replaced only if the entire park is affected. If only a small portion would be affected, other mitigation methods will be considered.
- Rev. Paul Brown: Residents are concerned about displacements and how displacements would affect them as property owners, residents, and those who are leasing. Is there a process in place that assesses fair value and assist them with moving to an area that is conducive to their living?
 Michael McLaughlin: When the NEPA preferred alternative route has been chosen and the affected parcels have been identified, property owners, renters, and business owners will be assisted in relocating. The Federal Uniform Relocation Act will be followed. If the property value has decreased, the fair value or purchase price could be granted.
- Godfrey Lawson: Will future potential property value such as the Obama Library or the Chicago port system in the Altgeld Gardens area be factored into assessing property values relative to eminent domain?
 Rev. Paul Brown: Will the mitigation strategies, relocation process, and means of assessing fair value be itemized in the Draft EIS?
 Michael McLaughlin: The Federal Uniform Relocation Act has to be followed for assessing fair value. This information is not included in the Draft EIS. Pamphlets will be made available at the public meeting regarding the Federal Uniform Relocation Act.

Mike Lafarge: Land development and business development coordinators should look into the Uniform Act and do research because there is such a concern for those who are upside down with their mortgage. Also, a challenge has been posed to home owners who have paid their house off 10 to 20 year ago and now would have to relocate to something comparable.

 Deborah L. Truss: Are there drawings available that show the proposed alternative routes with enough detail to display elevations and properties that would be affected?

Michael McLaughlin: Additional information, maps and visuals will be displayed during the public meeting

 Rev. Paul Brown: How will the public meeting be set up? Will information be gathered through a survey where tabulations can be made? Will there be mailings?

Sonali Tandon: There will be no mailings. Information similar to what is being presented today but with more detail will be available at the public meeting. CTA staff will be available to answer specific questions and talk one-on-one. Additional maps and visuals will be available.

Deborah L Truss: The PODS which are part of DCP should be the focus group for this project. The group should review the maps prior to being made available to the public. The PODS/DCP can help better prepare CTA for a town hall forum.

- Lillie Muhammad: Has a strategy been put into place as to how the public will be addressed? Especially those who are affected by this transformation.
 Michael McLaughlin: Feedback is welcome as the strategy is being formulated.
 Once the NEPA preferred alternative route is chosen, the affected parcels will be identified. Notification will then be released to affected persons. Relocation options and rights will be explained.
- Rev. Paul Brown: Will the community have input in choosing the alternative route? What method has been put in place to evaluate the community's opinions?

Sonali Tandon: There will be comment cards at the open houses on which community can provide their feedback on alternatives. Results are documented and will be included in the EIS. Once the Draft EIS is published, there will be a formal hearing. A court reporter will be present at that hearing to record public comments. The route will be chosen based on public feedback and technical environmental analysis.

Michael LaFargue: A real survey is a cost but can be beneficial. A questionnaire type of survey that can be documented needs to be done and analyzed by a real statistician.

- Rev. J. Leon Thorn: Has the Halsted Street Route been eliminated?

 Michael McLaughlin: The statement was misconstrued. The Halsted route has not been eliminated. The board chose the UPRR Rail Alternative as a Locally Preferred Alternative based on public opinion from 2006.
- Rev. J. Leon Thorn: What is the durability of the system? The community does
 not want a system that has to be replaced every 20 years.
 Michael McLaughlin: There are maintenance measures that are put into place so
 that the structure would not have to be replaced in a short period of time.
- Deborah L Truss: Is there a benchmark system similar to Chicago's that is used to determine the longevity of this type of structure?
 Michael McLaughlin: Philadelphia, Boston, and New York are similar in the category of wear and tear in usage.

- Tiffany D. Hightower: Is there a budget for maintenance and upgrades?
 Michael McLaughlin: FTA requires a budget for projected maintenance and
 upgrades in the financial analysis. FTA must be confident in CTA maintaining the
 structure. FTA considers this type of project as an investment and do not want to
 waste federal dollars.
- Rev. J. Leon Thorn: What is the estimated number of people that will be serviced?

Michael McLaughlin: That information is being gathered and will be provided at the public meeting.

- Deborah L Truss: Will the Project Development Process and Next Steps slides be placed on CTA's website?
 - Sonali Tandon: This information will be placed on the website after the public meeting.
- Fred Jackson: When will the plan be put in place?
 Michael McLaughlin: It all depends on the local funding. This group's assistance is needed in securing the local match. Once funding is in place, the sooner the project will begin.
- Rev. Paul Brown: The local PODS are being tapped into by the county commissioner, aldermen, congressmen, and state senators regarding local community projects. The more CTA communicates with these groups, the more information can be relayed to officials.

Michael McLaughlin: On April 17th, public officials were briefed about the project. There are more meetings scheduled in the future. CTA will continue communication regarding the project and its efforts.

- Phyllis Johnson: What is the process in determining historic properties and community characteristics?
 - Michael McLaughlin: Properties that are eligible to be listed on the National Register of Historic Places are deemed historic properties. Community characteristics are addressed by the composition of homes and businesses in the area.
- Phyllis Johnson: What consideration is taken from the Department of Planning regarding building and developing areas around the alternate routes?
 Michael McLaughlin: It is a challenge considering options for building and developing areas when the NEPA preferred alternative route has not been chosen.
- Rev. J. Leon Thorn: Have Park and Ride facilities been addressed?

 Michael McLaughlin: All four proposed stations will have park and ride facilities with up to 3,700 total parking spaces. The public will decide if they want them.

• Rev. Paul Brown: The community feels as if there is no sense of urgency with the RLE but other lines are coming up in other communities.

Michael McLaughlin: Previous projects that have been completed did not require an EIS.

Sonali Tandon: This is the first EIS that CTA is preparing.

- Deborah L Truss: Has FTA given CTA a timeline to finish the EIS? How will businesses be assessed through eminent domain? Especially, strip malls. Michael McLaughlin: CTA will work with the businesses in helping them find a suitable relocation. CTA will also work with the City of Chicago Planning Department for relocation of any strip malls.
- Tiffany D. Hightower: DCP will support CTA in its efforts if it provides clarity, transparency, and integrity throughout the process. DCP is requesting:
 - 1. Hardcopy of the report that has all of the public comments
 - 2. FAQ from CTA regarding this project
 - 3. Updated timeline which may include "contingent upon funding"
 - 4. A comparison document of completed projects in Chicago which lists things that are needed to get the project completed
 - 5. A comparison of other mega projects in the USA noting timelines and requirements

Deborah L Truss: CTA should use the HUD HOME Investment Partnerships Program FAQ as a guideline for creating its own FAQ.

Michael McLaughlin: DCP should submit a listing of all of its meetings to CTA.

Follow Up

CTA will keep communication lines open and consider issues discussed during this meeting in the upcoming Draft EIS.

Red Line Extension Draft EIS

CTA – DCP Meeting DCP headquarters - 212 E 95th St. April 30, 2014 at 10AM

Sign-In Sheet

Name	Organization	Signature
SONALI TANDON	CTA	Sarali.
Kenett Arringtur	I HAVE A	VOICENET Les This
Phyllu John	O AN	POD PULL
GOOFREX LAWS	SU ROSEMOCK	C.c Josh Klay
Melissa Williams	TDM/TRING	1 Thefisser Williams
Cillie Muhammas	1 Medical to) fallie/Uprohypiac
tred JACKSON	0 130+1 POR	Theol Clackson
KEY PAUL BROWN	103 ROST POI) few form
New . J. Leon Thor	A St. James 95	that Too Jam Shown
Mahal Enstrage	WCCA	Muhaf Ehatanger
Marigun MEGIN	TCA Healh	- Mucgilletca bealthour
Cherneeria Mynam	nad astasb. Do	D
Tuffany D. Hypto	We DOP, The	. 1855
Katherine Thornton	DCP Daniel BLED	Harris
DEBORAH L. TRUS	SS BUSI DEVELOPMENT	evicer MGA DK truss
Her. Hayto & Grad	DOP- Pres.	Alesta le Cours
Gerald Nicho		
Michael Mclany	thein CTA	
×		



Meeting Notes

Date: Tuesday, May 6, 2014

Meeting: CTA with Golden Gate Homeowners Association, People for Community

Recovery, and Altgeld Local Advisory Council

Meeting Purpose: CTA to share RLE Project updates

Present:

Gwenda Hoskins, People for Community Recovery
Georgia Curtis, People for Community Recovery
Marguerite Jacobs, People for Community Recovery
Naomi Allen, Altgeld Local Advisory Council
Sharon Davis, Altgeld Local Advisory Council
Doris Martin, Golden Gate Homeowners Association
Cheryl Johnson, People for Community Recovery
Deloris Lucas, Golden Gate Homeowners Association
Regina Scott
Christian Strachan, People for Community Recovery
Kevin O'Malley, Chicago Transit Authority
Gerald Nichols, Chicago Transit Authority
Sonali Tandon, Chicago Transit Authority
Melissa Williams (note taker), CWC Transit Group

Time: 12:41 pm to 1:50 pm

Location: Chicago Youth Center, 951 East 132nd Place, Chicago, IL

Presentation Highlights

CTA staff delivered a presentation about the proposed Red Line Extension (RLE) Project that would extend the Red Line from the existing 95th Street Terminal to the vicinity of 130th Street. Representatives from the CTA discussed:

Project Overview and Benefits

The RLE Project would mean a better served far south side, by providing direct CTA rail service and reducing commute times from the project area. The project would include four new stations, a new rail yard, and bus and parking facilities at all stations. The project would encourage economic development and benefit the community by adding construction jobs and increasing access to jobs.

• CTA is preparing an Environmental Impact Statement (EIS)

CTA has been evaluating the project alternatives and is preparing a Draft EIS, which will analyze the potential positive and negative environmental impacts of construction and operation of each alternative and will propose mitigation measures to minimize potential negative impacts.

• RLE Project Alternatives and Potential Impacts

CTA is evaluating three options for the Locally Preferred Alternative along the Union Pacific Railroad (UPRR) tracks including an option within the existing freight right-of-way (ROW Option), an East Option, and a West Option. CTA is also evaluating a rail alternative along Halsted Street, a Bus Rapid Transit (BRT) Alternative along Michigan Avenue, and the No Build Alternative. Potential project impacts include impacts to parks, property displacements, visual impacts, noise impacts, community character, wetlands, and historic properties.

Funding and Next Steps

The CTA will pursue a wide range of local, state and federal (New Starts) sources with the help and support of the community. Once the CTA completes the Draft EIS, a public hearing will be held to share the findings of the Draft EIS.

Questions and Comments from Meeting Participants

 Deloris Lucas: What are the names of the streets associated with the 130th Street Station options?

Sonali Tandon: South Station Option - Ellis Avenue; West Station Option - MWRD property.

Doris Martin: It would be best if the station could be placed in a location where bus routes wouldn't be disturbed, preferably on the side of Altgeld Gardens.

 Marguerite Jacobs: Have any of the alternatives changed since previous discussions?

Sonali Tandon: No, the alternative routes are the same.

Marguerite Jacobs: What is the low cost alternative?

Sonali Tandon: The Bus Rapid Transit Alternative is the low cost alternative.

- Georgia Curtis: What parks would be affected if the West Option is selected? Sonali Tandon: Fernwood Parkway and Wendell Smith Park would be affected. Only the jogging area of Wendell Smith Park would be affected.
- Deloris Curtis: Where are the affected parks located?

Sonali Tandon: Block Park is located near the Roseland pumping station; Fernwood Parkway is located between 103rd and 99th Street, next to Eggleston Avenue; Wendell Smith Park is located just south of I-57.

Marguerite Jacobs: Will parking be available?
 Sonali Tandon: Yes, parking would be available at the four designated stations.

 Gwenda Hoskins: How many homes will be affected along the East Option? A visual should be provided.

Sonali Tandon: Approximately 95 residential buildings would be displaced by the East Option.

• Marguerite Jacobs: Are the homes that will be affected vacant? Will newly built structures be affected? Will CTA pay homeowners for their property?

Sonali Tandon: Approximately 95 residential buildings would be displaced by the East Options, which includes vacant homes. The number of vacant homes is not available. CTA is required to follow the Federal Relocation Act - homeowners will be compensated for their property.

Doris Martin: Most of the buildings along this route are abandoned. There do not appear to be any newly built structures along this path.

- Cheryl Johnson: Will the project be completed before 2016?

 Sonali Tandon: The Final EIS and Preliminary Engineering have to be completed and funding has to be secured in order for construction to begin.
- Cheryl Johnson: Could this project have both public and private funding? Sonali Tandon: That is an option at this time.
- Christian Strachan: How many people would ride between 130th and 95th Street?

Sonali Tandon: There will be approximately 13 million rides annually, both ways, on the new segment.

Marguerite Jacobs: Will bus and train fares increase?
 Gerald Nichols: CTA does not use fares to fund capital projects; this is a capital project.

• Christian Strachan: How is CTA coordinating with bus routes to avoid long waiting periods?

Kevin O'Malley: Logistics will be planned once the route is selected. CTA is too early in the process to work out those details.

- Cheryl Johnson: What is CTA's preferred route?
 - Sonali Tandon: Based on the community feedback, the CTA Board adopted the UPRR Alternative as the Locally Preferred Alternative.
- Cheryl Johnson: What can constituents do to voice their opinions? With which political officials have CTA spoken?

Gerald Nichols: CTA has briefed Aldermen from the 6th, 8th, 9th, 21st and 34th wards. CTA has also spoken to congressmen. We need the people to come to the public meeting to express their concerns. Comment cards will be available.

Follow Up

CTA will keep communication lines open and consider issues discussed during this meeting in the upcoming Draft EIS.

Red Line Extension Meeting 05.06.14 Sign-in Sheet. 951 East 132 Place, CYC Signapure Organization Gwenda Hoskins Reorgia Curtis PCF MARGUERITE JACODS Daris Martin Wissa Williams lesse Welliams 1 Rings nevy l Johnson 66HF Deloris Lucas Levin O'Muller CJA Kiegina Scott egina Scott Christian Strachan Sonali Tandon CTIZ Gerald Nichels CTA



Meeting Notes

Date: Wednesday, May 7, 2014

Meeting: CTA with Rosemoor Community Association (RCA)

Meeting Purpose: CTA to share RLE Project updates

Present:

Nancy Wimberly, Concerned Community Defenders Eleanor Banks, RCA
Joyce A. Dunmore, RCA
Godfrey Lawson, RCA
Arnold Pugh, RCA
Lola Davis, RCA
Vernetta Rucker, RCA
Angela Ware, RCA
Gloria Cosey, RCA
Janet Poole, RCA
Pat Hight, RCA
Gerald Nichols, Chicago Transit Authority
Sonali Tandon, Chicago Transit Authority
Melissa Williams (note taker), CWC Transit Group

Time: 10:04 am to 11:14 am

Location: St. John De La Salle, 10205 S. King Drive, Chicago, IL

Presentation Highlights

CTA staff delivered a presentation about the proposed Red Line Extension (RLE) Project that would extend the Red Line from the existing 95th Street Terminal to the vicinity of 130th Street. Representatives from the CTA discussed:

Project Overview and Benefits

The RLE Project would mean a better served far south side, by providing direct CTA rail service and reducing commute times from the project area. The project would include four new stations, a new rail yard, and bus and parking facilities at all stations. The project would encourage economic development and benefit the community by adding construction jobs and increasing access to jobs.

CTA is preparing an Environmental Impact Statement (EIS)

CTA has been evaluating the project alternatives and is preparing a Draft EIS, which will analyze the potential positive and negative environmental impacts of construction and operation of each alternative and will propose mitigation measures to minimize potential negative impacts.

RLE Project Alternatives and Potential Impacts

CTA is evaluating three options for the Locally Preferred Alternative along the Union Pacific Railroad (UPRR) tracks including an option within the existing freight right-of-way (ROW Option), an East Option, and a West Option. CTA is also evaluating a rail alternative along Halsted Street, a bus rapid transit (BRT) alternative along Michigan Avenue, and the No Build Alternative. Potential project impacts include impacts to parks, property displacements, visual impacts, noise impacts, community character, wetlands, and historic properties.

Funding and Next Steps

The CTA will pursue a wide range of local, state and federal (New Starts) sources with the help and support of the community. Once the CTA completes the Draft EIS, a public hearing will be held to share the findings of the Draft EIS.

Questions and Comments from Meeting Participants

- Arnold Pugh: Would the structure along Halsted Street be elevated?
 Sonali Tandon: Yes. The tracks would be positioned on elevated structures.
 Columns would be placed to avoid interfering with traffic lanes.
- Godfrey Lawson: What types of businesses are located near the proposed Halsted Street structure that would be affected?
 Arnold Pugh: This route is a positive for business because they would have exposure to more visitors.
- Vernetta Rucker: Where would parking be located for the surrounding businesses?

Sonali Tandon: Street parking would remain available between the columns.

 Arnold Pugh: Moving forward it would be beneficial to have the addresses of the affected parks.

Sonali Tandon: Yes, that will be included in the Draft EIS.

 Godfrey Lawson: There are plans for economic development on the south side of Chicago. Relative to eminent domain, would future value be considered when acquiring property to build the RLE?

Sonali Tandon: CTA is required to follow the Federal Relocation Act when compensating property owners.

Janet Poole: Property owners might not be at an advantage with fair market value. Owners might be able to yield more from selling the property on their own.

Arnold Pugh: Property owners are concerned that they would not receive the same value in property and community once they have been relocated.

 Nancy Wimberly: Does the CTA have a list of all addresses of homes and businesses that would be affected? Regarding CTA's Relocation Consultant, Melody Carvajal: What is her job description? What is her salary? What are her credentials? Why isn't her voicemail box set-up?

Sonali Tandon: The CTA does not have a relocation consultant for this project because it is still early in the process.

Nancy Wimberly: CTA should engage someone now to help the community with relocating. Owners need to prepare themselves for losing their homes. Sonali Tandon: There are four alternatives that have been presented and one must be selected. Once the preferred alternative has been selected, CTA would contact the property owners to discuss next steps. CTA is trying to be judicious in its communication with the community.

Gloria Cosey: When would the route be selected?

Sonali Tandon: The Draft EIS is expected to be published in 2015. CTA will then prepare the Final EIS on a single route. The Final EIS is expected to take two years from start to completion.

Nancy Wimberly: CTA should engage someone now to help the community with relocating. Owners need to prepare themselves for losing their homes.

 Nancy Wimberly: CTA should release names of all contractors with contract amounts and the demographics of the workforce.

Gerald Nichols: This information isn't available for the RLE because construction has not started.

Godfrey Lawson: This organization will be contacting the black contractors now so that they can be in alignment when the time comes.

 Janet Poole: Will contractors that have only held \$500,000 contracts be afforded opportunities to bid on a \$1M+ contract?

Gerald Nichols: Yes, CTA engages small contractors in working on its projects.

Angela Ware: How far in advance will the RFP be released?
 Gerald Nichols: Contractors will have ample amount of time to bid. Contractors can go online now and see a listing of all jobs that are available now. It is called JOC.

Follow Up

CTA will keep communication lines open and consider issues discussed during this meeting in the upcoming Draft EIS.





Red Line Extension Project

Community Group Meeting – Rosemoor Community Association

DATE: 05/07/2014

LOCATION: 10205 S. King Drive

Name	Organization Email Address	
Melissa Williams	CDm/ Teinal	mwilliams D trinaline
onali Tandon	CTA Concerned Communi	149137 ps nw@sbcgloba
ELEANOR BA	nks, 185055.C	1113-185-2704
		Idynmore@wowway.
FOOFREY LAWSON	10019 EBERHAR	lawsong 411, and
ARNOID Rugh	12257 S. PERR, - AM	- Appligh & AmexiTec
LoLa Davis	10137 S. EberhART	davis 10/20 shegloba
VerNetta Rucker	10278 5- Calumit	
ANGELA WARE	ROSEMOUR CA	rosemoorchicago e yahi
Floria Cosey	RCA	10 4
genet Poole	ROA	more
Pat Hight	RCA	pathight eyahur.
a		1 3



Meeting Notes

Date: Thursday, May 8, 2014

Meeting: CTA with Chicago Park District and Friends of the Parks

Meeting Purpose: CTA to share RLE Project Updates and Parks Impacts

Present:

Erika Sellke, Chicago Park District Cassandra Francis, Friends of the Parks Sylvia Jones, Friends of the Parks Sonali Tandon, Chicago Transit Authority Virginia Jackson, CWC Transit Group Jenifer Palmer, CWC Transit Group

Time: 1:00 pm to 2:00 pm

Location: CTA Headquarters, 567 West Lake Street, 10th Floor, Chicago, IL

Presentation Highlights

CTA staff delivered a presentation about the proposed Red Line Extension (RLE) Project that would extend the Red Line from the existing 95th Street Terminal to the vicinity of 130th Street. Representatives from the CTA discussed:

Project Overview and Benefits

The RLE Project would mean a better served far south side, by providing direct CTA rail service and reducing commute times from the project area. The project would include four new stations, a new rail yard, and bus and parking facilities at all stations. The project would encourage economic development and benefit the community by adding construction jobs and increasing access to jobs.

• CTA is preparing an Environmental Impact Statement (EIS)

CTA has been evaluating the project alternatives and is preparing a Draft EIS, which will analyze the potential positive and negative environmental impacts of construction and operation of each alternative and will propose mitigation measures to minimize potential negative impacts.

CTA is preparing an Environmental Impact Statement (EIS)
 CTA has been evaluating the project alternatives and has begun to prepare a Draft EIS which will analyze the potential positive and negative environmental

impacts of construction and operation of each alternative and will propose mitigation measures to reduce or eliminated potential negative impacts. Once the CTA completes the Draft EIS, a public hearing will be held to share the findings of the Draft EIS.

Parks Impacts

CTA has been analyzing the potential impacts of the project from a number of different perspectives, including potential for displacements, noise and vibration, effects on historic properties and others, and will mainly discuss findings with respect to parks in the meeting. Based on the analysis, the No Build, BRT, and Halsted Rail Alternative have no associated potential park impacts. All UPRR Rail Alternative options would impact Wendell Smith Park due to the overlap with the park and elevated structure/vertical clearances. There would be temporary occupancy of a small portion of the park during construction, but the area underneath the elevated structure would remain open after construction. Depending upon the UPRR Alternative option selected, the acreage impacted varies.

In addition to potential temporary impacts to Wendell Smith Park from all UPRR Alternative options, the UPRR Alternative East Option would impact Block Park. The affected area includes an isolated portion of the park's open space and a communications tower, which is in an area of the park that does not currently serve a recreational use. The key recreational features of the park, walking trails and benches, are on the other side of Harvard Avenue in the eastern half of the park. While there would be some temporary construction impacts, no permanent incorporation is needed as the area underneath the elevated track structure would remain open after construction.

In addition to potential temporary impacts to Wendell Smith Park from all UPRR Alternative options, the UPRR Alternative West Option would impact Fernwood Parkway. The West Option alignment would run through two of the four parcels that make up Fernwood Parkway between 101st and 103rd Streets and would affect about 1.9 acres of the park. Temporary closure of the section of the park overlapped by the elevated structure would be necessary during construction. Public use of the park could resume after construction, as long as the area underneath the elevated structure is reopened. However, much of the park between 101st and 103rd Streets would be permanently overlapped and shaded by the structure. Concrete aerial supports would be placed permanently in the park space. The West Option would result in a permanent incorporation of the park space and if this option is selected, CTA would work with the Chicago Park District on appropriate mitigation. Some options have already been discussed with the City, including creating replacement park space nearby and/or adding enhanced recreational features to improve Fernwood Parkway's functionality as a park. The end result would potentially be a net benefit for park users.

Questions and Comments from Meeting Participants

- Discussion followed regarding appropriated funds for project development and Sylvia Jones noted that it was her understanding that \$1.5 Billion was to be appropriated in 2009 for the Red Line Extension. CTA stated that funding for the EIS planning study had been received and was used to fund this portion of the project. Once the Final EIS is submitted and a Record of Decision is determined by the Federal Transit Administration (FTA), the project would become eligible under the federally competitive New Starts grant funding. Local and state funding would be needed to secure federal funding.
- Sylvia Jones asked about the future parking fee for the proposed park and ride facility. This has not yet been determined by CTA and would be dependent upon the alternative and option selected to move forward. As the project advances, CTA will further evaluate the size and scale needed for the park and ride facilities.
- CTA asked about any areas of community concern with regard to the potential for park impacts of proposed alternatives. Discussion followed regarding specific parks in the surrounding community. Sylvia Jones asked about impacts to Princeton Park and Trinity Church. Based on review of study area mapping, these facilities are located near 95th Street, east of Eggleston. CTA noted that these areas are outside of the proposed alternatives alignments and study area. Similarly, CTA was asked whether the study reviewed potential impacts to Kensington Park. CTA noted that this had been reviewed but was outside of the area of potential effect.
- Sylvia Jones noted that Carver Park in Altgeld Gardens is a good example park in the area.
- Cassandra Francis asked that Major Taylor Bike Trail be added to the park impacts mapping, as appropriate. Major Taylor Bike Trail is not impacted by the project, but should be shown for reference purposes.
- Discussion followed regarding potential impacts from all UPRR Alternative options on Wendell Smith Park. It is understood that this is not a permanent incorporation and that only a small portion of parkland is affected. However, Ms. Francis noted that leaving the area of overlap between the park and elevated structure afterwards does change the nature of the park use.
- Cassandra Francis had concerns about impacts to parks from the UPRR
 Alternative options and noted that replacement of parks should be considered as
 part of the mitigation efforts for Block Park as well as Fernwood Parkway. CTA
 explained that the portion of Block Park that would be impacted is not used for
 recreational activity currently and does not contain any amenities. If the UPRR
 West Option is selected and Fernwood Parkway is impacted, CTA would work
 with the Chicago Park Department on appropriate mitigation, including creating
 replacement park area nearby and other amenities.

 Ms. Francis noted that she would like to work with Erika Sellke at the Chicago Park Department to conduct a field visit of the potentially impacted parks and determine ways to enhance compact, integrated park areas within the project study area.

Follow Up

CTA Government and Community Relations staff will provide Ms. Jones with a copy of the Section 106 (Historic) Effects Report.

Friends of the Parks and Chicago Park Department staff will further coordinate a field visit to discuss the potential impacts on parks and appropriate mitigation. CTA offered to coordinate and be part of these field visits if desired.

Friends of the Parks will look for other properties in the area that could be used for parkland mitigation.



Red Line Extension Project Community Group Meeting

DATE: 05/08/2014

LOCATION: CTA HQ - 567 W Lake Street

Name	Organization	Email Address
Sonali Tandon	CTA	standon@transitch
Sulvia y. JONES	Friends of the PARKS	elohimine DSBEGlobAL.
ERIKA SELLKE	Chicago Park District	erika. sellke@chicagopa
CASS ANDRA FRANCIS	FRIENDS OF THE PANG	MANCISCO FOTO. ORG
JENIFER PAIMER	Cwe	palmerjs@ Committe co
Vioginia Jackson	cuc	
0		
	*	



Meeting Notes

Date: Tuesday, May 13, 2014

Meeting: CTA with Roseland Manor

Meeting Purpose: CTA to share RLE Project updates

Present:

Idamae McKinney, Roseland Manor
Blythe Wood
Frank Thomas, Roseland Manor
Diane Elem
Roberta Walker
Paula Evans, Roseland Manor, All Saints
Frankie A. Parker
Dorothy White
L. Williams
Roberta Harmon
Gerald Nichols, Chicago Transit Authority
Sonali Tandon, Chicago Transit Authority
Tammi Davis (note taker), CWC Transit Group

Time: 10:35 am to 11:15 am

Location: Roseland Manor, 11717 S. State Street, Chicago

Presentation Highlights

CTA staff delivered a presentation about the proposed Red Line Extension (RLE) Project that would extend the Red Line from the existing 95th Street Terminal to the vicinity of 130th Street. Representatives from the CTA discussed:

Project Overview and Benefits

The RLE Project would mean a better served far south side, by providing direct CTA rail service and reducing commute times from the project area. The project would include four new stations, a new rail yard, and bus and parking facilities at all stations. The project would encourage economic development and benefit the community by adding construction jobs and increasing access to jobs.

CTA is preparing an Environmental Impact Statement (EIS)
 CTA has been evaluating the project alternatives and is preparing a Draft EIS, which will analyze the potential positive and negative environmental

impacts of construction and operation of each alternative and will propose mitigation measures to minimize potential negative impacts.

RLE Project Alternatives and Potential Impacts

CTA is evaluating three options for the Locally Preferred Alternative along the Union Pacific Railroad (UPRR) tracks including an option within the existing freight right-of-way (ROW Option), an East Option, and a West Option. CTA is also evaluating a rail alternative along Halsted Street, a bus rapid transit (BRT) alternative along Michigan Avenue, and the No Build Alternative. Potential project impacts include impacts to parks, property displacements, visual impacts, noise impacts, community character, wetlands, and historic properties.

Funding and Next Steps

The CTA will pursue a wide range of local, state and federal (New Starts) sources with the help and support of the community. Once the CTA completes the Draft EIS, a public hearing will be held to share the findings of the Draft EIS.

Questions and Comments from Meeting Participants

How will the best option be determined?
 Sonali Tandon: CTA is hosting a public Open House in Pullman Park tonight. Based upon the Environmental Analysis and public feedback, CTA will be designating a single alternative in the next step. Your feedback is very important at this point.

• Are all the alternative options possible at this point?

Sonali Tandon: Yes. They are all possible alternatives. The community has shown preference for the option along the Union Pacific Railroad tracks in the past. We are studying all of them currently.

Are they going to take a poll? How are they going to determine which option is best?

Sonali Tandon: We are doing outreach and getting comments from the public. We'll review those comments from the public. We'll also look at the environmental analysis and impacts of the project. Then, we'll decide on the best alternative based on our analysis and the feedback that we get during this outreach.

What is the first stop after 95th Street?

Sonali Tandon: 103rd Street is the first stop after 95th Street.

There are high schools and houses that have been here for 50 years. What's going to happen?

Sonali Tandon: The Union Pacific Railroad tracks are there. We are looking at several options where we can either go to the east or west of the

Union Pacific tracks. We are required to be 50 feet away from the UP tracks for safety considerations which would require some displacements.

 Mr. Williams: You have been doing this for five years. People are saying that the government does not have the money. How is the community going to get this focused?

Sonali Tandon: CTA is currently in the planning phase. We will be pursuing federal and local money for this project. This is a huge project. We estimate the cost to be \$2.3 billion. A project of this scale requires intensive planning and time.

Mr. Williams: For the money that was just spent on the Red Line, was that used for rehabilitation?

Sonali Tandon: That was a very crucial project for CTA because we needed to fix what we already had first before extending. If we build an extension but don't fix the really slow Red Line, then the extension won't work that well.

- Mr. Williams: How will you get the funding?
 - Sonali Tandon: CTA will be working with the New Starts Program of the federal government that funds such projects. It is very competitive. Different projects from the nation apply for the funding. CTA will be submitting its application for that funding. It only funds up to 50 percent of the project costs. The rest has to come from local and state sources. We will be working with local aldermen and state officials to acquire that funding so that we can apply for federal funding to get the rest of the match.
- Why won't they extend the line? It would create more jobs.
 Sonali Tandon: We need to acquire the right-of-way which is why we have all these impacts. We are required to do this study and to identify those impacts. Projects of this scale take time. I understand your concern that it's been on the table for a while.
- Ms. Harmon: What about the historical value and background of the buildings?

Sonali Tandon: As part of the environmental document, we are required to look at historic buildings and if there are any effects on the historic buildings. We are working with the Federal Transit Authority, State Historic Preservation Officer, and local community organizations that specifically work on historic buildings to identify the risk effects. We look at the proposed alignment to see if there are any historic buildings that have already been identified or if there are buildings that could be historic. There is specific guidance on that from the federal government on what could be historic. We then look at the projects effects on those resources. There will be more information at tonight's Open House on historic buildings specifically and historians will be there if you have additional questions.

Where is tonight's meeting?

Sonali Tandon: The meeting is at Pullman Park. Most of the information provided will be similar to what we presented today. There will be some additional information given and an opportunity to talk one-on-one with CTA staff. If you have more specific questions, we'll have comment cards there for you to provide your feedback.

 Mr. Thomas: Do you have the land already checked out that you are trying to use?

No, we don't have the land currently because we can't go on the railroad right-of-way. We need to acquire properties for the right-of-way.

- Mr. Thomas: You need permission to do it, right?
 Sonali Tandon: We need to complete this environmental document first.
 Then we'll have permission to acquire that land. South of 119th street, there are some old railroad tracks that we may be able to use.
- Mr. Thomas: You can tie into those railroad tracks? Sonali Tandon: Exactly.

Follow Up

CTA will keep communication lines open and consider issues discussed during this meeting in the upcoming Draft EIS.



Red Line Extension Project Community Group Meeting DATE: 05.13.14 MANOR LOCATION: ROSELAND Organization EMAIL. Name Signature CTA SONALI Standana transitchicago.com TANDON tdavis@triNALING.COM Idamae Milliams Roseland Nlange ROSELAND MANOR rane Elem 11722 So. State 11701 S. State roberta walker 2@ yahoo. con PAULA EVANS Ruseland Manos/A4 SAINTS FRANKIE A. PARKER FAP1816 @GMAIL.COM 117/75. STATEST 90T509 (110) 5. 3 tate



Meeting Notes

Date: Wednesday, May 14, 2014

Meeting: CTA with Far South Community Development Corp.

Meeting Purpose: CTA to share RLE Project updates

Present:

Abraham Lacy, Far South Community Development Corp. Leroy Chalmers, Far South Community Development Corp. Eric Thompson, Pullman Bank & Trust Tina Sanders, Phalanx Family Services Nikiesha Emery, Far South Community Development Corp. Gerald Nichols, Chicago Transit Authority Sonali Tandon, Chicago Transit Authority Tammi Davis (note taker), CWC Transit Group

Time: 10:08 am to 11:00 am

Location: Kroc Center, 1250 West 119th Street, Chicago

Presentation Highlights

CTA staff delivered a presentation about the proposed Red Line Extension (RLE) Project that would extend the Red Line from the existing 95th Street Terminal to the vicinity of 130th Street. Representatives from the CTA discussed:

Project Overview and Benefits

The RLE Project would mean a better served far south side, by providing direct CTA rail service and reducing commute times from the project area. The project would include four new stations, a new rail yard, and bus and parking facilities at all stations. The project would encourage economic development and benefit the community by adding construction jobs and increasing access to jobs.

CTA is preparing an Environmental Impact Statement (EIS)
 CTA has been evaluating the project alternatives and is preparing a Draft EIS, which will analyze the potential positive and negative environmental impacts of construction and operation of each alternative and will propose mitigation measures to minimize potential negative impacts.

• RLE Project Alternatives and Potential Impacts

CTA is evaluating three options for the Locally Preferred Alternative along the Union Pacific Railroad (UPRR) tracks including an option within the existing freight right-of-way (ROW Option), an East Option, and a West Option. CTA is also evaluating a rail alternative along Halsted Street, a bus rapid transit (BRT) alternative along Michigan Avenue, and the No Build Alternative. Potential project impacts include impacts to parks, property displacements, visual impacts, noise impacts, community character, wetlands, and historic properties.

Funding and Next Steps

The CTA will pursue a wide range of local, state and federal (New Starts) sources with the help and support of the community. Once the CTA completes the EIS, a public hearing will be held to share the findings of the EIS.

Questions and Comments from Meeting Participants

- Leroy Jones: How lengthy is the environmental process? Sonali Tandon: We started the environmental analysis in 2012 and are preparing a Draft EIS. We hope to publish it next year. After the Draft EIS is published, we'll have a public hearing to get public feedback and comments. We currently have several alternatives that we are analyzing in the Draft EIS. The Final EIS will present a single alternative with additional engineering, which could take two years for a project of this scale.
- Abraham Lacy: Relative to the Union Pacific Railroad Alternatives, are all
 of these alternatives going to be elevated? What conversations have
 happened relative to proximity to freight trains?
 Sonali Tandon: The elevated structure, rather than at-grade, is proposed
 in the median of Halsted Street due to safety implications. For the Union
 Pacific Railroad, we are looking at an elevated structure from 99th to 119th
 Street. It would be at-grade (ground) level after that. There are also
 existing unused tracks that we can potentially use. We have had
 conversations with UPRR. They would like a 50-foot separation from the
 tracks because of safety reasons.
- Abraham Lacy: Would you have to build a new track?

 Sonali Tandon: We would have to acquire right-of-way and would not be able to use the existing UPRR right-of-way. Acquiring right-of-way means taking some property either east or west of the UPRR tracks. The yellow line shown on the presentation is based on the CDOT study that looked at moving UPRR out of this corridor into a separate area. The ROW Option does not look very feasible at this point because of the significant costs and time delays.

 Abraham Lacy: Regarding Halsted, you mentioned that it wouldn't be at grade level because of safety concerns.

Sonali Tandon: Yes, because of the third (electrified) rail being at street level.

 Abraham Lacy: I've seen it by the Orange Line, on the other side like on the West side, where you have it at grade level, which is a different type of safety precaution.

Sonali Tandon: We always get community concerns on the Yellow Line as there is a safety hazard there. We are not looking at building at grade even though it would be cheaper. There are other technologies like light rail. But the concern with that is that if you have a different type of service then it would not be connected to the Red Line. So people would still need to transfer, which defeats the purpose of the project.

Leroy Jones: Where is the proposed yard?

Sonali Tandon: With the UPRR Alternative, the yard would be north of 130th Street at the MWRD property. With the Halsted Alternative, we are proposing for the yard to be just south of 119th Street. There is a shopping mall there that would be impacted.

 Abraham Lacy: At 119th Street, you have intermodal opportunities because it connects to the Metra. It's close to shopping and is a busy corridor.

Sonali Tandon: We are here to get your feedback and comments. Most of the comments we've gotten are for the UPRR. There has not been a strong preference from the community for Halsted.

 Leroy Jones: Most people think that the option is going to be elevated on Halsted. I think that that's what turned a lot of people off because they don't want any type of structure in their neighborhood. I think that if something was presented at grade level to them, then they may say "ok." It might even attract businesses to the area.

Sonali Tandon: This would be a modern structure. We have some visuals but they are not the final designs. They are just there to help us see what it could look like.

- Leroy Jones: What were some of the things that people brought up as to why they preferred the UPRR Alternative as opposed to Halsted?
 Sonali Tandon: Some people felt that it would be more connected to the community and could connect to Altgeld Gardens, which is the public housing development in that area.
- Abraham Lacy: Are the impacts only for the Union Pacific Railroad Alternative?

Sonali Tandon: No, there are impacts for all alternatives. We are coordinating with the State Historic Preservation Officer and community organizations that concentrate on historic buildings. There are historic

properties along Halsted that would be impacted and historic buildings along UPRR that might be impacted. That has been a big concern that has come out of this EIS process. Currently, we have identified four historic properties which would be impacted but they would not be displaced. I encourage you to go to our website for more information.

- Abraham Lacy: During conversations with the community, what were some of the comments regarding noise, especially around 103rd Street? Sonali Tandon: That could definitely be a concern and was brought up at the Open House yesterday. We haven't analyzed those comments yet. We have heard concerns about the noise in the past. With the mitigation strategies, our analysis shows that there would not be noise impacts along the UPRR Alternative because of the existing train line. Someone from Green Street did express a concern about the noise at the Open House. Green Street has been identified as a Historic District.
- Leroy Jones: I understand that there was a recommendation for the CTA and the RTA to coordinate their efforts. Is that something that you're looking at or is the CTA going after the funds by themselves? Sonali Tandon: We are coordinated at every level with RTA. For this project, we will apply for federal funds. To apply for federal funds, we will be in a very good position if are able to identify local funds. The federal government will not even look at our application if we do not have a local funds match. That local match will essentially come from state resources.
- Leroy Jones: Are bonds being considered for the additional funding?
 Sonali Tandon: CTA and RTA already have bonds to meet state of good repair needs. We'll be looking at all potential sources. The cost is \$2.3 billion and we need at least half of that. One additional point, we have done ridership analysis and modeling for this. The modeling shows that it will be mostly existing bus riders that will benefit from and use the new rail line.
- Abraham Lacy: What will be the outreach regarding construction jobs for local contractors participating in this project? And is there a certain type of certification that they are supposed to have?
 Gerald Nichols: We'll do the same thing that we did on the Red Line Reconstruction project. The Chicago Urban League was the filtering house for getting young folks in that neighborhood employed on that project. We'll try to filter all of the young folks or individuals from the community to actually work on the project. We'll provide training beforehand as well. A lot of that is going on at the Urban League right now.
- Abraham Lacy: Are some of the dollars earmarked to go to business in the community and not some large construction firm in the suburbs?
 Gerald Nichols: Whoever the contractor is, we'll work with the community to ensure that. We set up meet and greets for local businesses with either the prime or subcontractors.

 Abraham Lacy: But is there a percentage that will be set aside for construction

Gerald Nichols: Yes, we don't call it a set aside but we do have goals just like on Red Line South. Like on the station work, the contractor said he would bid 40%. On the track work, it was 28%. They exceeded that number.

Abraham Lacy: Was that a local contractor?
 Gerald Nichols: That was with DBEs. Yes.

- Abraham Lacy: Were the DBEs from local communities or statewide?
 Gerald Nichols: That was with African-American firms.
- Abraham Lacy: Not just African-American firms but this impacts the East Side as well. Just want to make sure that minority interests are involved. Gerald Nichols: Yes.
- Abraham Lacy: Are you coordinating your efforts with other prospective projects as well? For instance, a developer is trying to open a store at 115th and Michigan. Are you coordinating with developers in that area?
 Sonali Tandon: We are working with the City. You mentioned 115th & Michigan; an Aldi's was trying to come there.
- Abraham Lacy: Yes. Aldi's is there. They moved across the street. So another developer is trying to put a store there.
 Sonali Tandon: We coordinate with the City of Chicago and whatever plans they have will be shared with us for that project.
- Abraham Lacy: You work with DCP right? UIC?
 Gerald Nichols: Yes. They had a separate project with UIC years back.
 They did something with the Chicago Metropolitan Agency for Planning.
 Last year, CMAP prepared this video which we showed in our open house yesterday. They are one of the many community organizations with whom we work.
- Abraham Lacy: I think that 111th and 103rd are going to be heavily impacted. I think the DCP is counting on those stations being at 111th and 103rd. What did the coordination look like on your end as far as keeping up to date with them?

Gerald Nichols: We're at the table. They consider themselves a partner with us.

Abraham Lacy: I read the article that Ald. Beale put out about Halsted that
was in the Sun-Times where it said that it was not going to happen having
an elevated track on Halsted, which is understandable. I think it would
obscure the business corridor. But I think that if there was a visual showing
more of a grade level to show people the potential impact, and then it

would help financially and with attracting new business to the corridor. I think that should be shown as an alternative as opposed to it just being an elevated track in the middle of a community.

- Leroy Jones: Why would we not consider light rail assuming that at some point the CTA will eventually have to move to light rail?
 Sonali Tandon: Light rail is not compatible with the rail system that we have now.
- Abraham Lacy: What impact will there be on the Metra stations? Sonali Tandon: Metra is a participating agency on this project, which means that we coordinate with them in every step of the process. Metra's market is a different market. People who take CTA are still taking the bus to the CTA and not taking Metra from existing different Metra stations. They want frequent service and access to CTA. It's a different market that Metra is trying to serve than what CTA serves. There is a lot of coordination with Metra and Pace. We had Metra and Pace representatives at our meeting yesterday.
- Abraham Lacy: Regarding the safety aspect and security, we noticed that at a couple of CTA and Metra stations that they are poorly lit. Has it been discussed as to the level of security and coordination with local police departments to enforce a safer environment, especially with people getting off late from work?
 - Sonali Tandon: In this planning process, we look at safety and security and how that can be improved. It will be a section in the Draft EIS, which will be published next year, as well as in the Final EIS. When we get to the Final EIS, we'll solidify the mitigations, which include additional lighting and cameras. Those are the kind of elements that we are analyzing and proposing for the project in this planning phase. As it moves along to the engineering and future phases, those recommendations will get solidified. So, again, all the feedback that we get from the community is very helpful and insightful because the more you speak, the more it will count.
- Abraham Lacy: When it comes to the nearby stops, there are abandoned buildings near the right-of-way. The last thing residents want to see coming off a stop is an abandoned house. Are you looking at the surrounding radius? What does that radius look like? Sonali Tandon: We anticipate with the urban design and landscaping features that it will be an attractive stop. It will encourage more community activity and more interest for people to move in rather than move out. We have seen increased development and growth along the Brown Line.
- Abraham Lacy: How many permanent jobs would be created?
 Sonali Tandon: We haven't looked at the operations jobs, but there will be some once the project is complete.
 Gerald Nichols: On the Dan Ryan/Red Line, about 775 CTA jobs were created. That doesn't include the construction jobs.

- Leroy Jones: How long will the actual construction project take?
 Sonali Tandon: We are planning to publish the draft document in 2015.
 The final document can take up to two years after that. Everything is dependent upon federal funding and approval. If everything goes great, it may take about five years to build it. Before that, we will have the engineering phase, acquiring the right-of-way, which will take about two to three years prior to the five years.
- Leroy Jones: So, we're looking at about eight years?
 Sonali Tandon: Yes.
 Gerald Nichols: That's about average for a brand new railroad being built whether the project is here, Baltimore, or New York. That's about average.
- Eric Thompson: Does CTA have some type of barometer on how the state feels about the project?

 Gerald Nichols: The state funded the entire Red Line South Project. The entire \$425 million was State money.
- Eric Thompson: How long did it take to get the money from the state?
 Gerald Nichols: I don't know.
- Tina Sanders: What percentage is the state bringing to the table for this project?
 Sonali Tandon: The maximum that that federal government would provide is 50%, but typically they provide 30%. The other 70% 50% would be needed from local resources.
- Eric Thompson: Has there been any indication as to what the state or the city is willing to give as far as financial commitments?
 Gerald Nichols: This project has to be done, so we'll find the money. It's the only line that doesn't extend to the city limits.
- Abraham Lacy: Is this coordinated with Olive Harvey and the Mayor's Transportation & Logistics Center, which is opening in the fall of this year?
 Sonali Tandon: We were not aware of it. Do you have any contact information on it?
- Leroy Jones: I have it.
- Abraham Lacy: The Mayor is definitely pushing that.
 Sonali Tandon: Ok. Thanks.

Follow Up

CTA will keep communication lines open and consider issues discussed during this meeting in the upcoming Draft EIS.



Red Line Extension Project

Community Group Meeting

DATE: 05/14/2014

LOCATION: Kroc Center, 1250 West 119th Street, 10:00am

Name	Organization	Email Address	
LEROY CHALMERS	FAR SOUTH CDC	LCHALMERS C GRWPFOOD NETWORK.	0 7 C
Abraham Lacy	Far south CDC	lacy@farsouthcdc.org	
Nimesha Emery	Far south act	Milliesha @ ransouthode. Ong	
ERIC THOMPSON	Pullman Bank	ETHOMATON @ BANK DUILIMBN. CON	n
TAMMI DAVIS	cuc	tdayis etriNALINC. COM 15ANDERS OPHALANX GEPSERVICE	
Tiria Sanders	Pholony Family Suring	15ANDERSOPHALANX GEREEVICE	5.vig
Sonali Tandon	e to	Standon a transitchic go. com	
Gerald Nichols	CO	Q	
			And property were the property of the property



Meeting Notes

Date: Thursday, May 15, 2014

Meeting: CTA with Agape Community Center

Meeting Purpose: CTA to share RLE Project updates

Present:

Benjamin Sutton, Resident
Brad Harry, Agape Community Center
Tonya Easter, Agape Community Center
Marc Henkel, Agape Community Center
Linda Cotton, Agape Community Center
Laverne Horne, BNCO & Roseland Neighborhood Community Organization
Marcus Kellum, Resident
Gerald Nichols, Chicago Transit Authority
Sonali Tandon, Chicago Transit Authority
Tammi Davis (note taker), CWC Transit Group

Time: 10:45 am to 11:37 am

Location: Agape Community Center, 342 West 111th Street, Chicago

Presentation Highlights

CTA staff delivered a presentation about the proposed Red Line Extension (RLE) Project that would extend the Red Line from the existing 95th Street Terminal to the vicinity of 130th Street. Representatives from the CTA discussed:

Project Overview and Benefits

The RLE Project would mean a better served far south side, by providing direct CTA rail service and reducing commute times from the project area. The project would include four new stations, a new rail yard, and bus and parking facilities at all stations. The project would encourage economic development and benefit the community by adding construction jobs and increasing access to jobs.

CTA is preparing an Environmental Impact Statement (EIS)
 CTA has been evaluating the project alternatives and is preparing a Draft EIS, which will analyze the potential positive and negative environmental impacts of construction and operation of each alternative and will propose mitigation measures to minimize potential negative impacts.

RLE Project Alternatives and Potential Impacts

CTA is evaluating three options for the Locally Preferred Alternative along the Union Pacific Railroad (UPRR) tracks including an option within the existing freight right-of-way (ROW Option), an East Option, and a West Option. CTA is also evaluating a rail alternative along Halsted Street, a bus rapid transit (BRT) alternative along Michigan Avenue, and the No Build Alternative. Potential project impacts include impacts to parks, property displacements, visual impacts, noise impacts, community character, wetlands, and historic properties.

Funding and Next Steps

The CTA will pursue a wide range of local, state and federal (New Starts) sources with the help and support of the community. Once the CTA completes the Draft EIS, a public hearing will be held to share the findings of the Draft EIS.

Questions and Comments from Meeting Participants

 Marc Henkel: There was an open house meeting on Tuesday. Is this similar to that meeting or is this completely different? How does this compare to the Tuesday meeting?

Sonali Tandon: This is a preview of what we presented at that meeting. We don't have all the boards that we shared at the meeting; all the boards are available online. Today we'll provide the big picture of what was shared. We asked people in the community to provide feedback. Today, we are also here to get your feedback. You can also provide your feedback later by mail or email.

- Linda Cotton: Why wouldn't CTA use the UPRR tracks?
 Sonali Tandon: The CTA doesn't have right-of-way for those tracks. Those tracks are Union Pacific Railroad tracks. It's their right-of-way. They want us to be 50 feet away from their tracks.
- Marc Henkel: Is there a projected end date?
 Sonali Tandon: We have almost completed the analysis internally. We are here to present our findings. After this, we will be coordinating with the Federal Transit Administration because this is their project and document. We will publish the Draft EIS sometime next year.
- Laverne Horne: And that allows you to pursue funding?
 Sonali Tandon: Yes. This whole EIS process allows us to pursue funding. But that will be just a Draft EIS. The Final EIS will be prepared on one single alternative. In this Draft EIS, we are evaluating three different alternatives. In the Final EIS there will be just one alternative. Then, we'll do additional engineering to ensure that whatever impacts we are presenting are accurate. We will also have more negotiations on mitigations with different partners.

• Laverne Horne: Regarding access to affordable housing, how will the housing be affected?

Sonali Tandon: This project will provide increased transit access to affordable housing and general housing stock. By bringing transit to the area, people will be able to utilize transit more.

- Marc Henkel: Will the RLE be elevated? From where to where?

 Sonali Tandon: Yes, it will be elevated from 99th Street to 119th Street.
- Marc Henkel: Do you mean overhead?
 Sonali Tandon: Yes, overhead. The structure will be like what's on the Orange Line. Some of our structures downtown are older, like 100 years old; this will be a more modern structure.
- Marc Henkel: Do any of these options include a subway underground?
 Sonali Tandon: No, subway is very expensive. One example is the 2nd Avenue Subway in New York. CTA is not looking at subway options.
- Marc Henkel: I see the end of the orange line on the slide. Is the orange one of the alternatives?

Sonali Tandon: All of these options will continue on the same segment. It differs just where we are relative to the Union Pacific Railroad.

 Brad Harry: You say it's elevated, but it's not necessarily elevated over the existing railroad track?

Sonali Tandon: No, it won't be elevated over the existing railroad track. It can't be for safety reasons. We have to be 50 feet away from the existing UPRR tracks.

- Marc Henkel: Are you going to zoom in on these three options?
 Sonali Tandon: Yes. I have another slide about the UPRR Alternative. The
 Halsted Alternative would be elevated and in the median of Halsted Street.
 We have a few visuals here and more are on our website.
- Marc Henkel: Will this extension only have four stations?
 Sonali Tandon: Right.
- Marc Henkel: Will all the Bus Rapid Transit stops be along Michigan Avenue?

Sonali Tandon: Yes. Then, the BRT route will run along Michigan Avenue and then it will continue into Altgeld Gardens just like our #34 Bus Route but with BRT elements in it.

 Marc Henkel: Will there be any traffic impacts? If there's a stop at 111th Street, will traffic be stopped every time?

Sonali Tandon: The tracks will be elevated so traffic will not be stopped. People will be trying to access the CTA and also crossing the railroad with

freight trains passing. There could be safety concerns; to mitigate the safety concerns we could put quad-gates, which are basically two gates on each side, and a pedestrian gate to discourage crossing.

 Brad Harry: Not Fernwood Park but Fernwood Parkway? I don't know where that is.

Sonali Tandon: Fernwood Park is separate. There is just green land with some trees at Fernwood Parkway. It's just next to the UPRR right-of-way.

- Brad Harry: On this slide, you're showing the East Option, Right-of-Way Option, and West Option. But, the ROW Option is not really an option because of the safety concerns. So it's going to be either East or West? Sonali Tandon: The ROW Option assumes that Union Pacific would no longer be in their current right-of-way and that they would move somewhere else. There was a study conducted that looked at moving them.
- Brad Harry: They said no?
 Sonali Tandon: It would have unlimited delays and cost implications.
- Marc Henkel: Have you thought about putting something above them?
 Sonali Tandon: No, because we would still need to be 50 feet away.
- Linda Cotton: Would this building be a displacement?
 Sonali Tandon: What we are evaluating at this stage are not defined engineering plans; we are looking at what could be impacted. As the process proceeds, displacements will be minimized.
- Linda Cotton: But you have identified 110 properties that could be displaced.

Sonali Tandon: Yes.

 Brad Harry: Trains blow horns because there aren't quad gates that come down. Ald.Carrie Austin says that we can't get money for quad gates because it's a federal thing. But we could have quad gates with this option?

Sonali Tandon: Yes. That is one of the mitigation measures that we are looking at because we don't want people crossing freight to get to a CTA train. It would be a safety concern.

Brad Harry: Some of these impacts are negative and some are positive?
 Sonali Tandon: Yes. But the negatives are not adverse. There will be some impact but not to the level that it would be a concern to the community.

 Laverne Horne: What's the difference between the type of noise that the Metra train that runs through Beverly makes and the type of noise that this track will make?

Sonali Tandon: Our findings show that moderate impact will be defined as something people will be concerned about. Our analysis did show that the impacts would be moderate along the Union Pacific after we adopt all those mitigation measures. But in terms of the decibel noise of the Metra trains versus the decibel noise of the CTA trains, I will have to get back to you.

- Marc Henkel: It seems to me that the CTA has less noise than the Union Pacific but more noise than the Metra. When you're on the North side or downtown and hear the "L", you can definitely know it's there.
 Sonali Tandon: These structures would be new structures and quieter than some of the structures downtown. As the trains come to the station, the speed really reduces, so there won't be much noise from the trains but will be from the station itself such as, "doors closing" type of announcements. We also have noise maps on the exhibit boards online that designate moderate and severe noise levels. They show at what distance the noise will be moderate and at what distance it will be severe.
- Marc Henkel: Have you done anything with the safety and security? Sonali Tandon: We are looking at additional lighting and cameras around the stations. That has come up as a concern, so obviously it will be a part of the mitigation. We will work with the City of Chicago and the OEMC to identify who will be maintaining and monitoring those cameras as well as their exact distance. Is that a concern that you have for the station here?
- Marc Henkel: I don't take the Red Line often. Sometimes when I go by the 95th Street Station, I see additional police officers and there are occasional incidences there. I was wondering if that's going to increase incidences here or at the other stops.
 Sonali Tandon: Our analysis didn't show that bringing the stations would increase crime, but it is definitely a concern from the community. We will be addressing it in the project design so that the design is more open and includes more lighting and cameras.
- Marc Henkel: Will there be additional security at the different stations?
 Sonali Tandon: It is too early to say. We are still in the planning phase. As some of the things get decided and built, we'll see how the community reacts. There will obviously be security.
- Brad Harry: You need local funding first before you get federal funding?
 Sonali Tandon: Yes. It is a very competitive process. Different states have different projects that they are funding. The federal government would want to know what local match we have. But there are other criteria including the ridership, cost of the project, how many transit-dependent

people will use it, etc. There are several different criteria that the federal government reviews, but local funding is one of the major items.

- Brad Harry: Let's say it takes five or ten years to get the funding. How long
 do you have to wait before you have to do another EIS?
 Sonali Tandon: An EIS has a short shelf life. We would have to look at the
 EIS again. At some point, if the wait gets really long, then we'd have to
 redo the whole EIS. But if it's not that long, then we'd just have to redo
 some of the work but not all of it.
- Marc Henkel: What's the soonest that everything will fall into place and things will start getting built estimated?

 Sonali Tandon: It all depends on funding and approvals. We currently have funding to finish the Draft EIS. We also need funding to do the Final EIS and the engineering. If we had all the funding and approvals, then the Final EIS could take two to three years. The engineering step could take another two to three years. Then construction would take about five years. So, to clarify, the ten years that I mentioned earlier was when the construction would start and not when it would end.
- Marc Henkel: So it could take six years before you get funding to start construction?

Sonali Tandon: Right, to start construction.

- Brad Harry: Construction is expected to last about five years?
 Sonali Tandon: Yes.
- Brad Harry: Our initial concern is if you choose that East Option, our business would be one of the businesses that would be displaced. To my knowledge, we have not been contacted by CTA. I spoke with residents on the west side of the tracks that stated that they had been contacted by CTA about exploring whether or not they would be willing to sell their property.

Sonali Tandon: We have not contacted anyone regarding that. So if someone had been contacted, then that's not from CTA. We just sent postcards to inform people about this meeting. We have not contacted anyone. We have these alternatives. We have not finalized on any of them and have not identified specific properties. The numbers that I have presented are just based on the maximum envelope.

Brad Harry: So even after the Final EIS, there's no guarantee that you'll get funding in time to go forward with this.
 Sonali Tandon: Acquisition will not start until we have the funding and approval from FTA. The EIS gives us approval to start that acquisition, but it doesn't mean that we will start. We'll only start when we have the funding.

Brad Harry: Acquisition happens when you receive full funding?
 Sonali Tandon: Yes.

• Marc Henkel: Who's the person or entity that will determine which alternatives will be chosen?

Sonali Tandon: It would be CTA and FTA, based on the comments we have been getting through the public comment process, and based on our analysis. There are park impacts, historic property impacts, displacements on east versus west, and also further discussions with FTA.

- Marc Henkel: Would aldermen be involved?
 Sonali Tandon: We have been briefing aldermen and getting their feedback as well.
- Brad Harry: We know that CTA has the Alderman's voice in their ear.
 Gerald Nichols: Some years ago, we came out this way to discuss the
 West Option. We've spoken with Ald. Carrie Austin. She wants to go back
 out to the community to see if they still want that option.
- Marc Henkel: So with the Halsted Alternative available, they still chose the West Option?

Gerald Nichols: Yes. We're still going to discuss all of the options to see if their minds have changed. They might want the Halsted Alternative.

 Marc Henkel: Was there a 25 feet restriction then or was the 50 feet restriction presented at that time?

Sonali Tandon: Previously when we presented, it was not at this level of detail. It was a single Union Pacific Railroad option. We didn't discuss East Option versus West Option. This time around, we are discussing it in greater detail with displacements and impacts.

 Marc Henkel: You mentioned your website a couple of times. What is the exact website where we can access this?

Sonali Tandon: transitchicago.com/redeis

 Linda Cotton: You talked about the West Option. But even then, it sounds like if there is going to be a parking area, that it could be on the east side and that's the whole issue/area surrounding safety. So, could that be an impact and would it be an impact no matter what?

Sonali Tandon: It could be. But we are trying to identify vacant parcels for parking locations because it's more flexible. Second, we are also looking at if it's on that side and the parking is also on that side, then people would not have to cross as much. But some people who live on the East side will have to cross if they parked there. There will be more in-depth studies on the traffic movement. We've already coordinated with CDOT, IDOT, and Cook County on the traffic studies and impacts. There will be more studies conducted.

- Brad Harry: If the East Option is chosen and this building is demolished for the project or if the West Option is chosen and this building is demolished for the project, it would be a great loss to this neighborhood. We've been here 35 years servicing the neighborhood and the city. I think the neighborhood would feel the loss of the Agape Community Center.
- Marc Henkel: Could there be something in the plan where the building can be relocated?

Sonali Tandon: In the EIS, we are also looking at community facilities that could be impacted. We would look at the potential locations for them to be relocated. We would be paying the owners the fair market value and help with relocation and costs of relocation. There are a lot of vacant parcels within the community so it should be possible to relocate them within the community.

Brad Harry: Great.

Sonali Tandon: Any other comments or questions? Gerald Nichols: You can also go online and put comments in there. We'll still take them.

- Marc Henkel: Is that last slide on the website?
 Sonali Tandon: We have this on the website.
- Marc Henkel: Is the whole slideshow on the website?
 Sonali Tandon: It's not exactly this slideshow. This slide is on the website.
 But it has additional information than what was presented today. It's called Boards. So look for Boards from the open house.

Follow Up

CTA will keep communication lines open and consider issues discussed during this meeting in the upcoming Draft EIS.



Red Line Extension Project

Community Group Meeting

DATE: 05/15/2014

LOCATION: Agape Community Center, 342 WEST 111TH STREET, 11:00am

Name	Organization	Email Address
La verne Storne	Rosel and Neighbarhor Convuny	Email Address Phon byg - laverne 1110@ Sbcglobal.ner linda.cotton@cru.org
Linda Cotton	Agape Center	linda.cotton@cru.org
Marc Heylul		
Brod Harry	Agape Center	Marc. henkel@cry.org brad.harry@cru.org
Benjamin Sellon		bensuttan73@ Yahoo, com
Longa (4860)		tdeLovesjesuse gahow.com
Morw J. Kell		Edwardsmarco @ yahou.
		t .



Meeting Notes

Date: Thursday, June 19, 2014

Meeting: CTA with Alderman Carrie M. Austin and 34th Ward Residents

Meeting Purpose: CTA to share RLE Project updates

Present:

Alderman Carrie M. Austin
Reverend Leonardo Gilbert
34th Ward Residents
Gerald Nichols, Chicago Transit Authority
Carole Morey, Chicago Transit Authority
Melissa Williams (note taker), CWC Transit Group

Time: 6:07 pm to 7:13 pm

Location: Sheldon Heights Church of Christ, 11325 S. Halsted Street, Chicago

Presentation Highlights

CTA staff delivered a presentation about the proposed Red Line Extension (RLE) Project that would extend the Red Line from the existing 95th Street Terminal to the vicinity of 130th Street. Representatives from the CTA discussed:

Project Overview and Benefits

The RLE Project would mean a better served far south side, by providing direct CTA rail service and reducing commute times from the project area. The project would include four new stations, a new rail yard, and bus and parking facilities at all stations. The project would encourage economic development and benefit the community by adding construction jobs and increasing access to jobs.

CTA is preparing an Environmental Impact Statement (EIS)

CTA has been evaluating the project alternatives and is preparing a Draft EIS, which will analyze the potential positive and negative environmental impacts of construction and operation of each alternative and will propose mitigation measures to minimize potential negative impacts.

RLE Project Alternatives and Potential Impacts

CTA is evaluating three options for the Locally Preferred Alternative along the Union Pacific Railroad (UPRR) tracks including an option within the existing freight right-of-way (ROW Option), an East Option, and a West Option. CTA is also evaluating a rail alternative along Halsted Street, a bus rapid transit (BRT) alternative along Michigan Avenue, and the No Build Alternative. Potential project impacts include impacts to parks, property displacements, visual impacts, noise impacts, community character, wetlands, and historic properties.

Funding and Next Steps

The CTA will pursue a wide range of local, state and federal (New Starts) sources with the help and support of the community. Once the CTA completes the Draft EIS, a public hearing will be held to share the findings of the Draft EIS.

Questions and Comments from Meeting Participants

- 34th Ward Resident: What part of Halsted Street would be affected?

 Carole Morey: Halsted Street would be impacted from the I-57 alignment around 99th Street on Halsted Street down to Vermont Avenue.
- 34th Ward Resident: How many parcels would be affected along Halsted Street?

Carole Morey: The Halsted Alternative would impact 38 total parcels. A total of 17 are homes and the remaining 21 would be commercial and industrial properties.

 34th Ward Resident: How many streets with homes from east and west of Halsted Street would be affected?

Carole Morey: The structure would be elevated; therefore only parcels that are along Halsted Street would be affected. This land would be used for parking.

- 34th Ward Resident: Would the remaining properties on Halsted Street be facing the train tracks as they do along Lake Street?
 Carole Morey: Yes.
- 34th Ward Resident: Can a portion of the Union Pacific Right-of-Way be taken?

Carole Morey: The Union Pacific Railroad evaluated potentially relocating but based on a study they will not be relocating. Therefore, we were left with the East and West Options.

 34th Ward Resident: Does the Union Pacific Railroad Alternative require taking more homes?

Carole Morey: Yes, this alternative has the most displaced homes.

• 34th Ward Resident: What about the Michigan Avenue Bus Rapid Transit Alternative? Would you have to widen Michigan Avenue and take more properties?

Carole Morey: No we would not need to widen Michigan Avenue.

• 34th Ward Resident: Is the number of affected parcels based on occupied or vacant properties?

Carole Morey: The count includes both occupied and vacant properties. When we go back out to survey the land we would determine how many people would be displaced since that is important.

• 34th Ward Resident: Regarding noise mitigation, would considerations be taken similar to O'Hare?

Carol Morey: CTA is required to meet FTA's minimal noise level. CTA would try to minimize noise by using a specific type of structure. If that does not meet the requirement, then CTA may assist residents with getting the proper home insulation.

 34th Ward Resident: Can the community impose a quiet zone; would CTA assist the community in getting it?

Carol Morey: I don't know the answer to that question.

 34th Ward Resident: Would structure be at street level? Would traffic be affected?

Carol Morey: The structure would be elevated. Traffic would not be affected because the train would run above the street.

- 34th Ward Resident: Would there be parking available at the stations? Carole Morey: Yes there would be park and rides available at the stations totaling around 3,100 parking spot.
- 34th Ward Resident: How many homes would be affected along 111th Street because of the park and ride? The main concern is safety. There could be an increase in break-ins.

Carole Morey: Please place all your concerns on the comment cards. We will take it into consideration.

 34th Ward Resident: To avoid homes and businesses being affected, why the train can't go down I-57?

Carole Morey: The route has to go through the community in order to have a positive economic impact.

• 34th Ward Resident: Look at how long the train has been going through Englewood with no economic impacts.

Carole Morey: We are noting the concern.

 34th Ward Resident: What types of business would come into the area because of the RLE Project?

Alderman Austin: Small businesses are encouraged to come to the area. I would rather see a multitude of smaller businesses rather than a big box business. This would be great for us to create business.

• 34th Ward Resident: Would the Halsted Alternative and the East/West Options be the only options?

Carole Morey: So far they are our primary options. If you feel like there is an alternative we are not considering, I encourage you to fill out a comment card.

• 34th Ward Resident: Has CTA considered placing the line down the Bishop Ford?

Carole Morey: In order to have an economic impact, it has to be brought through the community.

- 34th Ward Resident: Time Frame When would an alternative be chosen?
 Carole Morey: Hopefully in 2015. Further engineering would have to take place.
- 34th Ward Resident: How would the alternative be chosen?
 Carole Morey: After the FTA approves the document to be published, CTA has 30 days in which people can comment through a public hearing.
- 34th Ward Resident: Would there be permanent jobs with CTA? How many jobs overall?

Carole Morey: There would be 2,600 to 4,600 construction jobs and there would be permanent jobs with CTA.

Gerald Nichols: CTA is currently hiring. Please visit

www.transitchicago.com

 34th Ward Resident: Would federal and private funding be able to cover the project?

Carole Morey: Federal and private funding won't cover the entire cost of the project. State funding is also needed.

• 34th Ward Resident: How would the private consumers be affected? Would bus fares increase?

Carole Morey: CTA does not use fares to fund capital projects; this is a capital project.

Follow Up

CTA will keep communication lines open and consider issues discussed during this meeting in the upcoming Draft EIS.

Sign -In -Sheet

June 19, 2014

Name/ Tittle	Home / Business	PHONE	E-Mail
	Address		
1. Mary Clano	11558 50 Mayon	723 468-0667	
2. ROOSEVIAT + CYNTHA CREEN	105055, GREENST.	7734290471	bxerswife OSK globelast
3. MORDEC A; FUNCHES, JA	11321 So. STEWART AU	7-93.468.5466	
4. Gary Mires	13857 5 Nouns	773-744-48ce1	Convers 718 yohrs. Com
5. Wendy Scoth	1803 S. Justine	773 909 8641	savanahum@yaho
6. Willie Patter	88355 S. Kalstal	708-372-7037	
7. Ellew Dotson	11201 S PEDRIA	773-568-2340	
8. Martha Burchett	11442 S. Emerala Am	773-995-0726	
9. Paist Keesely	1/429 S. Epperald Are	713 9280380	
10. The Skatter	11346 Lessia ST	713-568-9747	·
11. Sha Lek	12837 S. Peria	773-895-5021	lenalle & Cattin
12 Xeslie Harris	2456 W. Marquelle KS	713-538-6578	LHarris 1074 Egmail. Com
13. Connie Tinnac	,	773-468-7476	
14. TANYA HICKS	101 19 S. Green	773-771-343	<i>[</i>
15. William Jones	10783 S. Peoria	773 675-0707	Willy 483@x/ahoucon
	1087 W. 108P	773-957-8238	U
Ŏ			

Town Hall Meeting

Sign -In -Sheet

June 19, 2014

<u> </u>		<u> </u>
Home / Business Address	PHONE	E-Mail
10501510RmAC		
10846 S. UNION	7737854572	
11355 S, RACINE	773-468-1612	
10641 S. RACINE AND	773 4/6-5397	7
11530 Se GREEN ST	773 460. 2913	
956 W. 115 TH ST.	773-821.8404	
105/8 S. HORANGI	223. 568- 8984	
1/3/3 So Peoria	773-568-0828	
15859 Lecloire Ave Apt C211	(773) 432-0105	
10159 S. Halsten St.	(773)239-3032	
10040 s. Eber Mart	773556-5636	
10816 S. Parnell	77-264-8394	
10736 S. Normal	173.6/6, 933	
914 W. 11941 ST. Chgo. 60643	443 · 566 - 5532	Mattisonivory 1 e/ hot mail. com
10952 S. EMERALL 60628		mrscason 03050 Sbc global. net
	Address 105015 NORMAL 10846 S. UNION 1/355 S. BACINE 1664/ S. RACINE AND 11530 S. CREEN ST 956W. 115TH ST. 10818 S. HORMAL 15859 LECLOIRE AVE APT CZII 10159 S. Halsten St. 10816 S. Parnell 10816 S. Parnell 10816 S. Parnell 10816 S. Normal 10816 S. Normal	Home / Business Address 1056/5 VORMAC 10846 S. UNION 773785 4572 1/355 S. BACINE 773488-16/2 1/64/ S. RACINE AND 7734/6-5397 1/53= S. CREEN ST 7736658913 95CW. 115TH ST. 973-8218404 1/3/3 So Peoria 773-568-0828 1/3/3 So Peoria 773-568-0828 1/3/3 S. Hafsten St. (773) 239-3032

Town Hall Meeting

Sign -In -Sheet

TO AATT TTOOL IATO ATTICE	DIDIL III DILOV	O CALLY	
Name/ Tittle	Home / Business Address	PHONE	E-Mail
1. Oelester Burton	10500 S. Nomal AVB		
2. BEVERLY MARTIN	10605 S. PEORIA	(123)881-3/20	,
3. Land Dixsun Brow	10824 & Holsted	773 9284318	Cd Asonley 21 Sheg lubal,
4. Melissa Williams	Jeinal Inc Chicago, IL 60616	312-738-0500	mwilliams Dtringling Con
5. Brenda morgan	10635 So. Racine	773-575-1139	
6. LARRY AMBERSON	11026 5 EMERAID		
7. Jim Murrell	12231 So. Normal	773-785-7334	
8. BRENDA PRILE	12107 S Egglostor	773-468-5667	
9. St. alvin Jones	727 E. 111th Aera South	773 - 507 - 3711	
10. Andru Andr	11439 So. May	773-991-0522	
11. Keum MeDonnes	10901 S- HORMA	113-908-1869	
12 Joann Curris	122305. CARpenter	773 573-4489	
13. JOHN SOU	149 WEST 1/5+1-ST	193)785-6067	
14. Levelyn Woodard	946 W115-th St	773-928-7(45	
15. Marie Grebert	209W109P1	973-785-7546	
16. Vanessa Griffin	12005 S. Stewart	773-676-6235	nessag27@ yahoo.com
			_

Town Hall Meeting

Sign -In -Sheet

Name/ Tittle	Home / Business Address	PHONE	E-Mail
1. Tonx & Virginia Harry	9814 Si Green St	793-445:4481	djr12@2H.net
2. Daisy Kin	512 W.115 St	773-995-5061	4
Fessie Esterson	516W.115 + 5+	773-785-9860	7
4. Alfredo. Leadock	1043/ So Parnell	773-233-9387	
5. Toyce Kelley	18708 S. Sargamon	773-995-034	
6. ATTRES BROADWAY	110315 MORGAN	773/821-5369	
7. Marie Jeffries	11629 5 Janaro	773-732-5941	
8. ARTHUR MITCHAM	10947 5. NORMAC	773-468-4-903	
9. V Matthews	1124 Emerala	7736609337	
10. PATRICIA MCCAIN	11806 Su. LASALLE	17	
11.R.fd Herne	521 W.111 #St.	7734688776	
12. EI MER HORNE		(/ //	
13 CLANDIK Steepart	1/4/2 mongos	773-785-1818	
14. Ricco Coleman	[18195. NORMAL	773 995-8650	
15. EARMON DAUSS	11610 SO. Add St	773-677-1519	
16. NEAL COLEMAN	1238 W. 102ND Pl	773-445-0978	

Town Hall Meeting

Sign -In -Sheet

TO AATH TIMIT TATAAATH			7 1 / 9 2011
Name/ Tittle	Home / Business Address	PHONE	E-Mail
1. ROSIF HENDEVSON	12225 CARPENSET 4225 W. 177 12	7082283483	
2. Brandon Maone	4225 w. 177th	773-732-8982	
3. ADTOINETS MALLER	11705 SO. BIZABOTH	473,928-522	
4. Layert & Viola Shaw	10640 Saggeston	113-185-5447	
5. Robert B. Mary	1649 So. PEOR 19	113-416-8487	
6. Edward Taron	350 W. 109th ST	173-764-509b	
7. PERRYJONES	10615 SO HALSTED	713294-JSFE	
8. Eunice WAller	11701 S. Justa	708 227-709	
9. annette tain	727 W. Vermont	773-370-1116	
10. Se aline Daris	143W.1044+51	773928523	<i>j</i>
11. DK Angels Scott	1376/04S	773 9/9-572	2
12. Lynetta Jones	10456 S. Normal	773 9/9-572	
13. Constance Coleman Role	11406 S. Parnell Ave	773 995 5143	
14. Threneel W. Johnson	337 W.113 thst.	312.678.9167	
15.			
16.		-	

10WII Hall Wiccuits	Digit ill Diloct	O CALL	2 1 2 5 2 V 1 T
Name/ Tittle	Home / Business Address	PHONE	E-Mail
1. Chiften Holliday	11036 S. PARNEIL	7.73 744 3517	
2. V. MASHINGTON	10220 S. PARNELL	773-785-2087	
3. (Cavanesse	1157 S Province	708-846-3188	Enparte 130 3BC
4. Region Kant	11437 S. E mereld	773-660-8571	RPK1948@WOWWAX
5. Sen an alegia	341 Wash 116th Street	773 386-15	5-6
6. Lype the M Roberts	11441 So may	7B)468-2899	Lynethe From K DSlocy to bal : NET
7. PAITON Locar	2016 if 80th 57	773-629-12299	alter Lange or miles
8. Possie megel up	875 & 99th St	773-447-0313	Cinds construction Costs Mer
9.	·		
10.			
11.			
12.			
13.			
14.			
15.			
16.			



Appendix E Open House Sign-in Sheets





	NAME	ORGANIZATION	ADDRESS CITY, STATE ZIP	PHONE	E-MAIL	CHECK HERE TO ALSO RECEIVE UPDATES ABOUT OTHER RED LINE PROJECTS
1	STEVEN BARRETT	BLACK CONSTRUCTION ALLIANCE	340 NASSAU ST. Parle Forest LL Gottes	815-596-0900	STEVEBALLETT. CEORGANL.	m /
2	JACOB E. PETERS		2722 W. BELDEN AVE #IF CHICAGO, IL GGG47	773 870-1787	incobe. pelersegmailecom	V
3	ANTOENE THEREN		143-151 8.1125 SARCA	(773) 620-0585 -	DE/310 /4/60 con	
4	Lille Myhammad	AVE Block MUB	11220 S. VELNON GOBAS	821-8412	littiemupouwas	
5	JOANN WAKEL	100 place	348 W. 100th P/ 60628	773)928-320		V
6	C LEWIS	/	10659 S. Normal Age			
7	Mike Moore	Construction			m.ke masre & clark chicago com	
8	LATONYA MICKENS		11311 S Eggleston	773-97172	96 Imickens 8135e yah	oo.con
9	Sharon Pincham	West Chesterneed Comm Org	9313 S Webash	713-264- 9801	Sharanfinchan @ gmail: COM	
10	HERMANROSS		11119 S. VERNUN			
11	Alon to Anderson	West Chester Field	9 336 So. Midligan Av	9686 9686	alontomata you os. con	
12	Eugen Roger		10763 So. SANJAMIN	773.81.834		



	NAME	ORGANIZATION	ADDRESS CITY, STATE ZIP	PHONE	E-MAIL	CHECK HERE TO ALSO RECEIVE UPDATES ABOUT OTHER RED LINE PROJECTS
1	Jashe Hardy		10214 S. Eggleston	7732383468		
2	BENNEL BLACK SR		2306 ORCHARD	104-388-471	3	
3	B. Wheeler		136 WHOTEST	773-434-945	3	
	Paula Fiendon	TYLIN	2005.WACKER	31277728	48	
5	DANDLEN	TYLI	200 S. Warker	3127772856		
6	Ohery July 507	P.CZ	1333 5. CORPS 260891	773.846		
7	Anand Patel	IDOT		847-705-4677	anand patel eillinois gov	
8	Shirley M. Evans	ResideNT	92425 Wabash	773 568-1326	shirtegevans asbeglobal net	
9	ADTOINETTE MCALUSTA	SEROS COSTOR	11705 S. ELIZABETH	(7)3)928_	Chescal cart	
10	7 Colbert		11515 RACINE			
11	0		11515 RACIAL 251 W. 106th St. Chicago IZ 60128	0263 043 - 864	Sampetties@gmuil.oo	m /
	HENRY TAYLOR	MEDIA ONE	HAT CHUIC	73-221	HTAYLOR O HATAYLUR MOW, CO.	y V
	1	THE MY THE WIT	15/36		HATAYLOR AND COICE	wy



	NAME	ORGANIZATION	ADDRESS CITY, STATE ZIP	PHONE	E-MAIL	CHECK HERE TO ALSO RECEIVE UPDATES ABOUT OTHER RED LINE PROJECTS
1	MARINE Eggles +ON	Resident	735 W 115th St IL 60628			
	Pavid Kralik	Metra	547 W. Jackson Blvd. 60661		Akralik@metrarr.com	
3	George Krupe	Parsus	10 Joll River. S. 60606		george. Kings & passons coe	, /
4	Kendra Smith	CMAP	233 S Wacker Dr. #800 works		Ksmith@Cmapillinois.gov	V
5	Cardys Drummone	Resident	9412 5 Pany			
6	ShawN GOWDER		7533 S WINCHESTER	757-9709	,	
7	Decota ce, Imingto	Res. Long	11543 5. 4hroog		duilminsten ashe Tldy	, ~
8	Betn Eckerty	Rusident	13208 S Exchange		betheckerty enotmail.	V
9	Penda Galbers-Kyles	WCCA/954Pup	9230 to Indiane		MSNADA@ComeASTNET	1
10	ELGIN TOWNSLAND	RESIDENT	143 W 110th S1.		SORRY 3012 BYBHOU. COM	V
11	PHEENA CREDIT	RISIDENT	1002 W 108 5+		Cheenageeacheom	~
12/	Delas den	RECED DI	11735 S VALE		Delores, DN & SMATI	



	NAME	ORGANIZATION	ADDRESS CITY, STATE ZIP	PHONE	E-MAIL	CHECK HERE TO ALSO RECEIVE UPDATES ABOUT OTHER RED LINE PROJECTS
1	GERALD DOLES	CAPITAL.	P-0. 13-x 654 LAGRAGE IC 69525	708	G DOLES (Q) WESTBACOK COPITAL.C.	hh /h
2	JOHNNY CAVERS		CHICAGO II 60628			
3	Alesia Hushaw/williams		349 W. 994 Place Chiego, II 60628	713-568	ashzesheqlobel ne	4
4/	Rou flavty Ir	USOC	4455 5. King M.	273285.48	5 surbova 1015 Dyalu	ROTH
-	1	FTA			7	
6	MARGUERITE SACOPS	PCR/ OHTGOFFARMER /LAC MARKET 901 Ward		708510 8477	@ yahoo .com	Y85
7	Wayland Johnson Jr.	99h Ward Republican Committoria	11340 S. Ponific Ar. 2ND Fl	773 416 1503	@yahoo.com waylandj ZOsbeglodalinet	
8	B. EARL AGNOW		10505 S. Colonet	777 - 785-274	BARNESEALIGISTAS abula	5
9	Robyn Grange	Office of Cong. Bobby Rush	700 E. 7976 St. Chicago 60619	713-224-6500	robyn. wheelergrange e mail. house. sov	
10	Clareval Williams				CLARENCE GGO	
11	MICHAEL LA FARGUE	Community Assoc	9327 S. MICHIGAN AVE		MLA FARGUE 10 GMAIL. COM	_
12	L W INFIELD		Stid ELLIS	(713)3742665		1



	NAME	ORGANIZATION	ADDRESS CITY, STATE ZIP	PHONE	E-MAIL	CHECK HERE TO ALSO RECEIVE UPDATES ABOUT OTHER RED LINE PROJECTS
1	Donell Randle		10812 S. State St Chiacogo	928 2149	don. roe 44@ gmail.com	
2	Edward TARVER		350 W-109 H ST. II. 60678		ed the RVER HOTHAIL. COM	~
3	CEDRIC BELL		1250 W. 115th place, chiqo. I'. Gold.	3 773 -239 2331	CEds1972AGMAIL.COM	V
4	Charon Bell		//	//	Sharon bell 120 e coment net	
5	PATRICK MCGEE		91433 5. INDIANA AVE, CHI., IL ba	9 264-1176	~	
6	Donald Miller		733 E 84PL	4546458	Lean	2
7	Samuel Steach an	DCP	212 E-958+ Chi.	773 928-7026	sstrachantag esbeglolafinet	~
8	Cost Simmons		10857 S. Steen Clyo 16 G0043	7735684608	Crotal Simman @ a Holchews	
9	MarkAssam	FTA			make assam polot go	~
10	MICHAEL SHERLEY		347 W 99 TH PL 60628	(73) 2545	MIKE-SHERLEYE GUBAL.	
	BRENDA TAYLOR	11/	12 229 S. La fayethe Ave 60628	3.0		1
12	Robert Word law	Chad Jobr Garal	29 E. Madison Stacet	252-6468	bob ecic. Net	V



	NAME	ORGANIZATION	ADDRESS CITY, STATE ZIP	PHONE	E-MAIL	CHECK HERE TO ALSO RECEIVE UPDATES ABOUT OTHER RED LINE PROJECTS
1	J THOMAS		10222 S, 14/5/4	777	STAHOMASISSS	**
2	M. Elem				2	
3 -	Jerome Fleming		122 E 104" pl	6338132		
4	James Northern	150	117 Pheasant A	343.0923		
5	Kay Simmons		113625 Bishop	_	Kell. 8 DR Jahoo, con	
6	Erika Sellke	Chicago Park District	1/3625. Bishop 461 H PairVanks Ct	312 742 5389	erika. sellke echic ago park district. com	
7	Greg Osborne		1846 W. Superior		gosborne Gepsteinglobal.com	
8	Lou Tupover	VIUC	1201 W Neveda Clarger 61801	217/972-2447	lotura expillinois, ede	
9	carrelius Baje		1110 SINdina			
10	Calos Estes	Prologue	134 TH Vernor	312-804-3751	Carlos estes egrail-com	
	GWEN MCCURDY	J.	10338 S. PRAIRIE	173-203-5522	GYM 1211@ATT. NET	1
12	Ann Washington	Chizen	109TH + LOWX		aceronwashin, star Dana	1



	NAME	ORGANIZATION	ADDRESS CITY, STATE ZIP	PHONE	E-MAIL	CHECK HERE TO ALSO RECEIVE UPDATES ABOUT OTHER RED LINE PROJECTS
1	Iyar Studenker		6165 N. Wathrop Ave #21/ Ch. cayo. IL		igorst 3@ hurmx; 1. com	V
2	Jackie McDonald		9906 S State Street Chicago, Il 60628		Mack 27_ 20000 yatoo	V
3	Miranta Margan	L.1.C	13072 S. DREXE / AF Hg FL 60827	708-201	Whilem Morgan 53@gail	
4	Carlos Nelson	Greater- Auburn-Gresham Development Conn	7901 Se. RZEINF Chyo IL 60620	773 4833696	enelsonegagde. Deg	V
5	CHRISTING DUNBEY		9758 So. EGG loston	239-5283		/
	TJohnson,	40	149 WEST 115th St.		TAM JOHNSONA KOGGMAN LCU	
7	CHESTER Wilson Le	Althempal Austin	501 West 11/4/1 St	173 928	CWILSUNG CHI of CNIONS.	
8	MARIA FOWLER	71.07.1	10210 S. EgglesTON	773-	MI-UNI ez 128@ JAhre Coa	V
9	Michael Scott		18 E. 915+ Street	948 9545	Michael Michael 1500	0
10	Brenodan Hope		73395. Chapped AVR	(108) 104997	BIHOPE 7339@6.	
11	Rev Alice James	Block Club	10 Box 208 471	773 568-0195	alice hi 19 @ gmail. com	
	TOMMIE HEDIOUS		11834 S. PRAIRIE AVE	113 84-5531		



	NAME	ORGANIZATION	ADDRESS CITY, STATE ZIP	PHONE	E-MAIL	CHECK HERE TO ALSO RECEIVE UPDATES ABOUT OTHER RED LINE PROJECTS
1	ELI Washington	China - and	SOI E 90 PI.	773-631- 3958	Shesterfield	
2	Lais Lance		105/3 5 Calmet			
3	nany Chyles		10501 S VERNON			
4	Roberta Walker	Citizen	11701 S. State # 209 Tagles - 5	847-900-		
5	Deburah Bates	citizen	9750 5. Eggleston			
6	Zach Goldhammer	South Side Weekly	1210 Hyde Park BIVD.	617-460-1165	Market Committee	
7	Rochel Schwtok	South Sickerkly			rschastok Quehicaso.	
8	Romala m Burden			73 750 -569	Inwsep (geypose	
9	Patricia Smith	DOP	The state of the s		pasmith Ddepchi	. /
10	GENA SMITH	-	312 E 11/TH ST	~		0 -
12	Edick Shower	_	110335. Parrell	713 264-43a	E- shower & all ,	
12	RobertBARCLAY	NEST CHESTERFIELD	9193 S. BURNSIDEA	779563721		



NAME	ORGANIZATION	ADDRESS CITY, STATE ZIP	PHONE	E-MAIL	CHECK HERE TO ALSO RECEIVE UPDATES ABOUT OTHER RED LINE PROJECTS
1 Rosemany Wyche	Concerned Cotizien Resident	322 W 101 88			
2 Leslie Bauce	ResideNT TCA	1029 6. 130 Th	995-6300		
3 Janes Wood for	Pegg deit	9936 yoli	568.6183		
4 LILLIAN BRAGES	Citizen	9635 S. YALE	773 821-1095		
5 JOHN KENT	J. RKENT CONSTRUCT	1	773-994-0999	SUHNKENTIOGREADLCON	~
6 Matthew Walker	Citizen	11167 5 Verwaw	(312)	MATWALKERBO GOLGON	J
7 Annette Cain	United Neighbor	727 W. VERMONT	1116		. /
8 Geraldine Baldwin	increased citizen	11118 50 Peoria	(13) 928 21	11 N/S	
9 WILLIAM COOK	CEC CONST. Co.	429 E. 915 PLACE	773-339-	WILLIAM COOK 52340 SBCGLOBAL, NET	~
10 Willia Mekenzie	Citizen The Endeled	10608 s. wabash	773-928-09	2 wllrd mcknz@yalia	· V
" Melvin Thompson	The Endeled Institute	1947 W. 95th Street	312-545-676	methousements & hours	e'4 /
12 LEON JACKSON		10540 S. LASHIE	773-928-1120		



NAME	ORGANIZATION	ADDRESS CITY, STATE ZIP	PHONE	E-MAIL	CHECK HERE TO ALSO RECEIVE UPDATES ABOUT OTHER RED LINE PROJECTS
1 MARTIN WILE	CSS .	108255. PARAJE V	928-537		V
2 DOLORES CHESTNUT	Gether Roseland (F Wall Block Out Coally	10522 S. VERNON AU			1
3 Margaret MCDONALD	Wec	9405 S. CALumst Ava	773-468-3528		
4 Arlene Fihols		11329 S. St. Lawrence	773-821-1637	AEchols1979@gmail.com	
5 mar Braggs	1 24	9635 SYALE AUL	773-82-1095		
6 Sylvin y Jones	Friends of the		773-368-099		
7 KEVIN PRINE	CTA BOARD	3113 W. LAWRENGE NO. #B462 CHIC. 60625	773-368-7313	KIRVINEQTRANSTICHICAS, CA	n ~
8 PROSEMARY DEAN	TCA Health	11139 SKing Dr	773510256	_	
9 Austid Toylor	8	3414994 Place Chrayo, Ell	777.408.5960	anklia Laylor 415@ Vahar.com	
10 MACY JOHNSON		346 W. 1015 Street 60628	131.35.2-1		~
11 Joseph Johnson		346 W. 10/or Street 60628	773-2645 984		V
12 Jelus Calenn		134 E. 117 PL 60628	173-464-65		C

24)9 RAVBURN BUILDING WARRINGTON, DC 20515 (202) 225-0773

DANTE SAWYER

DIRECT REPRESENTATIVE & CHEAGO OFFICE MANAGES

CONGRESSWORAN ROBEL KELLY, ILOZ

DENNE CONGERISSAVOIAN KORIN L KELIV, ILO2
SEV PLAZA DEVE



Palmer Park Gymnasium Tuesday, May 13, 2014



1	NAME	ORGANIZATION	ADDRESS CITY, STATE ZIP	PHONE	E-MAIL	CHECK HERE TO ALSO RECEIVE UPDATES ABOUT OTHER RED LINE PROJECTS
1	CARL JOSZEII		CHICAPO GULDE	7855784	MHEL JOSSEIL AT	
1	Liga Granadas	WGBO TV	541 N. Fairbanks	312- 4946483	(granadis Qunivision ine	7
7	CVATHA ANDERSON	Community Community	9336 S. Michigan	77?	celaine 1082 ad com	1
	GUGNENLYN RICE	Ų.	8600 S. Resignie AVE	737 488-0590	gmrch- GAOL COM	V
	Peter Taylor	Friend of the Mujotaphota BCHA Friends of Micconie	9600 5 Prairie ave		phtyler 27@ Concent not	-
3	MillE OVETZ	Friends of Miccour	62 2 915 since	317-880-7572	SNEW OMIKEONITE. OKS	
7	EVERET RICE		212 5:109+4	773928-032	1E109PRDACK.COM	
8	Sorathan Samuel		7245 5. Phillips #3W	(773)530-7560	jonsamuel 32 oyohoo.com	V
9	Alva Earsery		11021 VERNON 3			
10	Christma Horde		1520 W 9942 St		cm horde@col.co	om
11					DESTAZOSPOL	acon
12	Jenny La Farque	Westcheskifield	93275 Michigan	773-255	ilafarque 8/e quail co	



	NAME	ORGANIZATION	ADDRESS CITY, STATE ZIP	PHONE	E-MAIL	CHECK HERE TO ALSO RECEIVE UPDATES ABOUT OTHER RED LINE PROJECTS
1	Lettye W. Campbell	WCCA	9428 S. Michigan au 235 E 187 ST	173/264		
2	Wille Corta	CARTERS	235E 157 ST HAUGY, LL	7/35/9//8/		
3	Tommie Lindsex og		56 was + 99th SI			Sanday @
4	Mancy Wimberly	PUSH	105315, Calumet Ave	7900	concerned Community	g mail.com
5	Georgia Bonner	104 th Green St	10423 S. Green St			
6	Eleanor Banke	10505 D. Clar		n13 785 21	4	
7	Jee & Hord	355W 99th PL.	355 W CG+1 PL	773 468-2932		
8	Clance of Along	355 W99HP1	355 W 99+1 PL	173		
9	William Arken McGee		10424 S. FORES 7 60638	785-6893		
10	Quandicize Edwards	9th Ward Alderson	34 E 11247 PI	785-110U	gwanchaize edwards o Cityofchicago org	
	Phyllu Johnson	WCCA	9400 S CALUMET	773-610	PJ 9420 @ GMALE	
12	1					



	NAME	ORGANIZATION	ADDRESS CITY, STATE ZIP	PHONE	E-MAIL	CHECK HERE TO ALSO RECEIVE UPDATES ABOUT OTHER RED LINE PROJECTS
1	TERESA BARbo84	Alderman Tohn Bpe	3522 & 106464 .	73/21-1999	Barbostan singokchon	
2	John than Surmon		10731 S. Eggloston		Junathan Suaren 1955e yd	
3	Hulda Swar		310 hast 107 st	273)568-5595		
4	Toni Stith	Nune	1829 S. Biship	773/940		
5	Anita Bridge	community resident	10418 S. Eggleston	773)580-1121	abridge 1121@gmail.com	
6	DORA Engram	Lify dale First Bicho	A 17230 S. PERMY Au	713-928-1823	d. Passeme Sheyls ballas	
7	DAWN HACEY	VILLEGE OF RIVERDA	157 W. 144th		Appropriate the second	
8	LOURDES SOLORZAND	HACIA	8236 Highlante Court ORLAND PARK IL 60461	(713)4/47-553	abulcy a vinuage of rive CANHACTE Egmail. CON Chantle Tempolation	
9	Ora 7/0yd		9746 & LéglestonAVE		Orgalogo AMENIROH.NET	
10	ANGELA CONNER		10018 S EBERHART		AYCONINER@SBCGLOBAL, NET	
11	Dr. Carmen Palmer	9th Ward Greeter Risdand Community Coalition	10552 S. Vernon Chyo, II. 60628	473-185-8532		
12	C. HUNT		9942 SO WENTWORTH	773-468-511	y	



	NAME	ORGANIZATION	ADDRESS CITY, STATE ZIP	PHONE	E-MAIL	CHECK HERE TO ALSO RECEIVE UPDATES ABOUT OTHER RED LINE PROJECTS
1	Lettin Lewin		9253 S Eggleston Chicago, St. 60608	123-238-505		
2	Truy Dicker 2		1328. w-1095+ chas I4	771		
3	Adam Eichenberger	Pace	SSO W. Algonguin Rel Addington His	847-228-2471	Adam eichortego @ Pace Bog. win	
4	Zetta a. Wite	Vest Chester fild	9440 S. Michefred all 5122 5 Unio(5.14 Abe	773-264-8950		
5	Alexander Wikstrom	0	5122 S Variets Ly Abc. Chicago, IL 66615	(417) 664-6724	awiks from Quchicago.edu	
6	Deborah Pierce	CTA	11 EnsT 103 of Pl. Chao IL 60628	113-4684771		
7	BEHY JONES	992T Block	9921 s. Yale	773-468-4019		
8	Churlean Preston	11201 Sc. Sunganon	11201 So- Sangemon	713 - 291-09:	y raspborywater647 gya	loo. Cum
9 2	Alzonia EStes	10437 S. (-1een				4
10	Siller Coleman	435011055T >	#3 60624	773-5L8-77A		
11	WILLIAM BOXTER	250W106Th ST	60628	773.564.2009		
12	Rev. Alvin Love	Lelydale First Baptist	649 W 113 1/2 Cgu, IC 60628	773-785-8623	Revhur @MSN	



	NAME	ORGANIZATION	ADDRESS CITY, STATE ZIP	PHONE	E-MAIL	CHECK HERE TO ALSO RECEIVE UPDATES ABOUT OTHER RED LINE PROJECTS
1	SAM FORD		11518 So. LASALIE		Summiczze ypHow en	ų
2	Jeanette Slone	None			Islane 6 esbealobal	inet/
3	Jon Evans	Renke File Member Active Transportation	Chicago, Il 60628-6014	773-821-8142	Jslone 6 Esbealobal Jkur 96 3827 orde global ner Jke nerodowny g 110 arring JKE II 196 or hormodicom	
4	Charles & BROWN	Resident	12 WEST 115th ST	773 213-6185	Creole Stubbe Egahoo. Com	~
5	VICTOR TACKSON	RESIDENT	9912 So. YALEAUL	773 5681763	Vicjac 2001 @GMAIL Com	
6	Dliver Swan	4 11	310E 10745	7352855%		
7	Jackie Jones	Juckie's CDE Service	3070 € 7946ST	773 612 434	Jackie Jones 3020 307	
8	Mildred A. Murry	Resident	12426 S. La Salle	773-821-80	57.	
9	Marlene Harper	Resident	441 W. 110th St	773-264-1696		
10	PEARLIE Spells	Resident	10527 S. KING Dr	173-660-1999		
11	ROSie BAXTER	Resi DeNT	250 W. 106# ST	773-5642009	8 876184 @ gmailem	_
12	Tyle Havis	Resident	10919 5 Eberhart Stlower	773-995-9851	taylees & homail um	



	NAME	ORGANIZATION	ADDRESS CITY, STATE ZIP	PHONE	E-MAIL	CHECK HERE TO ALSO RECEIVE UPDATES ABOUT OTHER RED LINE PROJECTS
1	ERMA Williams		318 W. 112Th Street Chow II. 6062Y	193. 264.7860	egu @ alt. net	V
2	Mott		118375INDIANA			
3	HAME SHAKER	Block CIVB	11837 SINDIANA	773-	hshakiR 45@aff	(NOT
4	DORIS MARTIN	GoldenGATE HOME QUINER ASSC	13207 S. RHODES	(73) 821 - (874		
5	Ernestine Alexander	1081 Parne LE BLOCK	10845-50 POINELINE	773995° 577/		
6	BEVERLY MARTIN		10605 S PEDRIA ST	11112		
7	Rhychell Barnes	Progress Center for independent	7521 Madison St Forest Park, 11 60130	708-689-1381	Baines@ProgressCilong	~
8	Julie A. PAKE	RETURN	345 W99Pl	7735683	TEO Lady SULLET WIN a yahoo.	18 V
9	Danif & Pat	DETINE CTA	3\$5. W. 99Pl.	773-5693760		
10	Donald M. Branch		11607 S. Peoria St. Chicago, IL GOG43 1244305. Perry Ave	773-568-1984		
11	Rosa PLedger		0490 , IL 60628	773-568-7301		
12	BARBARA LEE	99th St. Block Club	40 wast 99 th St Chyo 60628	773.468.824	,	~



	NAME	ORGANIZATION	ADDRESS CITY, STATE ZIP	PHONE	E-MAIL	CHECK HERE TO ALSO RECEIVE UPDATES ABOUT OTHER RED LINE PROJECTS
1	RE-C/Binso	REC	15 E 112 PL	708.8623689	R. C. J. 314186 Capl	Con
	KAREN WIONES		10314 5. VER, NON	773 454-1984	KJONES7208@GMAIL.C	<u> </u>
3	Caroly L. Beaslan		11315 Jo. Green St.	708259-2738	Clarkson 1123 Cholman	l.com
	Jania Foney		9430 S. Calumet	773-264-7085		
5	Nicholas Forey		II	И		
6	K Riveri	Sen Jims			3 brossia pur	times
7	Sharon Cook		7988944ST, Chap, 16 box	by 773-84684	1	
8			U'			
9						
10						
11						
12						



	NAME	ORGANIZATION	ADDRESS CITY, STATE ZIP	PHONE	E-MAIL	CHECK HERE TO ALSO RECEIVE UPDATES ABOUT OTHER RED LINE PROJECTS
1	Juins Mc KIUNE	REC	10826 S. EDBRAGE (DUES	773	JULIUS & SERVICE 9/14	
2	Velvetta Young	Dep	400 0. 11/4h St. 60628	70P	yTral Caol-com	
3	KENT MERRITH.		8153 So. RHODES 60619	7	Kmerritt296yAH	DOOM
9	REAT MERRITH Regens Jens Junty	York Pence Cope			Emerritt29@YAHO BU COMMIN E GULLEW YIL 430 E G WHI COM	
5	Deanna Burell	WVON	1000 E. 874 St	336.3427		
6						
7						
8						
9						
10						
11						
12						



	NAME	ORGANIZATION	ADDRESS CITY, STATE ZIP	PHONE	E-MAIL	CHECK HERE TO ALSO RECEIVE UPDATES ABOUT OTHER RED LINE PROJECTS
1	MichaelScott		18 E. 91st Street	773 949 5545	Michael Michael 9506	Y-
2	VINCEN + HOLT		122-6-104-PL		0	
3			734 N. WRUS ST.; 68654	312.513,	bplablyucHlAw com	V
4	Beyon Lynch Lawren CR Moore		P U. D Dx 87288 (hy ZL. 9228 S May		lawrence moures @ yahoa com	1
5	Dand E Raisburg		9228 S May	773.457		
6						
7						
8						
9						
10					1	
11						
12						



	NAME	ORGANIZATION	ADDRESS CITY, STATE ZIP	PHONE	E-MAIL	CHECK HERE TO ALSO RECEIVE UPDATES ABOUT OTHER RED LINE PROJECTS
1	Jehra Kuiphy		Chicago IL 60628 (hicago IL 60628 (Hidd & Emerald Cheaso IL 60628	312 402584	Wongold @ yakoo cont	
2	DARRYL Gibson	South - side Education Economie Development Sistems (Seeds)	1114) S EMERHID Chenso IL 60628	773	dARRY19, boon 25 CYALWELL	
3						
4						
5						
6						
7						
8						
9						
10						
11						
12						



Appendix F Open House Meeting Photos



Red Line Extension (RLE) Project Open House Photos

Tuesday, May 13, 2014; 5:30 to 7:30 p.m.
Palmer Park Gymnasium
201 E. 111th Street, Chicago, IL 60628



























Appendix G Open House Meeting Materials

Comment Card

Project Factsheet

Glossary





WE WANT YOUR INPUT

on the Red Line Extension Project

Name _____

Address

City ____

This project is one part of the Red Ahead Program, CTA's comprehensive initiative for maintaining, modernizing, and expanding Chicago's most-traveled rail line. CTA is interested in hearing your thoughts on the project. Please PRINT.

_____ State ____ Zip _____

Email Address						
Check here to also receive u	updates about oth	ner projects along ti	he Red Line.			
What specific commenimpacts, and mitigation		s do you have	about the Re	ed Line Extension	on alternativ	es, potential
How do you use the follo	owing parks?	(Check all that	t apply)			
	Baseball / Softball / Basketball	Playground	Walking / Jogging	Community Events	Other	I do not use this park
Wendell Smith Park (99th Street / Princeton Avenue)						
Fernwood Parkway (Eggleston Avenue between 99th and 103rd Street)						
Block Park (103rd Street / Harvard Avenue)						



Additional Comments:

Thank you for attending this CTA Red Line Extension Project open house.

Comments may also be submitted via mail or e-mail to: Chicago Transit Authority, Strategic Planning, 10th Floor, 567 W. Lake Street, Chicago, IL 60661-1465



RedExtension@transitchicago.com



transitchicago.com/redeis



facebook.com/thecta



@cta

Para informacion en Espanol, llame al (312) 681-2807 Customer Information: (888) YOUR-CTA (888 968-7282)

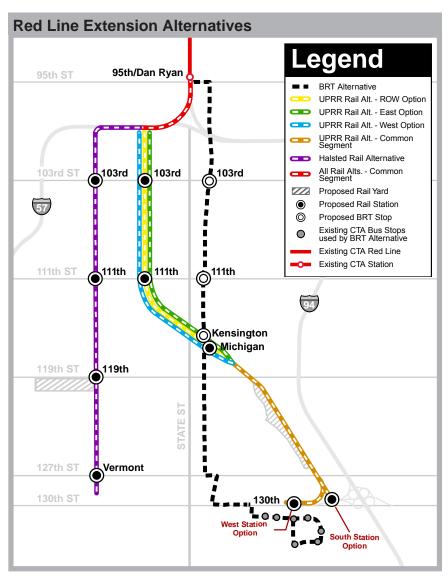






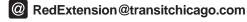
Red Line Extension: Expanding Transit Access on Chicago's Far South Side

The Chicago Transit Authority (CTA) is proposing to add major new transit service on Chicago's South Side by extending its busiest rail line, the Red Line, south from the 95th Street Terminal to the vicinity of 130th Street. The proposed 5.3-mile extension would include four new stations near 103rd Street, 111th Street, Michigan Avenue/116th Street, and 130th Street – each new station would include bus and parking facilities. CTA is evaluating the environmental impacts of three options for the Locally Preferred Alternative along the Union Pacific Railroad (UPRR) tracks including an option within the existing freight right-of-way (ROW Option), an East Option, and a West Option. A rail alternative along Halsted Street and a bus rapid transit (BRT) alternative along Michigan Avenue are also under evaluation.



Why is the Red Line Extension Project important?

- Expanded access and service improvements – The Red Line Extension would improve service and transit accessibility for Far South Side neighborhoods where transit-dependent residents currently lack direct access to rail service
- Reduced commute times Between 2005 and 2010, commute times were, on average, 20 percent longer for those that currently live in the area that would be served by the Red Line Extension, than for other commuters in the Chicago region. The Red Line Extension would save the average commuter in the communities affected by this project 87 hours per year.
- Catalyst for economic growth CTA estimates between 2,600 and 4,100 jobs would be created during Red Line Extension construction. In addition, new stations may serve as catalysts for neighborhood revitalization and help reverse decades of disinvestment in local business districts.
- Enhanced livability The improvements would also provide linkages to affordable housing, jobs, services, and educational opportunities – enhancing livability and neighborhood vitality.





facebook.com/thecta











Red Line Extension: Project Update

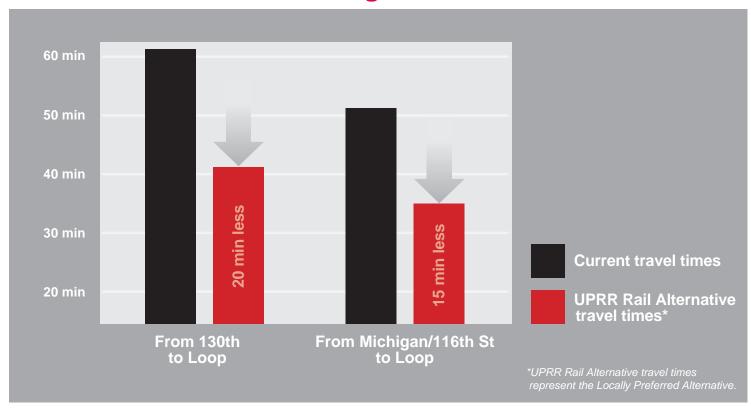
CTA is progressing on what is a multi-step federal process to secure project approval and funding. CTA has been conducting the technical environmental analysis of the project alternatives, and is preparing a Draft Environmental Impact Statement (EIS), expected to be published in early 2015. The Draft EIS will describe each alternative, explain the existing environmental setting and community context for the proposed route, and review potential positive/negative effects of construction and operation.


Following approval of the EIS, CTA can apply to the Federal Transit Administration (FTA) for entry into the Engineering Phase of this project and pursue federal funding under the competitive federal "New Starts" program. There will be future opportunities for public input as this process progresses.

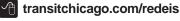
Red Ahead

The Red Line Extension is part of the CTA's Red Ahead program, a comprehensive initiative for maintaining, modernizing, and expanding Chicago's most-traveled rail line. The Red Ahead program also includes the Red Line South Reconstruction Project (completed 2013), the 95th Street Terminal Project (beginning in summer 2014), the Wilson Station Reconstruction Project (beginning in fall 2014), and the Red and Purple Modernization program (currently in planning).

Estimated Travel Time Savings













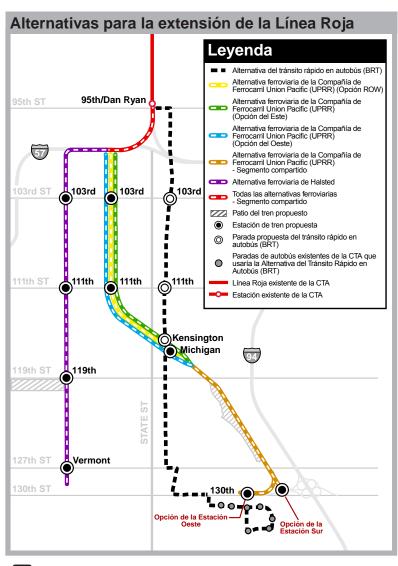






Extensión de la Línea Roja: Extender el acceso al tránsito hasta el lado del sur lejano de Chicago

La Chicago Transit Authority (CTA) se propone agregar nuevo servicio mayor de tránsito al lado del sur de Chicago al extender la línea ferroviaria más transitada, la Línea Roja, hasta el sur desde la Terminal de la calle 95 Street hasta las proximidades de la calle 130. La extensión propuesta de 5.3 millas incluiría cuatro nuevas estaciones cerca de las calles 103, y 111, la avenida Michigan/calle 116, y la calle 130 – cada nueva estación incluiría instalaciones para autobuses y estacionamiento. La CTA está en vías de evaluar los efectos ambientales de tres opciones para la Alternativa Localmente Preferida a lo largo de la red ferroviaria de la Compañía de Ferrocarril Union Pacific ("UPRR", por sus siglas en inglés), lo cual incluiría una opción dentro de la servidumbre de cargo existente ("Opción ROW", por sus siglas en inglés), una Opción del Este, y una Opción del Oeste. Está considerándose también una alternativa ferroviaria por Halsted Street y una alternativa de tránsito rápido en autobús ("BRT", por sus siglas en inglés) a lo largo de la avenida Michigan.



¿Por qué es el Proyecto de Extensión de la Línea Roja importante?

- Acceso ampliado y mejoras en el servicio La Extensión de la Línea Roja mejoraría el servicio y la accesibilidad al tránsito para los vecindarios del lado del sur lejano donde los residentes que dependen del tránsito actualmente carecen de acceso directo al servicio ferroviario.
- Tiempos reducidos del desplazamiento al trabajo Entre 2005 y 2010, el tiempo del desplazamiento al trabajo eran, en promedio, 20 por ciento más largo para las personas que actualmente viven en el área a que brindaría servicio la Extensión de la Línea Roja que para los otros viajeros en la región de Chicago. La Extensión de la Línea Roja ahorraría al viajero pro medio en las comunidades a quienes beneficiaría este pr yecto 87 horas por año.
- Catalizador para el crecimiento económico La CTA calcula que se crearían entre 2,600 y 4,100 trabajos durante la construcción de la Extensión de la Línea Roja. Además, las nuevas estaciones pueden servir de catalizador para la revitalización de vecindarios y ayudaría a revertir décadas de desinversión en los distritos comerciales locales.
- Habitabilidad aumentada Las mejoras también brindarán enlaces a la viviend asequible, trabajos, servicios, y oportunidades educativas – con el fi de potenciar la habitabilidad y la vitalidad de los vecindarios





facebook.com/thecta











Extensión de la Línea Roja: Últimas noticias sobre el Proyecto

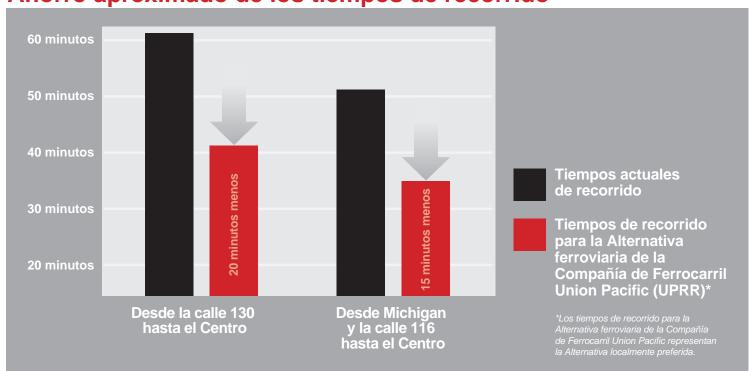
La CTA está progresando en lo que es un proceso federal de múltiples etapas para conseguir la aprobación y el financiamiento para el proyecto. La CTA está en vías de llevar un análisis ambiental técnico de las alternativas del proyecto y está elaborando una Declaración de los Efectos Ambientales en borrador ("EIS", por sus siglas en inglés), la cual se espera que sea publicada a principios del 2015. La Declaración de Efectos Ambientales (EIS) en borrador describiría cada alternativa, explicaría el marco ambiental existente y el contexto comunitario para la ruta propuesta, y repasaría los efectos positivos/negativos potenciales de las obras y las operaciones.

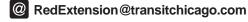
A partir de la aprobación de la Declaración de Efectos Ambientales (EIS), la CTA puede solicitar a la Federal Transit Administration ("FTA", por sus siglas en inglés) permiso para entrar en la Fase de Ingeniería de este proyecto y perseguiría el financiamiento federal bajo un programa federal competitivo llamado "Nuevos Comienzos". Habrá oportunidades futuras para las aportaciones por parte del público a medida que va progresando este proceso.

El Programa Red Ahead

La Extensión de la Línea Roja forma parte del Programa de Red Ahead de la CTA, una iniciativa global para el mantenimiento, la modernización y la extensión de la línea ferroviaria más transitada de Chicago. El programa de Red Ahead también incluye el Proyecto de Reconstrucción de la Línea Roja al Sur (terminado en 2013), el Proyecto de la Terminal de 95th Street (de próximo inicio en el verano de 2014), el Proyecto de Reconstrucción de la Estación de Wilson (de próximo inicio en el otoño de 2014), y el Programa de Modernización de las Líneas Roja y Púrpura (actualmente en etapa de planificación)

Ahorro aproximado de los tiempos de recorrido

















Glossary of Terms

The following are definitions of terms used as part of the Environmental Impact Statement process.

Affected Environment: The physical, biological, social, and economic setting potentially affected by one or more of the alternatives under consideration.

Alternative: One of a number of specific transportation improvement proposals or options.

Bus Rapid Transit (BRT): BRT is a bus service which provides faster, more efficient, and more reliable service than an ordinary bus line. Often this is achieved by making improvements to existing street and traffic infrastructure. Typically high-capacity, uniquely-identified buses are used.

Chicago Department of Transportation (CDOT): CDOT is the City of Chicago agency responsible for transportation.

Chicago Metropolitan Agency for Planning (CMAP): The planning organization for the Chicago region. CMAP has prepared the GO TO 2040 comprehensive regional plan that provides strategies for the regional transportation network.

Chicago Transit Authority (CTA): The CTA is an independent governmental agency created by state legislation. It operates the nation's second largest public transportation system and covers the City of Chicago and 35 surrounding suburbs. CTA is the local lead agency on the RLE Project.

Core Capacity: A new federal program to fund substantial improvements to existing transit lines that are currently (or expected to be in the next five years) at or over capacity. This means that trains and/or stations are overcrowded and additional service cannot be added without the proposed improvements. To be eligible, these projects must increase passenger carrying capacity by at least 10 percent.

Cumulative Impact: The incremental environmental impact or effect of the project when added to the impacts of other separate past, present, and reasonably foreseeable future actions.

Environmental Impact Statement (EIS): An EIS is a document that evaluates the economic, social, and environmental effects of a major proposed project. The National Environmental Policy Act (NEPA) requires an EIS to be prepared when federal funds are being sought to fund all or part of a project.

Environmental Justice: Environmental Justice is the fair treatment and meaningful involvement of all people regardless of race, color, national origin, or income with respect to transportation planning and decision-making processes, per Executive Order 12898.

Federal Transit Administration (FTA): The FTA is a division of the U.S. Department of Transportation that funds transit planning and programs. FTA is the federal lead agency on the RLE Project.

Impact: An impact is a change in the condition or function of an environmental resource that occurs as a result of the proposed alternative. An impact can be adverse (negative) or beneficial (positive), permanent or temporary.

Lead Agency: The agency or agencies responsible for preparing the EIS in compliance with the NEPA. The FTA and CTA are the lead agencies for the RLE Project.

Locally Preferred Alternative (LPA): The Union Pacific Railroad (UPRR) Rail Alternative was selected by the Chicago Transit Board as the LPA in August 2009, indicating that it is the alternative that best meets the purpose and need of the project while addressing potential impacts and other potential constraints

Mitigation: Action or measure taken to minimize, reduce, eliminate, or rectify the adverse impacts of a project, practice, action, or activity.

National Environmental Policy Act (NEPA): Requires all agencies to examine and disclose the environmental impacts of their actions, incorporate environmental information into project decisions, and use public participation in the planning and implementation of all actions.

National Register of Historic Places (NRHP): The national list of districts, sites, buildings, structures, and objects significant in American history, architecture, archaeology, engineering, or culture. It is maintained by the Secretary of the Interior under authority of Section 101(2)(1)(A) of the National Historic Preservation Act, as amended.

NEPA Preferred Alternative: The NEPA Preferred Alternative will be designated following circulation of the Draft EIS and consideration of all comments received in accordance with NEPA.

New Starts: FTA's primary grand program for funding major transit capital investments, including rapid rail, light rail, bus rapid transit, commuter rail, and ferries.

No Build Alternative: The No Build Alternative refers to an alternative under which no action would be taken (no infrastructure would be built and no new management or operational practices would be instituted).

Option: One of the several possibilities for an alternative. The UPRR Rail Alternative has three options: ROW Option, East Option, and West Option, each along the same general alignment but slightly different.

Right-of-Way (ROW): In transit usage, the corridor along a railway that is controlled by a transit or transportation agency/authority.

Scoping: An early and open process for identifying the extent, variety, and significance of issues related to a proposed action in the EIS. Scoping for RLE was held in the form of public open house meetings in 2009 and the scoping report is available on CTA's website.

Section 4(f): Section 4(f) of the Department of Transportation Act of 1966 states that no transportation project should be approved which requires the use of land from a public park, recreation area, wildlife and waterfowl refuge, or historic site unless there is no feasible or prudent alternative to the use of such land.

Section 106: Section 106 of the National Historic Preservation Act deals with project effects on historic properties. It requires consultation with parties with expertise and interest in historic resources.

State Historic Preservation Office (SHPO): The official appointed or designated, pursuant to Section 101(b)(1) of the National Historic Preservation Act, to administer the State historic preservation program. The SHPO consults with state and federal agencies during the Section 106 process review. The SHPO administers the national historic preservation program at the State level, reviews National Register nominations, and maintains file data on historic properties that have been identified but not yet nominated. Agencies seek the view of the SHPO in the identification of historic properties and the assessment of the effects of a project on historic properties.

Travel Time: The time spent traveling from a place of origin to a place of destination.

Union Pacific Railroad (UPRR): The UPRR owns and operates tracks and trains that run through the project corridor along Eggleston Avenue.

Stay Involved

More Relocation Information



Business

A business that is relocated as a result of the project may

be entitled to benefits such as:

- 1. Moving and Related Costs
- 2. Reestablishment Costs
- 3. Fixed Payment

Statements applicable to all categories and benefits listed

Please keep in mind that there are specific benefit requirements that must be met to receive any of the funds mentioned above. Your assigned relocation agent will assist you to fully understand the payments and requirements.

No one may be displaced until adequate housing has been made available to them.

All persons required to move personal property, their home, or business must be given at least 90 days to vacate.

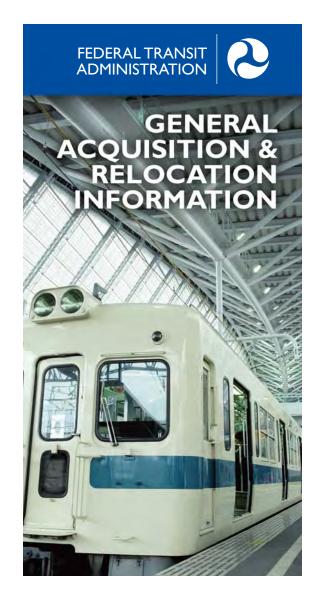
Your Local Transit Agency will establish an appeal process should you be aggrieved by a denial of benefits or if you feel the benefits are inadequate.

A message from the FTA and your local transit agency

It is sometimes necessary to acquire private property and displace persons and businesses in order to build a transit facility that will benefit the entire community. However, we will work with you to minimize the inevitable disruption that this causes. Please feel free to contact the agency and person listed below should you have any further questions.

Revised rules for the Uniform Act were published in the Federal Register on January 4, 2005. The rules are reprinted each year in the Code of Federal Regulations, Title 49, Part 24. All Federal, State and local government agencies, as well as others receiving Federal financial assistance for public programs and projects, that require the acquisition of real property, must comply with the policies and provisions set forth in the Uniform Act and the regulation.

For further information, please contact:







GENERAL INFORMATION

Your local transit agency may need to purchase property from you with funding from the Federal Transit



Administration (FTA) in order to benefit the general public. To assure fair and consistent treatment of all

persons, the FTA will require your local transit agency to follow the Uniform Relocation Assistance and Real Property Policies Act of 1970, as amended. The Uniform Act is a law passed by Congress to promote uniformity and fairness when a local transit agency must acquire property or displace persons. There are two main parts of this process:

- 1. Acquisition, which is the purchase of your real estate.
- 2. Relocation which offers additional benefits should you or your business be displaced.

Acquisition of Real Property

The purchase of real estate by a transit agency begins with the appraisal of your property. An appraiser will inspect your property to determine the value. The property owner should accompany the appraiser while making this inspection. A second appraiser will then review and approve the work of the first appraiser and will recommend a value to the local transit agency.

You should then receive a written offer to purchase your property. You will have sufficient time to consider the offer or make any counter offers that you believe is fair.

If you elect to sell your property to the local transit agency, you will be paid the full amount less any encumbrances (mortgage, lien, etc.) owed on that property. Possession of vacant property may be taken the day of closing by the local transit agency; possession of occupied property will be at an agreed future date.



Relocation



Advisory Assistance will be offered to every displaced person. A Relocation Agent will visit you to explain all of the benefits and

benefits and services that you may be eligible to receive.

Below is a very

brief outline of the various types of financial benefits available if you or your business are required to move.

Residential Homeowner Occupants, are those that have owned and occupied their home for at least 180 days. Typical benefits include:

- 1. Moving Costs
- 2. Price Differential Payment
- 3. Increased Mortgage Interest
- 4. Incidental Closing Costs

90 day Occupant or Tenant, is either a tenant or a homeowner that has occupied their home for less than 180 days but at least 90 days. Relocation benefits include:

- 1. Moving Costs
- 2. Rental Assistance Payment/Down Payment



Appendix H Open House Exhibit Boards







Welcome to the Red Line Extension (RLE) Open House

The purpose of this meeting is to:

- Provide information on the RLE Project
- Share findings regarding anticipated project benefits and impacts
- Hear and gather your feedback and suggestions
- Discuss next steps and additional opportunities to be involved

If you have questions, feel free to ask the representatives stationed around the boards.



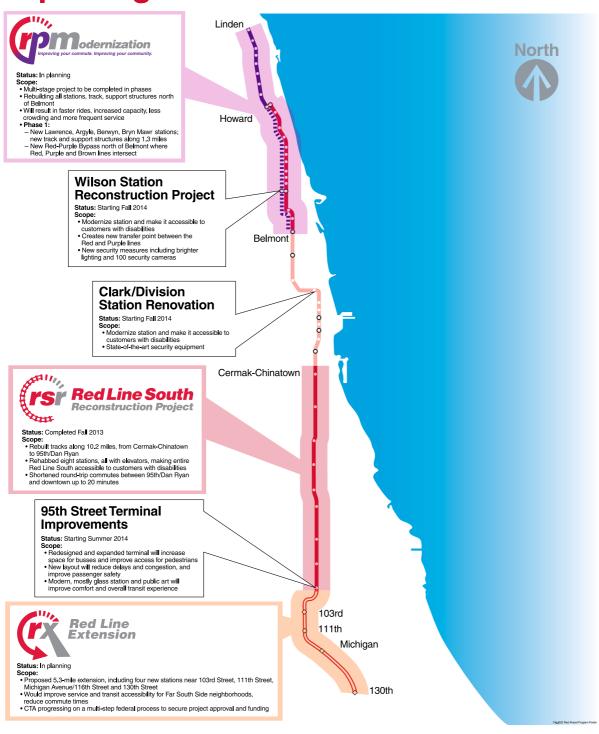






The Red Ahead Program

Improving the Red Line from End to End









What is the RLE Project?

The end of the line for the CTA's Red Line South is currently the 95th/Dan Ryan Terminal.

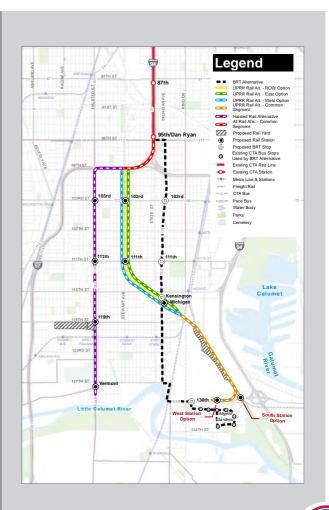
This year, construction will begin on the 95th Street Terminal Improvement Project, which will expand and greatly improve the 95th/Dan Ryan Terminal.

With the estimated \$2.3B Red Line Extension (RLE) Project, CTA is proposing to extend service from south of 95th/Dan Ryan Terminal to the vicinity of 130th Street.

RLE Means a Better Served Far South Side

The Red Line Extension Project would:

- Serve a transit dependent area of the City that does not have direct CTA rail service.
- Provide a faster commute. The RLE would offer a 20-minute time savings by providing one-seat service, as opposed to the current bus-rail trip from 130th Street to downtown.
- Include four new stations, a new rail yard, plus bus and parking facilities at all stations.









Why are we preparing an Environmental Impact Statement (EIS)?

An EIS allows the public to fully understand the potential environmental impacts and provide input before final decisions are made.

Transportation projects seeking Federal funding are required to conduct environmental analysis. An EIS is being prepared for the RLE Project by CTA and Federal Transit Administration (FTA).

Public feedback on the preliminary impacts of the alternatives is necessary to complete the Draft EIS.

The EIS includes:

- A description and comparison of alternatives
- An explanation of the existing environmental setting
- An analysis of potential positive and negative environmental impacts of construction and operation of each alternative
- Proposed mitigation measures to reduce or eliminate potential negative impacts











Project Alternatives: **UPRR Rail Alternative**

Chicago Transit Board Adopted Alternative

5.3-mile extension along the UPRR tracks

Three options:

- East Option
- Right-of-Way (ROW)
 Option (contingent upon the relocation of UPRR, significant cost and delay TBD)
- West Option

Four stations (103rd, 111th, Michigan, 130th)

- Park & ride facilities (up to 3,700 total parking spaces)
- Bus facilities

Elevated structure from 95th Street Terminal to 119th Street, then at-grade (ground level) tracks from 119th Street to 130th Street

120th Street Yard and Shop









Project Alternatives: **UPRR Rail Alternative**

Visualizations



ROW Option





Note that appearance of project elements (such as parking structures, beams, columns, etc.) in visualizations is intended to show scale of project elements. Actual construction appearance may differ based on design decisions for colors, textures, finishes, and choice of specific design features.







Project Alternatives: **UPRR Rail Alternative**

Visualizations

East Option - 103rd Street Station 103rd Street and Harvard Avenue



East Option - Michigan Avenue Station 115th Street and Michigan Avenue



East Option - 111th Street Station 111th Street and UPRR Tracks



130th Street Station - South Station Option



Note that appearance of project elements (such as parking structures, beams, columns, etc.) in visualizations is intended to show scale of project elements. Actual construction appearance may differ based on design decisions for colors, textures, finishes, and choice of specific design features.







Project Alternatives: Halsted Rail Alternative

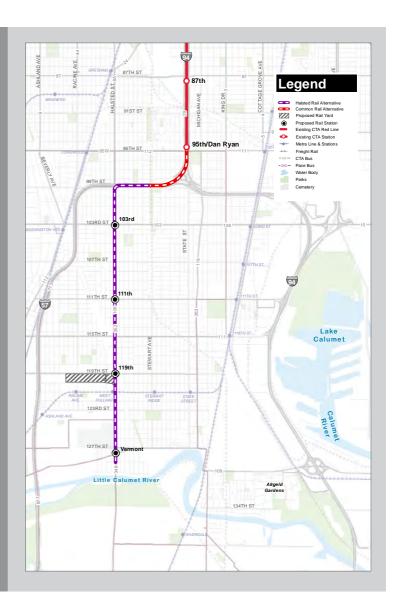
5-mile extension above Halsted Street

Four stations (103rd, 111th, 119th, Vermont)

- Park & ride facilities (up to 3,700 total parking spaces)
- Bus facilities

Elevated structure

119th Street Yard and Shop









Project Alternatives: Halsted Rail Alternative

Visualizations

103rd Street Station 103rd Street and Emerald Avenue



119th Street Station 118th Street and Halsted Street



111th Street Station
111th Street and Halsted Street



Vermont Avenue Station 128th Street and Halsted Street



Note that appearance of project elements (such as parking structures, beams, columns, etc.) in visualizations is intended to show scale of project elements. Actual construction appearance may differ based on design decisions for colors, textures, finishes, and choice of specific design features.







Project Alternatives: **BRT Alternative**

5.5-mile long Bus Rapid Transit (BRT) Route along Michigan Avenue

The BRT Alternative is a "low cost" alternative. It would run along Michigan Avenue, which has one of the CTA's busiest bus routes.

Four BRT stops

- Improved bus shelters (103rd, 111th, Kensington, and 130th)
- Park & ride facilities (up to 2,800 total parking spaces)

Bus route would continue through Altgeld Gardens making existing stops

No dedicated bus lanes; parking lanes would be removed in some locations



No Build Alternative

The No Build Alternative is used to compare the other alternatives to the current state and existing service. No new infrastructure would be built.





Potential Impacts to Parks

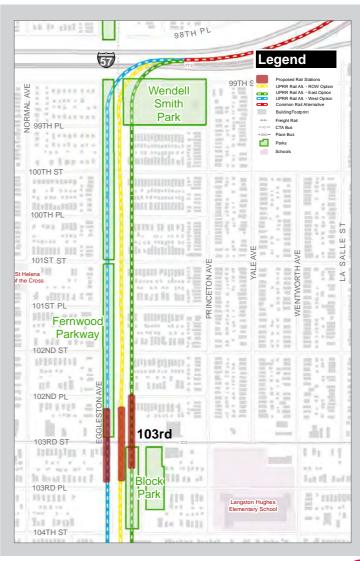
Only the UPRR Rail Alternative would impact parks.

Parklands Affected by UPRR Rail Alternative Options

Parkland	East Option	ROW Option	West Option
Wendell Smith Park	0.4 acres	0.2 acres	0.2 acres
Fernwood Parkway	-	-	1.9 acres
Block Park	0.8 acres	-	-
Total	1.2 acres	0.2 acres	2.1 acres

Preliminary Mitigation Strategies

Coordination with Chicago Park District is ongoing to identify mitigation including improvements to other parklands or replacement parklands nearby.









Potential Property Displacements

Construction of the project would require the acquisition of property.

Permanent Displacements by Alternative

	UPRR East Option	UPRR ROW Option	UPRR West Option	Halsted	BRT
Affected Parcels without Building Displacements	149	112	144	72	49
Affected Parcels with Building Displacements	110	22	51	38	3
(Residential Building Displacements)	(95)	(17)	(30)	(17)	(1)
Total Affected Parcels	259	134	195	110	52

Impacts presented are:

- Based on Conceptual Engineering and represent maximum impacts on all alternatives
- For the purposes of comparing alternatives and will be confirmed in the Final EIS following more detailed conceptual design of the single NEPA preferred alternative

All major transit construction projects have impacts:

- The Brown Line Expansion had 40 building displacements
- The RPM Program (Phase One) may displace 19 buildings

Preliminary Mitigation Strategies

Property owners would be paid not less than fair market value for their land and buildings, and may be eligible for compensation equal to the original purchase price of the property. They would also be assisted in relocating their businesses or dwellings, per the Federal Uniform Act on relocation assistance and property acquisition.

When a single alternative or option is chosen, CTA will work with the community and property owners to minimize property impacts.







Potential Noise Impacts

Noise Impacts by Alternative

	UPRR East Option	UPRR ROW Option	UPRR West Option	Halsted	BRT
Moderate and Severe Noise Impacts	None	None	Moderate impac None would remain aft mitigation		Moderate impacts south of 120th Street
Vibration Impacts	None	None	None	None	None

Moderate Noise Impacts: The change in noise would be noticeable but might not be sufficient to cause a strong, adverse community reaction Severe Noise Impacts: A significant percentage of the population would be highly annoyed by the change in noise

Preliminary Mitigation Strategies

Continuous welded rail

 Fewer joints mean a smoother and quieter ride





Jointed Rail versus Welded Rail

Closed deck structure

 Limits noise beneath the elevated tracks



Open Deck versus Closed Deck

Noise barriers

Absorb railway noise



Noise Barriers



Potential Noise Impacts and Mitigations

BRT Alternative



UPRR Rail Alternative East Option



Legend

Mitigation - Noise Ba
Noise Contours
--- Moderate Impact
Severe Impact

Common Rail Alternative
Common UPRR Alternative
UPRR Rail Alt. - ROW
UPRR Rail Alt. - West Option
UPRR Rail Alt. - East Option
Halsted Rail Alternative
BRT Alternative

Proposed BRT Stop Existing CTA Red Line 0 Existing CTA Station

Freight Rail CTA Bus Pace Bus Water Body

Parks Cemetery

Impacts presented are based on Conceptual Engineering and represent maximum impacts. Impacts and mitigations will be confirmed in the Final EIS following more detailed design of the NEPA preferred alternative.

UPRR Rail Alternative West Option



Halsted Rail Alternative








Potential Visual and Community Impacts

Visualizations


UPRR Rail Alternative

West Option









102nd Place and Eggleston Avenue

117th Street and Prairie Avenue

Note that appearance of project elements (such as parking structures, beamvs, columns, etc.) in visualizations is intended to show scale of project elements. Actual construction appearance may differ based on design decisions for colors, textures, finishes, and choice of specific design features.







Potential Visual and Community Impacts

Visualizations

Halsted Rail Alternative









Vermont Avenue and Halsted Street

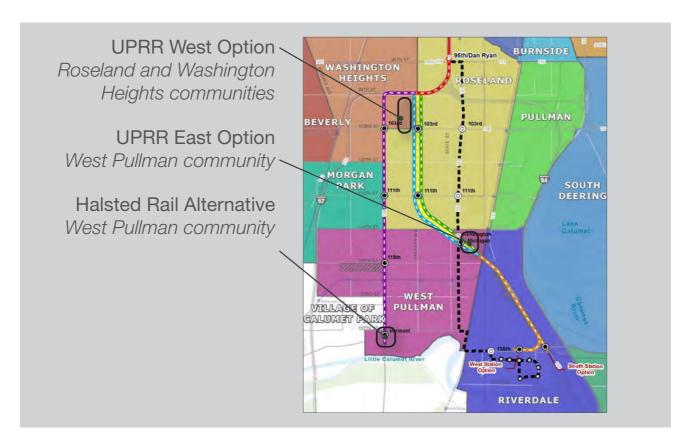
Note that appearance of project elements (such as parking structures, beams, columns, etc.) in visualizations is intended to show scale of project elements. Actual construction appearance may differ based on design decisions for colors, textures, finishes, and choice of specific design features.







Potential Visual and Community Impacts



Preliminary Mitigation Strategies

- Provide new landscaping or other urban design amenities
- New structures would reflect the character of neighborhoods or communities to the extent feasible
- Careful placement of exterior lighting adjacent to residential communities
- Construction best management practices including maintaining vegetation and debris-free construction areas







Potential Effects to Historic Properties

- Historic experts evaluated a sample of 541 properties near the project alternatives
- CTA/FTA invited interested parties to help evaluate potential historic resources
- CTA/FTA identified two historic districts and 13 properties that have been recommended for inclusion on the National Register of Historic **Places**

Adverse Effects by Alternative

	UPRR East Option	UPRR ROW Option	UPRR West Option	Halsted	BRT
Effected Properties	0	0	0	4 adversely effected after mitigation but not demolished	0

Preliminary Mitigation Strategies

Consultation with the State Historic Preservation Office and other interested parties is ongoing to confirm effects and identify mitigation strategies.

An adverse effect occurs when a project alters (directly or indirectly) any of the characteristics of a historic property that qualify it for the National Register, diminishing the integrity of its location, design, setting, materials, workmanship, feeling, or association.



931 W. 120th Street (Fire Department



12433 S. Halsted Street (S.S. Peter and 12540 S. Halsted Street (Cedar Park



Cemetery)



10227 S. Halsted Street (Former Classic





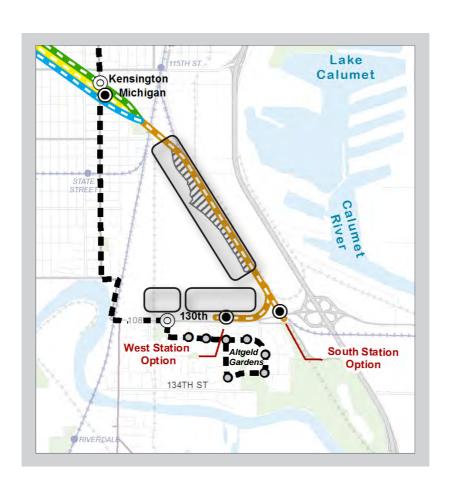


Impacts to Wetlands

Impacts to potential wetlands could occur at the UPRR 120th Street yard and shop, the West Station Option, the South Station Option, and/or the BRT 130th Street park & ride. Impacts to wetlands have not yet been confirmed.

Preliminary Mitigation Strategies

Replace, restore, enhance, or preserve wetlands








Temporary Construction Impacts

Preliminary Mitigation Strategies

- Notices of noise-generating activities would be posted
- Road closures would be announced
- Special advertising for affected businesses
- Limited idling of construction vehicles
- Alternative parking provisions



Minimal Impact Areas

- Land Use
- Safety & Security
- Environmental Justice
- Energy
- Transportation
- Water Resources
- Biological Resources
- Hazardous Materials
- Air Quality







RLE Project Benefits

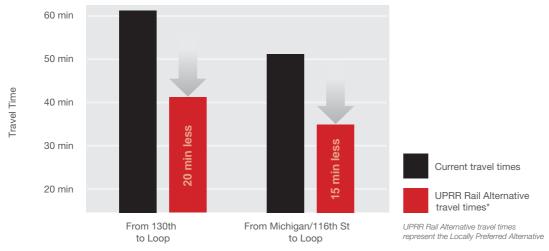
- Increase access to affordable housing, hospitals, schools, and other community facilities
- Encourage community investment and economic development
- Create direct construction jobs
 - Rail alternative estimated to create 2,600 to 4,100 jobs
- Increase access to jobs
 - Newly accessible jobs within an hour commute of the proposed 111th Street station would increase by 56% (CMAP 2012)

Ridership Benefits

	UPRR (All Options)	Halsted	BRT	No Build
Estimated Annual Trips*	13,000,000	12,000,000	1,000,000	0

^{*}Rides taken on the RLE (95th Street to 130th Street)

Travel Time Savings









Project Development Process

Conceptual Development 2006

Alternatives Analysis Study 2006 - 2009



Environmental Impact Statement Process

Public Scoping Meetings September 2009

Prepare Draft EIS 2012-2014



RLE added to CMAP *GO TO* 2040 Regional Plan

Publish Draft EIS and Seek Public Comment Planned for 2015

Next step

Final EIS
FTA issues Record of Decision*

Apply to FTA New Starts Project Engineering Phase and Complete Engineering*

Receive Full Funding Grant Agreement from FTA*

Construction*

Open for Operation

*Dependent on funding and approvals

Continuing dialogue with the public Incorporate **Incorporate Record of** public Complete Complete **Hold public** comments feedback and publish and publish Decision hearing into Final into Draft Final EIS **Draft EIS** by FTA **EIS EIS**





Stay Involved

To provide your input, fill out a questionnaire and place it in the box provided.

Join Contact List: At the sign-in desk



RedExtension@transitchicago.com



transitchicago.com/redeis



facebook.com/thecta



@cta

Mail:

Chicago Transit Authority
Strategic Planning, 10th Floor
567 W. Lake Street
Chicago, IL 60661-1465





Appendix I Comments Received







WE WANT YOUR INPUT

on the Red Line Extension Project

	This project is one part of the expanding Chicago's most						
	Name Jon K. L.	rans D	/				
	City Chicago	outh Fri	nceron /-	Venue State	T/ Zin	60628	2-1014
	Email Address JKellt 96 Check here to also receive u			sken	eworleansg	p9/000	7,007
	What specific comment		s do you have	about the Re	d Line Extension	n alternative	es, potential
	I have resigned	myself To	the fact t	hur the K	ed Line E.	XTENSION	BYBYBY
	RED LINE	EXTENS	SION VIG	one of	the follows	ng soute	SILANT
	State; 103rd	Wentwo	I LAM	Michigo	in 12/th,	Indianad	2130th
	Stare, 127th	Indiana	,130th		110-11	,,, 1	
C	127th MFTR	would be	Simired t	2-1931	d 10 (th)	111th,1.	13 rh, 1197
	How do you use the follow	owing parks?	.,	apply)	TVER		*
		Baseball / Softball / Basketball	Playground	Walking / Jogging	Community Events	Other	I do not use this park
	Wendell Smith Park (99th Street / Phinceton Avenue)						
	Fernwood Parkway (Egypester Avenue believen 90m) and fuser Street)						
	Block Park (103rd Street / Havard Average						



Additional Comments: Michigan Avenue BRI of any kind	15 WAY TOO Narrow for a
2 Halsted Street is BRT, a Subway, or a be avoided Remember to	on overhead system, A Light Ray should the 1950 Streetcar Crash @63d & State
130 th Streets with	Street BRT should run from the Rock Island) Station @ Soth Vincennes MOCO via Venmont, 121th Indiana and a stops @ 93th 99th 103rd 101th 123rd 127th Vermont Halsted Bus, 123rd 127th Vermont Halsted Bus, 12higan, Mestro Water Reclamation and
The area between 79th Limits and between A TRANSIT DESERT RAPID TRANSIT	MMARYESYNOPSIS h Street to the Southern City Corporate shland and the State Line IS A SOME FORM OF INTERIM IS NECESSARY That intering system
It should also be a 2	most quickly or the lowest possible cost.

Thank you for attending this CTA Red Line Extension Project open house.

Comments may also be submitted via mail or e-mail to: Chicago Transit Authority, Strategic Planning, 10th Floor, 567 W. Lake Street, Chicago, IL 60661-1465

@ RedExtension@transitchicago.com

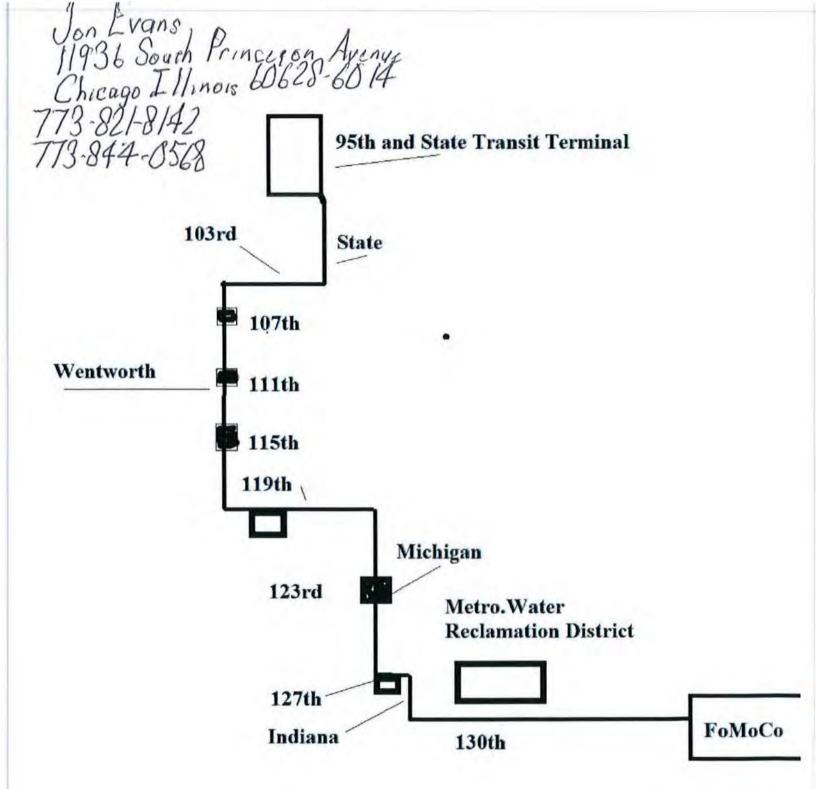
† transitchicago.com/redeis

facebook.com/thecta


gcta @cta

Para informacion en Espanol, llame al (312) 681-2807 Customer Information: (888) YOUR-CTA (888 968-7282)





Temporary Bus Rapid Transit Red Line Extension



Temporary Bus Rapid Transit Red Line Extension





WE WANT YOUR INPUT

on the Red Line Extension Project

This project is one part of t expanding Chicago's most			The second secon			
Name Alexander 1	Nikstra	m				
Address 5/22 S.	Universi	ty Ave.				
city Chiango		1	State	a_IL_Zip	606	15
Email Address OW: k		uchicago.	edu			
Check here to also receive u		_				
What specific comment impacts, and mitigation			about the Re	ed Line Extensio	on alternativ	es, potential
.The roil alte	rantives	must be	pursued.	The BRT	Line 1	nay not
have a dedicate. If the UPRE	ed lone	which nev	ns it wa	ould get s-	tuck in	traffic.
· If the UPRE	Alterno	tive is	pursued,	, pedestrian	mices5	must be
- allressed and	one for	130th st	reet. It	's not per	destring	friendly
out the mon	2 MT					
· Parking showl.	A be	minimal a	at best.	Creating	large	parking
lots adjacent	to the	sidewall	c is poo	or planning	because	it is
· Parking should lots adjacent not pedestrian	fr:enh	ly. Areas	around	stations	should	have (cont.)
How do you use the follo						
	Baseball / Softball / Basketball	Playground	Walking / Jogging	Community Events	Other	I do not use this park
Wendell Smith Park (99th Street / Princeton Avenue)						\square
Fernwood Parkway (Egneston Avenus between 20th) and TuSau Street)						
Block Park (10/2011 Shoel # Havend Avenue)						



Additional Comments:
(cont. from Inst page) street-level, pedestrian-oriented retail or be mixed with housing. Parking lots would exclude the possibility for Transi. Oriented Development on either rail alternative if they are large and sidewalk adjacent.
with housing Parking lots would exclude the possibility for Trans:
Oriented Development on either rail alternative if they are
large and sidewalk adjacent.
· I have seen extremely long trains on the UPRR passing
*I have seen extremely long trains on the UPRR passing through. Could pedestrian underpasses or bridges be constructed? They are long trains that block the intersections, making it
They are long trains that block the intersections, making it
impossible to poss.

Thank you for attending this CTA Red Line Extension Project open house.

Comments may also be submitted via mail or e-mail to: Chicago Transit Authority, Strategic Planning, 10th Floor, 567 W. Lake Street, Chicago, IL 60661-1465



RedExtension@transitchicago.com



transitchicago.com/redeis



facebook.com/thecta



@cta

Para informacion en Espanol, llame al (312) 681-2807 Customer Information: (888) YOUR-CTA (888 968-7282)





(103rd Street Flavor) Avenuel



WE WANT YOUR INPUT

on the Red Line Extension Project

expanding Chicago's mos						
Name Mrs. T	ORA E	ngram				
Address 12230	5. P.	RRY A	ve			
city Chicas		1,	State	IC Zip	1006	28-6827
Email Address d, er	scam	a sbe sh	baline	+		
Check here to also receive u	pdates about oth	ner projects along t	he Red Line.			
What specific commental impacts, and mitigation		s do you have	about the Re	d Line Extension	n alternativ	es, potential
T war		o See	the	Ren Lin	u Fex	Levision
hamez.	TI	(111)	1 be	0 50		1
danistia	f con	25720	D -10	0 1	i chap	, 0
1	in-	t-Aus	As /		, 7,0	ont
People (1 15	1 HOS	· paa		178	Su Lita
100,00	18 00	i ala		1	014	29212
1712	Cu 1	17 13	mp cos	1	5	
- Capar	0)11	4 1/2	brei	ater 1	12561	Dass.
west	Pull	mr	Drep	, ove	Nec.	o John
How do you use the follo	owing parks?	(Check all tha	t apply)			
	Baseball / Softball / Basketball	Playground	Walking / Jogging	Community Events	Other	I do not use this park
Wendell Smith Park 190th Street / Princeton Avenuel						A
Fernwood Parkway (Entirefort/Ivenus behave) 19th and 100nt Sheet)						团
Block Park			1	10-10-		and a



D

Additional Comments:
are traitalisation Like communities
as the world size
That is the traget date for
This project?
Please let me know who he held
rest meether will be held
Please hire the residents in our Neighborhoom to complete this work,
neighborhoon to complete It: 5 works
Lostly I would like to see the Boo Chur Rune plans the Redbidting Existing tracker.
Rue place the redbiblion Esistan tracker.
3 7 3 7 3 7 3 7 3 7 3 7 3 7 3 7 3 7 3 7

Comments may also be submitted via mail or e-mail to: Chicago Transit Authority, Strategic Planning, 10th Floor, 567 W. Lake Street, Chicago, IL 60661-1465



RedExtension@transitchicago.com



transitchicago.com/redeis



facebook.com/thecta



@cta







This project is one part of the Red Ahead Program, CTA's comprehensive initiative for maintaining, modernizing, and

on the Red Line Extension Project

expanding Chicago's most-traveled rail line. CTA is interested in hearing your thoughts on the project. Please PRIN
Name Anna Williams
Address 349 W. 994h Place
City Chicago ' State II Zip 60628
Email Address ashaesbeglobalinet
Check here to also receive updates about other projects along the Red Line.
What specific comments or concerns do you have about the Red Line Extension alternatives, potential
I want to know about the impact on my house if then
is an additional train that goes by every 10 min 24/7.
I want to know about the impact on my house, if then is an additional train that goes by every 10 min 24/7. My house already Shakes from the freight train, I do not want additional vibration to distribute my house any
mine Hand many hamos will have to be some of the sais
goes along side UPRR? There need to be several different
more. How many homes will have to be remove if the frain goes along side UPRR? There need to be several different meeting before the project is in final preparation.
Harrist de construe de la Collection de de Collection de de Collection d

How do you use the following parks? (Check all that apply)

	Baseball / Softball / Basketball	Playground	Walking / Jogging	Community Events	Other	I do not use this park
Wendell Smith Park (99th Street / Princeton Avenue)		X	X		N.	
Fernwood Parkway (Egglesten Avenue between detri- and 103rd Street)						
Block Park (103rd Steet / Harwin Avenue)						



Additional C	omments:
--------------	----------

Please take into consideration that most people
who live around this new Red Line Extension are
Older & retired, and on a fix income. asking these
people to move, you should take into consideration
The market value offening them relocation Cost and
50 portion of the closing cost. Do not be insensitive
to the fact that there people lived here most
all their life, and to up not them will affect
Them emotional. Do not make these decision based
on profit but also people life. I would think going
on profit but also people life. I would think going down Halsted would be a better decision, this
way people won't have to move.

Comments may also be submitted via mail or e-mail to: Chicago Transit Authority, Strategic Planning, 10th Floor, 567 W. Lake Street, Chicago, IL 60661-1465

@ RedExtension@transitchicago.com

transitchicago.com/redeis

facebook.com/thecta

gcta @cta







This project is one part of the Red Ahead Program, CTA's comprehensive initiative for maintaining, modernizing, and

expanding Chicago's most-	traveled rail	ine. CTA is intere	ested in hearin	g your thoughts	on the projec	t. Please PRINT.
Name Rosa PL	edger					
Address 12443	5.1 P	erry A	ve			
City Chicago		/	State	TL Zip	6062	7
Email Address redol	en co	meast, r	net			
Check here to also receive up	dates about of	her projects along t	he Red Line.			
What specific comments impacts, and mitigation		ns do you have	about the Re	d Line Extensio	n alternative	es, potential
The BRT all	ternatur	e is m	y pref	erence a	s it as	lds to
		Λ *	1111	knowin		tore
would be but	lines	to sup	port a	ccess to	the y	stoposed
sail lines it	is no	t poss	ible fo	rmet	see ;	how the
A	11	-1	1	Curreni	A CO	ation
et all	1 ,			re forem		nat
either the	Halsk	ed or i	Nichigo	me ave b	es ser	wece
How do you use the follo	wing parks?	(Check all tha	t apply)			
	Baseball / Softball / Basketball	Playground	Walking / Jogging	Community Events	Other	I do not use this park
Wendell Smith Park (99th Street / Phroeton Avenue)						P
Fernwood Parkway (Egypestan Avenue helivoren 30)() and 102/a Street)						d
Block Park progra Smeet : Harvard Average						V

Additional Comments:
would be discontinued based on whether the UPRR
rail or Halsted roul is built, While all the plan
would reduce traveling times, they also reduce
access to the service, as the stops would be
severely reduced, Perhans in the feeture you
can let the public know what supportine
bus servece, if any would be available
1

Comments may also be submitted via mail or e-mail to: Chicago Transit Authority, Strategic Planning, 10th Floor, 567 W. Lake Street, Chicago, IL 60661-1465

@ RedExtension@transitchicago.com

transitchicago.com/redeis

facebook.com/thecta







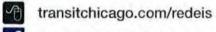


expanding Chicago's most						The state of the s
Name Williams				3 /	3.0.0.12.0.272	
Address 3/8 W	1. 118		TREET	-		
City ChiCAGO				e <u> </u>	606:	28
Email Address egu e	2 att	net				
Check here to also receive up			he Red Line.			
What specific comment impacts, and mitigation The Real the UP K	measures?	and Reg	quest	15 to 0	ons TK	uct of
Project i	5 con	apleted,	The F	People	will	hAve hAve
better and						1sted
plan should and move on	se ca	nce led.	- m	Leady 40	Sell 1	ny nome
are a provide or	60 04	sater 11	ving.	IT an	(),,,	
How do you use the follo	10.0	? (Check all tha	t apply)			
	Baseball / Softball / Basketball	Playground	Walking / Jogging	Community Events	Other	I do not use this park
Wendell Smith Park (99th Street / Function Avenue)						Ø
Fernwood Parkway (Eggleston Aventier between 900) and 103 g (100el)						
Block Park (103rd Street / Paryard Average)	П					M



Hersted 11 De My gu	est.	1		
da				
	1	hall h	10	
	1	rung-		















on the Red Line Extension Project


expanding Chicago's most traveled r	nead Program, CTA's comprehensive initiative for maintaining, modernizing, and rail line. CTA is interested in hearing your thoughts on the project. Please PRINT
Name Mary wh	an ine. CTA is interested in reaning your thoughts on the project. Please Philips
Address	
Address	
City	State Zip
Email Address	
Check here to also receive updates abou	it other projects along the Red Line.
What specific comments or concimpacts, and mitigation measures	erns do you have about the Red Line Extension alternatives, potential s?
-	
How do you use the following parl	ks? (Check all that apply)

Baseball / Walking / Community I do not use Softball / Playground Other Jogging **Events** this park Basketball Wendell Smith Park (99th Street / Princeton Avenue) Fernwood Parkway (Eggleston Avenue between 99th Block Park (103rd Street | Harvard Avenue)



				1
my my	ain concern	in our MA	w had un	s house
built	and now our	I La las	of now is	an home
in and	and now par	aken nur	new and	in want
act of	orgh money	To Park	Jih Jul	to an
homo	at today	To pur	1. To de	for want
to mill	a wary	- forces	i we do	u were
To sell	our prop	orly a	ary son	prece
and a	don't even	come i	y or le	of wello
anythe	ing extro.		, ,	
0		De fair	to all	2.
		, 0 0	So bl	ess you
-				
1				
_				

Comments may also be submitted via mail or e-mail to: Chicago Transit Authority, Strategic Planning, 10th Floor, 567 W. Lake Street, Chicago, IL 60661-1465



transitchicago.com/redeis

facebook.com/thecta

gcta @cta







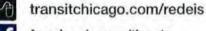
This project is one part of the expanding Chicago's most						
Name PHY CC		1	HNSON		in the project	i. Flease Friint.
Address 9400	5. (LALUM	IRT			
City CNICI	160		State	16 Zip.	600	519
Email Address PJ	1400	@ Gr	TAIL.	com		
Check here to also receive up	odates about off	ner projects along th	ne Red Line.			
= 1 Am co	measures? NACC NCF N	EPMBO VED TN	R AT C	TAOR	THE	
of existing	_	k+Ric		19 an 39 - 1	WILL	- NOT
MICE THE	CON	IMO WATE	es NE	EDS IN	TO A	CC OUNT
AFTER THE	2 Drus	T BUS	13	COMPLE	TED.	
		ED ABO		ITIGATI		11
POLLOTION	DURIN	6 con	15 muca	100 t	OPELI	177
How do you use the follo	wing parks?	(Check all that	apply)			
	Baseball / Softball / Basketball	Playground	Walking / Jogging	Community Events	Other	I do not use this park
Wendell Smith Park 199th Street / Princeton Avenuel						
Fernwood Parkway It-ggisston Avanue between hatti and 103rd Street)				□ sw	- M - 1 A	· pol
Block Park (103n) Sheet / Harvard Avenuer						

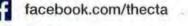


Additional	Comme	nts:				
-1	BEC	1EVE	THE		WEST	STATION
OPT	NON	WILC	PRO	VIDE	CTA	SERVICE
10	AN	EMB	MRAGS	MGLY	UNDE	RSEAVED (B)
OT	A)	COM	MUNIT	1.		
- 1	BE	LIEVE	- 7N 2	GNE	ATEL R	CONOMIC
6 PPI	RTI	MITH	For	TNE	CTA	TNZ
						THE
					PTION	
	, ,					
V.						

Comments may also be submitted via mail or e-mail to: Chicago Transit Authority, Strategic Planning, 10th Floor, 567 W. Lake Street, Chicago, IL 60661-1465















on the Red Line Extension Project

				r maintaining, modernizing, and is on the project. Please PRINT.
Name _	Beth Ec	kerty		
Address	13208	8. Exchan	ge AVR	

Email Address betneckerty @ notmail.com

Check here to also receive updates about other projects along the Red Line.

What specific comments or concerns do you have about the Red Line Extension alternatives, potential impacts, and mitigation measures?

- not provide much over the existing alternatives especially without designated lanes.
- o Halsted rail alternative objestit sure underserved communities to the east land impacts historic properties)

How do you use the following parks? (Check all that apply)

	Baseball / Softball /	Playground	Walking / Jogging	Community Events	Other	I do not use this park
Wendell Smith Park	Basketball					\boxtimes
Fernwood Parkway (Egyloston Avenue Delivere 1996) Trustusta Street						
Block Park (NEEd Steel / Havast America)						Image: Control of the



East of State - All geld and Hegewisch. #30 needs to Tonnect with a south or west rathernative - there are
just as many people living E of Stoney Island as there are in Alfgeld to the west.
Overall the UPRR alternative for seems to provide the fastest service to the largest # of people. I think tonvironmental concerns could be mitigated
with careful planning - there is a large amount of vacant industrial space to whilize.

Comments may also be submitted via mail or e-mail to: Chicago Transit Authority, Strategic Planning, 10th Floor, 567 W. Lake Street, Chicago, IL 60661-1465



RedExtension@transitchicago.com



transitchicago.com/redeis



facebook.com/thecta



@cta







This project is one part of the expanding Chicago's most						
Name David	Ro	insburg				
Address 9228	S	May				
City Chicogo			State	TL Zip	6062	0
Email Address Pouns	undavi	da sheqi	bal ne	+		
Check here to also receive up	O	J		,		
What specific comments		s do you have	about the Re	d Line Extensio	n alternativ	es, potential
impacts, and mitigation	measures?	I do	not	like/agi	ree w	ith
either Statu	on loc	ation a	+ 130	the The	two	locations
are very p	oorly	planned	linter	ms of	Servi	ng the
community. For	bette	r beni	tit to -	The sys	1	mounty,
have the	TA	Station	at 1	30th +		minate
at the	ord ma	1 1 11	nt or	1.	SURTON	nding
establishmen	A	better	for t	con Lor	print	on
C3 / CD ISHPHEN	0.7		201	14h) Ter	point	077
How do you use the follo	wing parks?	(Check all that	t apply)			
	Baseball / Softball / Basketball	Playground	Walking / Jogging	Community Events	Other	I do not use this park
Wendell Smith Park (99th Street / Princeton Avenuel						
Fernwood Parkway (Egglistion Avenue between 99th and 103((125)(024)						B
Block Park (1030) Street (Harvard Avenue)						D



130th with	Malu	a la Ani	· Nous	CTA
has access	to more	riders	and no	ders
Can have South Bend	access Tind (to point	Las fa	Uniu.

Comments may also be submitted via mail or e-mail to: Chicago Transit Authority, Strategic Planning, 10th Floor, 567 W. Lake Street, Chicago, IL 60661-1465



RedExtension@transitchicago.com



transitchicago.com/redeis



facebook.com/thecta



@cta







This project is one part of expanding Chicago's mos	st-traveled rail	line. CTA is inter				
Name CHEENE	CRE	DIT				
Address /022 \	N 108#	5+				
City CHICAGO			State	e /L Zip	60643	3
Email Address Che	enage	ead. co	m			
Check here to also receive u	0					
				nd Lina Eutanaia	n altornativ	vac natantial
What specific commen impacts, and mitigation		ns do you nave	about the Re	ed Line Extension	n aiternativ	es, potential
FIRST, LET		START B	4 5T	TING I	FEEL	LIKE
I & WAS I	NVITED	TO THE	Party	AFTER IT	5 5TA	ete De
I & WAS I	Values	1 CONCER	NED 10	HOW THIS	will E	ffe ct
THE RE.	SALE VAL	lue.				
3 SENIOR K	ESIDENC	E! THE	propos	ED ELEV	ATED +	Rail
LINE ALONG						
SUNION RES	DENCE	No	7507	but us	· moul	dbe
Seprence HEST	73- 5	Win was	9 / /	sar you		
PEDESTRIA	N TO	AFFIC.	NI, INCE	ENSING Z	AL NND	
How do you use the foll						
	Baseball / Softball / Basketball	Playground	Walking / Jogging	Community Events	Other	I do not use this park
Wendell Smith Park 1990 Street & Processor Avenual						\triangleright
Fernwood Parkway Equipment of the order self in the distribution of the order of the order self in the order self in the order of the order self in the order of		×				
Block Park			4			

PI	FAIR MARKET VALUE, WHO DETERMINES THAT.
	THAT BASED ON TODAYS COST.
	ENVIRONMENT
	INCREASED CRIME?
	THE ZENSEB CIZIME
-	
-	
_	

Comments may also be submitted via mail or e-mail to: Chicago Transit Authority, Strategic Planning, 10th Floor, 567 W. Lake Street, Chicago, IL 60661-1465

RedExtension@transitchicago.comtransitchicago.com/redeisfacebook.com/thecta







(103rd Street | Languay Avenue)



WE WANT YOUR INPUT

This project is one part of t expanding Chicago's most					_	
Name C/ARINC Address 735 W	115th	St.				
City Chic Ago	, IL		State	IL zip	6062	8
Email Address						
Check here to also receive up	pdates about otl	ner projects along ti	he Red Line.			
What specific comment impacts, and mitigation It appears residents. You bring the more project. I for the peoperating that at large and	measures?	200				
praying that	God w	ill dow	hatis b	pest for t	he pop	ulation
at large and	that g	reed wil	Inotdi	ctate you	ur deci	SioNo
How do you use the follo						
	Baseball / Softball / Basketball	Playground	Walking / Jogging	Community Events	Other	I do not use this park
Wendell Smith Park (99th Street / Phinceton Avenue)						W.
Fernwood Parkway (Eggleston Avenue police on 190) and 103rd Seeed						
Plank Park						



I have imagina constan	lived at e dayin tly goes	my current and day of	resident	971. Ican instoatrain	net n as it
		to see an house.			
This I Inapport	s aresic	dential ar	ea and it	would be	e Hhat
If you object,	but I	d to buy n definitely i se changes	ny propert would not	y, I would want to 1	rot

Comments may also be submitted via mail or e-mail to: Chicago Transit Authority, Strategic Planning, 10th Floor, 567 W. Lake Street, Chicago, IL 60661-1465

@ RedExtension@transitchicago.com

transitchicago.com/redeis

facebook.com/thecta

geta @cta







		in and	100 Park 100 Park			CANADA CONTRA
This project is one part of the expanding Chicago's most					-	
Name Robert	一王.	Nord	AW			
Address 29-	· Hadi	5 W SE	geet			
city Chicago	•		State	IL Zip	606	02
Email Address	2000	CjC.NZ	5)			
Check here to also receive up	odates about oth	ner projects along th	ne Red Line.			
What specific comment impacts, and mitigation		s do you have	about the Re	ed Line Extension	n alternative	es, potential
To evou	e t	Raf loc	of Re	sidents	hance	eaux
Accesse +	0 50	no t	The	paged	Sed a	000
1 7	struction	2 3068	the C	11 1	7 25	4
with the	Dago	Conaly	a more of	Percol.	-GREEN	Coeff
0 = (`	el cecno	with	M	s'stank	2 h
1 peo bond	LANE	fren is		11	1	ented
How do you use the follo	wing parks?	(Check all that	t apply)	600	Luga	on the bac
	Baseball / Softball / Basketball	Playground	Walking / Jogging	Community Events	Other	I do not use this park
Wendell Smith Park (99th Street / Princeton Avenue)						
Fernwood Parkway (Egglestor) Averua Onlivous) Okto and 103rd Street)						
Block Park (1629a Street Chlarand Avenue)						



Additional	Comments:
------------	-----------

Total with a CBA with a local
Decagnized Consumity Gard Could become Assured to Mikel for local Desidents Com Successfully a Stand team of mind
how of A Midel for boar Desidents
CAN SUCCEPTULLY OSTAIN TRAINORE AND
1065 ON other public Works projects.
Being discursione and negotiations with
DCP early would be muchy deficing
the tension surely to raise Decarely
early not opportunities for local Residents
DOPE Wasterno Collaborative is willing
and role to discours this water in more
detail wholexed the CTA calls.

Comments may also be submitted via mail or e-mail to: Chicago Transit Authority, Strategic Planning, 10th Floor, 567 W. Lake Street, Chicago, IL 60661-1465

@ RedExtension@transitchicago.com

transitchicago.com/redeis

facebook.com/thecta

gcta @cta







This project is one part of t expanding Chicago's most		line. CTA is interest	ested in hearin			
Name Jeane	He	S/614	e			
Address 10553	5.	Lataye	He			
city Chicago)	/	State	I/1 Zip	666	28
Email Address Son	e6@	Sheglot	baline	/		
Check here to also receive u						
What specific comment impacts, and mitigation		ns do you have	about the Re	ed Line Extensio	n alternativ	es, potential
I'm excited						
Route J	T. Knoc	vit i	chea	pick -	Ales	SIMPAC
Route. J	nuniy	y but	it won	+ imps	040	commut
The Hal	sted/	Roul H	Iterne	tive	will	make
propertie		in imp	act	Dot)	regard	100
Propersi	7 .					
How do you use the follo	owing parks	? (Check all tha	t apply)			
	Baseball / Softball / Basketball	Playground	Walking / Jogging	Community Events	Other	I do not use this park
Wendell Smith Park 199m Smeel / Princeton Avenue)						
Fernwood Parkway (Equation Avenue between Sath and (Ward Street)						
Block Park (100rd Sneet Frlanard Avenue)						



Additional	Comments:
------------	-----------

My first time coming to this
My first time coming to this type of meeting. I learned a lot. Iltope to come to the next one when make final decession. Thanks for hiring sign language interpreter,
THE ST MEETING. I TEATHER IT TO !-
l'Hope to come to the next one
when make final decesion,
Thunks for hising sice landing
individual of the state of the
interpreter, 300

Comments may also be submitted via mail or e-mail to: Chicago Transit Authority, Strategic Planning, 10th Floor, 567 W. Lake Street, Chicago, IL 60661-1465



RedExtension@transitchicago.com



transitchicago.com/redeis



facebook.com/thecta



@cta







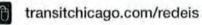
expanding Chicago's most			The state of the s			
Name Charles.	Brown	/				
Address 12 Wes7	115th	STreet				
City Chicago			State	e_FU_Zip	6062	8
Email Address Thuh	1951 6	yphoo. Cc	M			
Check here to also receive up						
What specific comment impacts, and mitigation	measures?					
ONLy CONCE if NOT how left behive	1 A C	TA STOP	Would	AFFECT	the	property
11		0.405111.45	413			
How do you use the follo	Baseball /	? (Check all tha	іт арріу)			
	Softball / Basketball	Playground	Walking / Jogging	Community Events	Other	I do not use this park
Wendell Smith Park (99th Street / Phriceton Avenue)						
Fernwood Parkway (Forlestor Aversa De Moon 10th and 100 d Stron)						
Block Park (103rd Street #Harvard Avenue)						H



Additional Comments:	
My wife and I have been attending these mee	Frigs
My wife AND I have been preding these mee. For A Couple of years And we still don't k the route on the date the Construction will	Now
the route on the date the construction will	STANT
we would appreciate getting those concrete	defails

Comments may also be submitted via mail or e-mail to: Chicago Transit Authority, Strategic Planning, 10th Floor, 567 W. Lake Street, Chicago, IL 60661-1465















This project is one part of the expanding Chicago's most						The second secon
Name StEll A. BKo	w N					
Address /2 WES+ /	15th 57	REET				
City Chi cago			State	e_IL Zip	60628	
Email Address Ureole 5	tubbie	@ YAhoo. Co	om			
Check here to also receive up	odates about of	her projects along t	he Red Line.			
What specific comment		s do you have	about the Re	ed Line Extensio	n alternative	s, potential
impacts, and mitigation	Con Ceru	He wh	other e	U NY+	My Dro	pert.
will be impace	ted by	the to	ATTIC NO	Dise Drilly +	ion + the	Vibentions
of the TRAIN.	/			77		
2) Where will &	e 547	tion pai	eting +	+ RACKS	bex	placed?
		, ,	/			
	(Pleas,	. See	AHAG	prost		
How do you use the follo		(Check all tha	t apply)			
V .	Baseball / Softball / Basketball	Playground	Walking / Jogging	Community Events	Other	I do not use this park
Wendell Smith Park (99th Street / Princeton Avenue)						D.
Fernwood Parkway (Eggleston Avenue between Sour- and Tolder Sincel)					4	
Block Park (103rd Street / http://did.Avenue)						D



May 13, 2014

Red Line Extension Project

To whom it may Concern:

We as residents of 115th and State Street would like to know exactly where the purposed station, the tracks and the parking are going to be at the Michigan Avenue (115th Street Station). In the past we were told various things, such as an Aldi's was to be built at 115th and State. Then all of a sudden the sign disappeared and there is only vacant land from Michigan to State.

Since an environmental survey was done, what are the results for the area where are homes are located? How far east or west, north or south did the survey go? The majority of our homes were built in the late 1800's, hence the name West Pullman, so how will the noise and the vibrations affect the foundation of our home.

Sincerely,

Charles and Stella Brown

12 West 115th Street

Chicago IL 60628

773 928 6950



(103rd Street / Harvarii Averna)



WE WANT YOUR INPUT

expanding Chicago's mos		The second secon				
Name SAmmi	e F	ORD				
Address 115/8	50.6	ASpll .	e st	-		
City ChicAgo			State	eZC_Zip	606.	28
City Chicago Email Address San	nnie	FORD2	2@91	4/1000	CON	7.
Check here to also receive of						
What specific comments impacts, and mitigation		ns do you have	about the Re	ed Line Extension	on alternativ	res, potential
How do you use the foll	owing parks?	(Check all tha	at apply)			
	Baseball / Softball / Basketball	Playground	Walking / Jogging	Community Events	Other	I do not use this park
Wendell Smith Park (99th Street / Princeton Avenue)	×		À	X		
Fernwood Parkway (Egglestin Averue between 179) and 10200 Sheet						
Block Park	32-2	1,223				





Block Park

(103rd Speed / Harvay d Avenue)



WE WANT YOUR INPUT

on the Red Line Extension Project

This project is one part of expanding Chicago's mos						
Name Donale	1 M.	Brand	ch			
Address 11607	5. P	eoria	St.			
City Chicago	0		State	e 1L Zip	606	43
Email Address						
Check here to also receive	updates about oti	her projects along t	he Red Line.			
What specific commental impacts, and mitigation Please, de Gardens enough of at 95th South March 130th Side of	measures? o not Housin f the Stre ichiga	have g Pro it van et an	it cir ject. dalizm d on station	cle are We alre I and the Nould li	food ke t	Altigal e see trash
How do you use the foll	owing parks?	(Check all tha	t apply)			
	Baseball / Softball / Basketball	Playground	Walking / Jogging	Community Events	Other	I do not use this park
Wendell Smith Park (99th Street / Phroeton Avenue)						X
Fernwood Parkway						B



X





This project is one part of the Red Ahead Program, CTA's comprehensive initiative for maintaining, modernizing, and

expanding Chicago's mos	t-traveled rail	line. CTA is interest	ested in hearin	ng your thoughts	on the projec	t. Please PRINT.
Name BEHY So	NES					
Address 99215		E				
city chgo			State		6062	18
Email Address						
Aerieck here to also receive u	pdates about of	ther projects along t	he Red Line.			
What specific comment impacts, and mitigation		ns do you have	about the Re	ed Line Extension	n alternativ	es, potential
I will will	dome	HOLLA	lemain	m) (a) the	Pod	(ine)
I will well in the Wer	stell	&m tth	Par	le and	r.	2010
		7-111				
How do you use the follo		? (Check all tha	t apply)			
	Baseball / Softball / Basketball	Playground	Walking / Jogging	Community Events	Other	I do not use this park
Wendell Smith Park (99th Street / Princeton Avenue)				T		
Fernwood Parkway (Egypston Avenue between 90)() and 103rd Street						
Block Park (103rd Sireel / Hangrd Avenue)						





(99th Street / Punceton Avenue)

(103rd Street / Phryand Avenue)

Fernwood Parkway

Block Park



WE WANT YOUR INPUT

on the Red Line Extension Project

This project is one part expanding Chicago's m			Control of the second			
			ested in riedin	ig your trioughts	or the project	ot. I idase i illivi
Name DANIFL Address 345 W	, 99K.					
City CHi (Ag			State	JU, Zip	606	28
Email Address						
Check here to also receive	ve updates about of	her projects along t	he Red Line.			
What specific commitments, and mitigat		ns do you have	about the Re	ed Line Extension	on alternativ	es, potential
CONCERN					Logis	(.
	245	5 W. 9	19PL	i		
	0 1		ı			
How do you use the fe	ollowing parks?	(Check all tha	t apply)			
	Baseball / Softball / Basketball	Playground	Walking / Jogging	Community Events	Other	I do not use this park
Wendell Smith Park			/			

U







on the Red Line Extension Project

	CTA is interested in hearing your thoughts on the project. Please PRIN
Name Julie A Pake	,
Address 345 W 99 pl-	
City Chicago	State \$ 2 Zip 60678
Email Address Lady JULIE ANNI	ayAhos, Cim
Check here to also receive updates about other p	projects along the Red Line.
impacts and mitigation measures?	o you have about the Red Line Extension alternatives, potential
with my house i	west 99HA Place be in the Past of the Red PATW?
hine.	PATW
How do you use the following parks? (Cl	book all that apply

How do you use the following parks? (Check all that apply)

	Baseball / Softball / Basketball	Playground	Walking / Jogging	Community Events	Other	I do not use this park
Wendell Smith Park (99th Street / Princeton Avenue)	\square	V	B	Y		
Fernwood Parkway (Eurjesten Averue Fernwen Orth aux 103rd Street)						
Block Park 103rd Sheet / Harvard Avenue						







on the Red Line Extension Project

expanding Chicago's most-traveled rail line. CT/	A is interested in hearing your thoughts on the project. Please PRINT.
Name ELI Washington	2
Address 50 E 90 PI	iace.
City Chgs	+ 1
Email Address Chesterfie	do ameritechinet
Check here to also receive updates about other project	cts along the Red Line.
What specific comments or concerns do yo impacts, and mitigation measures?	ou have about the Red Line Extension alternatives, potential
INSURING MINE ON This project	skity business participation

This project is one part of the Red Ahead Program, CTA's comprehensive initiative for maintaining, modernizing, and

How do you use the following parks? (Check all that apply)

	Baseball / Softball / Basketball	Playground	Walking / Jogging	Community Events	Other	I do not use this park
Wendell Smith Park (99th Street / Princeton Avenue)						
Fernwood Parkway (Eggleston Avenue between 99th and 103rd Street)						
Block Park 1103rd Street / Harvard Avenue						





(99th Street / Princeton Avenue)

(103rd Street Florvand Avenue)

Fernwood Parkway

Block Park



WE WANT YOUR INPUT

on the Red Line Extension Project

This project is one part expanding Chicago's n					_	
Name Deboral	h Pierce				-0-4-410-	
Address [[EAS	T 103 Rd	Pl				
city Chgo			State	IL zip	6062	8
Email Address PD	Perce 8	888 AS	be Glos	pal. Net		
City Chap PD Check here to also rece	ive updates about of	her projects along t	the Red Line.			
What specific commitments, and mitigate	nents or concerr tion measures?	ns do you have	about the Re	ed Line Extensio	on alternativ	es, potential
and m	Home.	and a	Uso 6	ous Serv	ب ف	
How do you use the	following parks?	(Check all tha	t apply)			
	Baseball / Softball / Basketball	Playground	Walking / Jogging	Community Events	Other	I do not use this park
Wendell Smith Park		11.5	. ,	N. 44 W.		V-90

M

M

M







This project is one part of t expanding Chicago's most						
Name_Nanci						
Address) (Seea	Hack	ned le	Her.)	,
City			State	Zip		
Email Address 9137	psnw	@ 560	globa	l.net		
Check here to also receive u	pdates about oth	ner projects along th	ne Red Line.			
What specific comment impacts, and mitigation Please Why Hhis	measures?	attac	hmen	t lette	r.	
needed b This to say "	efore meeti We as offici one. T man's	plans of his plans of his look of his look of his look of the light of the light of his look of	are m robably for se en House ence.	ade, just c jour inf ady dec	a "fori out" ided	mality" what
	Baseball / Softball / Basketball	Playground	Walking / Jogging	Community Events	Other	I do not use this park
Wendell Smith Park 199th Street / Punceton Avenuel						
Fernwood Parkway (Egyeston Avanue between 90th and 103rd Street)						
Block Park (103rd Street / Harvard Awmue)						



Wimberly and Associates 10531 South Calumet Avenue Chicago, Illinois 60628 (773) 568-0949

Mr. Gerald Nichols Representative - CTA CTA Government and Community Relations Chicago, Illinois

May 7, 2014

Subject: 95th Street Red Line Extension Project

Issues: *Accountability, Transparency, Economic Benefits (if any) for 9th Ward

Residents

Dear Mr. Nichols:

This is a letter requesting specific, written answers to important questions regarding the Proposed 95th Street CTA Red Line Extension.

Please provide the complete list of addresses of homes and businesses slated for demolition in the 9th ward for the 95th Street Red Line Extension Project along both proposed routes.

Where is the complete budget?

According to The Sun-Times:

Construction of a new station at the end of the Current Red Line \$240 million Five mile plus extension of the Red Line from 95th to 130th Street \$2 billion

Furthermore, sources indicate that there is an additional \$425 million plan to close the Red Line for 5 months with the argument that the closure Is needed because the current 95th Street Station has to be rebuilt (even) before it can be extended. Whose fault is that? What have the Aldermen done to take care of their communities on the South Side?

This awful, decrepit condition of the 95th Street Station is the result of years of neglect on the upkeep and safety of the 95th Street Station. Currently, the station is filthy. The concrete block with railings on the east side of the bus terminal is broken in spots, the rails are rusted. There is no evidence that the station has been painted or power washed in years.

Please list the complete, itemized budget for all persons receiving payment. Please list the business names, owners and addresses of all persons receiving compensation. Who's really making the money on this project?

Contracts Amounts
\$
\$
\$
\$
\$
\$
\$
\$
\$-
\$
\$
\$
\$

85% of jobs must reflect the racial diversity of the community in which the construction project(s) will take place (9th Ward). Who's responsible for making this happen for our community?

Who is Melody Carvajal? Who is Melody McKissack?

CTA's Relocation Consultant is Melody Carvajal. What is her job description? What is her annual salary? Who appointed her to this position? Is she a licensed real estate broker? Is she an urban planner? What are her educational and

financial credentials? What are her previous achievements as a relocation consultant? Why isn't her voice mail box not yet even set up?

We are requesting a complete list of addresses of all homes and businesses in the 9th ward that will be destroyed.

The people who bought homes in Roseland in the 70's and 80's were young parents buying their first home. And guess what? When the color changes, the service changes. Today, these young parents are now senior citizens on fixed incomes who raised their children, put them through college, took care of elderly parents and paid property taxes all these years. They have roots here. They have neighbors who look out for them in extreme heat and inclement weather. Their homes are part of their legacies that can be passed on to their children. Their fixed incomes and property taxes pay salaries for corrupt politicians at City Hall.

However, sources indicate that Rahm Emanuel only wants to give homeowners what they originally paid for their homes. Please explain how this scheme benefits families whose homes are demolished and taken away from them.

For the record, any and all homeowners who lose their homes must be compensated according to replacement cost value (as determined in their homeowner's insurance policies) — not historical evaluation. Homeowners should be compensated for moving expenses and/or relocation costs, home inspections and closing costs on their new home. Displaced homeowners have the right to make a lateral move with no increase in property taxes, homeowners insurance and/or water bills. We need a written, detailed explanation and specific information on how these families will be compensated for their homes being destroyed.

What are the hourly parking fees (rates) for the 4 new stations' parking facilities?

If the purpose of a focus group is to gather data and input, why is this Focus
Group being held after all the plans and budgets have been made? How many
9th Ward residents were involved in the initial stages of planning? Is this meeting just a "formality" to say, "Yes. We included you."

This is only Part I of a series of unanswered questions about the Red Line Project. Please send a written response within the next 3 business days. Thank you.

Respectfully,

Nancy Wimberly

cc: Rosemoor Community Association Concerned Community Defenders





on the Red Line Extension Project

This project is one part expanding Chicago's m						
Name JONAtha	N SUMM	iens				
Address / 0731	5- 8996	estr~				
City Chicago			State	JL Zip	606	28
Email Address	than. Sun	mens 195	9@ YAM	· COM		
Check here to also receive	e updates about ot	her projects along t	he Red Line.			
What specific commo impacts, and mitigation what is the Noise point of	ion measures?					
How do you use the fo	ollowing parks?	? (Check all tha				
	Softball / Basketball	Playground	Walking / Jogging	Community Events	Other	I do not use this park
Wendell Smith Park	12-5	1444	- Charles	100		1.00

X

(99th Street / Princeton Avenue)

(Eurioston Avenue behveen 99th

(103rd Street / Harvard Avenue)

Fernwood Parkway

Block Park

X

M







This project is one part of the expanding Chicago's most						
Name Roberta Wal	1			3,		
Address 11701 S. J	State # 2	09				
city Chicago			Stat	e IL	Cip 60628-1	5808
Email Address robertawa	Iker20	vahoo .eo	m			
Check here to also receive up		/				
With regard to should bring It should bring It should all desert that from the result. Brave !!	has tof C	lly bring separated hicago,	this	nd to	the tro	insporation
	Baseball / Softball / Basketball	Playground	Walking / Jogging	Community Events	Other	I do not use this park
Wendell Smith Park (99th Street / Phrocton Avenue)						
Fernwood Parkway (Eggleston Avenue behiveen 90)(a and 10 au Street)					X	
Block Park (103rd Steed / Harvard Avenue)					П	M





Wendell Smith Park

Fernwood Parkway

(103rd Sheet Charvard Avenue)

Block Park



WE WANT YOUR INPUT

This project is one pa expanding Chicago's					and the second s	050
Name BARBAR	1	All Tare solvings	and to be year.		1.19	200000000000000000000000000000000000000
Address 40	The second secon	Street				
City Chyo			State	ナ」、Zip	60628	-1360
Email Address						
Check here to also rec	reive updates about other	projects along the R	ed Line.			
impacts, and mitig	ments or concerns of ation measures? DINCERN IS the Hole has proje and the large	e probable	loss t	-hru sale	of me	home.
How do you use the	e following parks? (C		oply) Valking /	Community		I do not use
	Softball /		Jogging	Community Events	Other	this park







WE WANT YOUR INPUT

This project is one part of the Red Ahead Program, CTA's comprehensive initiative for maintaining, modernizing, and

on the Red Line Extension Project

5/13/14

expanding Unicago's mos			ested in nearin	ng your thoughts	on the project	t. Please PRIN
Name Deann	a Bur	1011				
Address 1000	E	87th St				
City Cho	D		State	e IL zip	6061	9
1	nnna	@ WVO	NIOM			
Check here to also receive u						
What specific comments impacts, and mitigation of the second seco	measures?	the up	per ra	il opti	ons,	es, potential
How do you use the follo	owing parks	? (Check all tha		0		l de seture
	Softball / Basketball	Playground	Walking / Jogging	Community Events	Other	I do not use this park
Wendell Smith Park 199th Street / Princeton Avenuel						V
Fernwood Parkway Grant ston Averuse behavior cette and 103/a/Sinks)						X
Block Park (USra Street / Haward Ayunce)						M







This project is one part of the Red Ahead Program, CTA's comprehensive initiative for maintaining, modernizing, and

expanding Chicago's mos	. /		ested in hearin	ng your thoughts	on the project	t. Please PRINT.
Name Alvin		ve				
Address	S. Uni	DX.				
City Chicago	50		State	e IL Zip	6062	8
Email Address Rev		MSN, CON	01			
Check here to also receive u						
What specific commen impacts, and mitigation		ns do you have	about the Re	ed Line Extension	on alternativ	es, potential
In a 200	9 ref	erendum	, the	Commun	ity Vo	ted
to recomme	end the	" Comm	unity F	Route ! u	shick 1	Follows
the Union	Pacifi	¿ rail	lines	There w	ere 4:	3,000
people who	Voled,	naking it	the lar	gest refer	endum	in Chicago
people who history. It	3 My le	age that	the C	hoice of	the C	onmenite
	mored!	i /				
Llow do you was the fall		2 (Charle all the	t annulus			
How do you use the foll		(Check all tha	іт арріу)			
	Baseball / Softball /	Playground	Walking / Jogging	Community Events	Other	I do not use this park
Wendell Smith Park	Basketball		00991119	LVOING		uno pain
(99th Street i Princeton Avenue)						
Fernwood Parkway (Euploston Avenue netween 39th						
and 103/d Street)			A SAME		100	
Block Park (103rd Street / Harvard Avenue)						







on the Red Line Extension Project

This project is one part of expanding Chicago's mos						
Name Georgia	0	3.100 (2.10.134.11.04)		3,3		
Address 10423 S.		4				
City Chicago			State	eII Zip	60643	
Email Address						
Check here to also receive to	updates about of	her projects along t	he Red Line.			
What specific commen impacts, and mitigation SADWO PISPIACEMENT OF TYPEO MM	measures? Vot be homes	Construction and Wis	ted on a	aldings is	alsteds	option
How do you use the foll	owing parks? Baseball / Softball / Basketball	Check all tha	t apply) Walking / Jogging	Community Events	Other	I do not use this park
Wendell Smith Park						
Fernwood Parkway	-		THE RESERVE	- TOWN / 1915		20/10/2012

V

Block Park

(103rd Steet / Harvard Avenue)





(Eggleston Avenue beloveen 99th

r103rd Street | Harvard Avenue)

Block Park



WE WANT YOUR INPUT

on the Red Line Extension Project

This project is one part of expanding Chicago's mos						The second secon
Name Lee E	,			.g jour arougino	ρισμο.	
Address 355 W. 994	4 Dr.					
City Chreuso			State	ILL Zip	60628	
Email Address						
Check here to also receive i	updates about of	her projects along t	he Red Line.			
What specific comments impacts, and mitigation		ns do you have	about the Re	ed Line Extensio	n alternativ	es, potential
_						
-						
How do you use the foll		(Check all tha	t apply)			
0	Baseball / Softball / Basketball	Playground	Walking / Jogging	Community Events	Other	I do not use this park
Wendell Smith Park (99th Street / Princeton Avenuel)			d	U	U	
Fernwood Parkway	200	VARIANCE OF		TE HOLDING	117925	S THE SON

D

W



W



expanding Chicago's most Name Ames To	t-traveled rail					
City Chicaso	n gro		State	JZU Zip	60628)
Email Address						
Check here to also receive u	pdates about o	ther projects along t	the Red Line.			
What specific comment impacts, and mitigation		A SECTION OF THE PROPERTY OF T	about the Re	d Line Extension	on alternativ	es, potential
WILL We be	e Relo	peafed d	mouras	Expens	ives	
How do you use the follo	owing parks	? (Check all tha	it apply)			
4	Baseball / Softball / Basketball	Playground	Walking / Jogging	Community Events	Other	I do not use this park
Wendell Smith Park (99th Street / Princeton Avenue)				d	V	
Fernwood Parkway (Egglaston Avenue between 99th and 103rd Street)						
Block Park (103rd Shelit Harvard Avenue)	П		N	N	V	





on the Red Line Extension Project

(103rd Street / Hannou Avenuer

Fernwood Parkway Ibaglestan Avenue ranween 9016

and 103rd Stroet Block Park

This project is one part of expanding Chicago's mos						
Name Kevin	Tayle	SR				
Address 34/ L	U. 99	th p1				
City Chicogo	1.	- 1	State		606	28
Email Address	UN TE	ylone	755000	mai/	Gom	
Check here to also receive	updates about oth	ner projects along t	he Red Line.			
What specific comments impacts, and mitigation		s do you have	about the Re	ed Line Extensio	n alternativ	es, potential
The Roll	1	teneks / ton	,	dood	bun	Holstel,
1, 5	Dom ice	,	, ,		200	on.
and also	our	PRoper	1		1.11	Instichell.
Decrease 1.	C you	9/60	197	Tening 1	6 Ru	N d
and every	- 70	min.				
How do you use the fell	owing parks?	(Chack all the	t apply)			
How do you use the foll	Baseball /	(Check all tha		- Consumo		
	Softball / Basketball	Playground	Walking / Jogging	Community Events	Other	I do not use this park
Wendell Smith Park (99th Streat / Princeton Avenue)	Æ,	内	×	母	R	





This project is one part of expanding Chicago's mos						
Name Rw. A	lice	J Ha	rple	June -		at. Flease Frilly1.
Name Rw. 9	Po Box	20849	1	1		
city chiko	cep)	,	Stat	e el zip	606 2	0
City Chiko Email Address ali	ce hij	19 @ g	mail	Com		
Check here to also receive u						
What specific commentation impacts, and mitigation impacts, and mitigation impacts. Contract Frocess How do you use the following the commentation in the contract of the c	measures?	be env	sill Ti alved			
	Baseball / Softball /	Playground	Walking / Jogging	Community Events	Other	I do not use this park
Wendell Smith Park	Basketball		Jogging	Lvents		this park
(99th Street / Princeton Avenue)						
Fernwood Parkway (Egglostica Average to Involve to the and 105rd Steen)						
Block Park (5.3rd Sheet / Harvant Avenue)		П				





(103rd Street / Harrant Avenue)



WE WANT YOUR INPUT

This project is one part of the Red Ahead Program, CTA's comprehensive initiative for maintaining, modernizing, and

expanding Chicago's mos	t-traveled rail l	ine. CTA is inter	ested in hearin	ng your thoughts	on the projec	t. Please PRINT
Name Shakon BEL	1					
Address 1856 W. 1	12th Pl.					
City Ohgo			State	J] Zip	6de43	
Email Address Shakon	be111250	e comeas!	THET			
Check here to also receive u						
What specific commentation and mitigation		ns do you have	about the Re	ed Line Extension	on alternativ	es, potential
Decembed with si						
2) What about Elder with Relocation the	kly that	Alt on total	unconks ha	WE paid their	MoxtgAge	And DOW
	sy mayare t					
How do you use the folk	100	(Check all tha	t apply)			
	Baseball / Softball / Basketball	Playground	Walking / Jogging	Community Events	Other	I do not use this park
Wendell Smith Park (99th Street / Phrceton Avenue)						Ø
Fernwood Parkway (Egyleston Avenue trenveen 997) and 103rd Strach						Ø
Block Park						





on the Red Line Extension Project

Block Park

(103ml Sheet - Havaru Avenue)

This project is one part of expanding Chicago's mos						
Name ROSie	lee	BAXTE	R			
Address 250 Le	106 th					
City ChiCAGO			State	FIL Zip	60628	
Email Address RB 768	14 @ 9 201	ALL COM				
Check here to also receive u						
What specific commen impacts, and mitigation		ns do you have	about the Re	ed Line Extension	n alternativ	es, potential
How do you use the foll	owina narke?	Check all the	t annly)			
Flow do you use the following	Baseball /	(Oneck all tha	Ole State	Marin da		Vantain Sala
	Softball / Basketball	Playground	Walking / Jogging	Community Events	Other	I do not use this park
Wendell Smith Park						v
Fernwood Parkway						гм



V





This project is one part of t expanding Chicago's mos						
Name WILLIAM				3,7 *** *** * 3 ***		
Address 2 50 U	1 106	Th 57	_			
City ChicA9	0		Stat	e 12 Zip	606	28
Email Address BOX7						
Check here to also receive u						
What specific comment impacts, and mitigation			about the Ro	ed Line Extension	on alternativ	ves, potential
How do you use the follo		? (Check all tha	t apply)			
	Baseball / Softball / Basketball	Playground	Walking / Jogging	Community Events	Other	I do not use this park
Wendell Smith Park						臣
Fernwood Parkway (Eggleston Avenue between 99th and 103rd Shoet)						
Block Park (103rd Sensor / Harvard Avenue)				П	П	





on the Red Line Extension Project

This project is one part of a expanding Chicago's mos						
Name George Kr			231111111111111111111111111111111111111	37-1-1-1-1		
Address 10 South Rive		ita 400				
City Chicago	•		State	eTC Zip	60606	
Email Address george.	Krupk @					
Check here to also receive u						
What specific comments impacts, and mitigation What is the time	measures?				on alternativ	es, potential
How do you use the follo	owing parks Baseball / Softball / Basketball	? (Check all that	at apply) Walking / Jogging	Community Events	Other	I do not use this park
Wendell Smith Park 199th Street / Princeton Avenuel						
Fernwood Parkway (Egyleston Avenue het ween 1911) (103 d Street)						
Block Park (103rd Street / Harvard Avenue)						\boxtimes







This project is one part of expanding Chicago's mos						
Name Unnette		1				
Address 727 L	U. Ve.	emont				
city Chicago			State	e IC Zip	606	20
Email Address Olnne		Dumi				- 0
		1				
Check here to also receive u	ipdates about of	her projects along t	he Red Line.			
impacts, and mitigation OUR COMMU, Red line it Doork, Noise	noty o	RYGNIZA LE DOWN PUSE CR	tion of U Mats.	to Not i	want will agure	the I make Laon now
How do you use the follo	owing parks?	(Check all tha	t apply)			
	Baseball / Softball / Basketball	Playground	Walking / Jogging	Community Events	Other	I do not use this park
Wendell Smith Park						
Fernwood Parkway Ingleston Aver de Jedwicen fear Box 10ard Street						
Block Park				П		П





Name

Address



WE WANT YOUR INPUT

on the Red Line Extension Project

This project is one part of the Red Ahead Program, CTA's comprehensive initiative for maintaining, modernizing, and expanding Chicago's most-traveled rail line. CTA is interested in hearing your thoughts on the project. Please PRINT.

City			Stat	e Zip		
Email Address						
Check here to also receive to	updates about of	her projects along t	he Red Line.			
What specific comments impacts, and mitigation with the EUEU	measures?	- HAUG A	4.0			
				(2)		
How do you use the foll	owing parks?	(Check all tha	t apply)			
	Baseball / Softball / Basketball	Playground	Walking / Jogging	Community Events	Other	I do not use this park
Wendell Smith Park (BRI) Street / Princeton Avenuel						
Fernwood Parkway (coglestori Average Lenvisori 90th and trisna sineer)						
Block Park (KKNd Street / Harrard Averue)						







This project is one part of texpanding Chicago's most	t-traveled rail		The second secon			
Name Anita Bri		7				
Address 10418 S.	Eggles.	ton				
City Chicago	00		State	e IL Zip	60628	M.
Email Address abridge	112100	gmail, con	n			
Check here to also receive u						
Tayon and the same of the same						
What specific comment	ts or concer	ns do you have	about the Re	ed Line Extensio	n alternativ	es, potential
Concern: If	displace	d will con	pensation	pay offe	xisting.	mortage
impacts, and mitigation Concern: If and assist with	h reloca	tion (don	n paym	ent)	J	33
When will deris	inn he i	node on the	la axisti	is options	la .	
When will decision will	Barranin	it he not	fiel of	Pristing of	ontino?	final deriver
The release to	COMMUNI	ing be holl	7. 4. 1.	caising c	piconi C	THE GOOTE
If relocation i	s neede	2 - 10,11 07	yoris pe	made 10 K	еер	
homeowners above	e water"	;				
How do you use the falle	aulaa nadra	2 (Cheek all the	t annha			
How do you use the follo		r (Gneck all tha	т арріу)			
	Baseball / Softball /	Playground	Walking / Jogging	Community Events	Other	I do not use this park
Wendell Smith Park	Basketball		, 0099,9			
(DGth Street / Princeton Avenue)						U
Fernwood Parkway Finite Story Avery account seen 90th and 103rd Street)					V	
Block Park (103rd Sheet / Harvard Avenue)						W







This project is one part of t						
expanding Chicago's most				ig your thoughts	on the projec	t. Please Philit
Name BHMLE Address 11834	S. Po	NIDIE AV	16			
city CHGO		Attere M	Stat	e <u>II</u> Zip	606	Z{
Email Address MEDIC						
Check here to also receive up	odates about d	ther projects along t	the Red Line.			
What specific comment impacts, and mitigation				ed Line Extension		
START RUNA	ING.	710	- 107(1			
How do you use the follo	wing parks	? (Check all tha	t apply)			
	Baseball /	Discount	Walking /	Community	011	I do not use
	Softball / Basketball	Playground	Jogging	Events	Other	this park
Wendell Smith Park 199th Street / Princeton Avenuel						X
Fernwood Parkway (Eggleston Avenue between 90th and 16 and Street)						×
Block Park (103rd Sheet / Harvard Avenue)						





(ToSid Sheet / Harvard Avenue)



WE WANT YOUR INPUT

on the Red Line Extension Project

This project is one part of t expanding Chicago's most	traveled rail	line. CTA is intere				
Name Shirley						
Address 9242 5.						
city Chicago			State	e I Zip	60619	
Email Address Shirley						
		7				
Deneck here to also receive u	pdates about of	her projects along to	ne Red Line.			
What specific comment		ns do you have	about the Re	ed Line Extension	n alternativ	es, potential
impacts, and mitigation • ADDRESS Po		vime				
· AREA Show			6 10			
, well lite			V/ /1			
· AISARESS I		Instering	that n	naht coon	7.	
T Priparice so	archiror	Tottering	1 // //	agai veed		
					*	
low do you use the follo	owing parks?	(Check all that	t apply)			
	Baseball /	Discourse	Walking /	Community	Other	I do not use
	Softball / Basketball	Playground	Jogging	Events	Other	this park
Wendell Smith Park						M
						KI_
Fernwood Parkway Fininstin Average Latitudes (1981) uni 1980 Shean						
Block Park						



Ø



(103rd Street / Harvard Avenue)



WE WANT YOUR INPUT

This project is one part of the Red Ahead Program, CTA's comprehensive initiative for maintaining, modernizing, and

expanding Chicago's mos	st-traveled rail l	ine. CTA is inter	ested in hearin	ng your thoughts	on the projec	t. Please PRINT.
Name Charlea	n Pre	ston				
Address 10415	50.€	=99/es	ton			
Address 10415 City Chicago Email Address Vasp	U	//	State	It · Zip	6062	28
Email Address Va.ST	berry u	ater 6	41000	theo, con	7	
Check here to also receive u						
What specific commen impacts, and mitigation		s do you have	about the Re	ed Line Extensio	n alternativ	es, potential
If wel	nave t	s reloc	ate, j	45T be	fair	
_						
How do you use the fell	owing parks?	(Check all the	t apply			
How do you use the foll	Baseball /	(Check all tha	т арріу)			
	Softball / Basketball	Playground	Walking / Jogging	Community Events	Other	I do not use this park
Wendell Smith Park (99th Street / Princeton Avenue)						Á
Fernwood Parkway (Eggleston Avenue between Tight and 103rd Street)						X
Block Park		7	4	2.5		





on the Red Line Extension Project

and 103rd Street

(103rd Shoot / Harvard Avenue)

This project is one part of expanding Chicago's mos					-	
Name Dolors			ootoa minoam	ig your triougrito	or the project	5. 1 10000 1 1 m 1 1
Address 138 El						
city Ungo			State	e II zip	60628	\$
Email Address NIA						
Check here to also receive	updates about ot	her projects along t	the Red Line.			
What specific comments impacts, and mitigation with the comment of	nmeasures?	y home	2. ogetto			
	Baseball / Softball / Basketball	Playground	Walking / Jogging	Community Events	Other	I do not use this park
Wendell Smith Park 199th Street / Princeton Avenuel						D
Fernwood Parkway	OF STREET	The world	The state of	The state of the s	1000	



N



(103rd Street | Librard Avenue)



WE WANT YOUR INPUT

This project is one part of the Red Ahead Program, CTA's comprehensive initiative for maintaining, modernizing, and

expanding Chicago's mos	st-traveled rail	line. CTA is inter	ested in hearin	g your thoughts	on the projec	ct. Please PRIN
vame Pometa	mBe	rder				
Address 132 East			2			
City Chap				D Zip	6062	8
3	2010	0 - 21-5	0000			
mail Address nurs	c ps ce-	i e yaho	O. COTY			
Check here to also receive to	updates about of	her projects along t	he Red Line.			
M-1-1			- i ii - D			
What specific commen mpacts, and mitigation		ns do you have	about the Re	ed Line Extension	n alternativ	es, potential
Will Che P	havet:	direct	220 L	of my b	rome?	
100	1,500	Gii Cost	3	11100	~ 17	
When is en	ther,	projece	projec	Katos	Cres.	
How much	non	nection	WILL	ebegin	ren:	
				0		
land alandaria de Albarta III		. (0) 111 1/-				
low do you use the foll	owing parks	(Check all tha	t apply)			
	Baseball /	Zandona v	Walking /	Community		I do not use
	Softball / Basketball	Playground	Jogging	Events	Other	this park
Vendell Smith Park	Dasketball					
99th Street / Princeton Avenue)						M
Fernwood Parkway						A
in tigu steet				- Malan		
Block Park						1







expanding Chicago's mos			The second second		-	
Name Ton; S	itith					
Address 1829	S. Bir	ihon				
city Chicag		, 12	State	TL. Zip	6064	(3
Email Address						
Check here to also receive in	updates about of	her projects along	the Red Line.			
What specific comments impacts, and mitigation will go for the will be the how do you use the following the comments of the control of the co	measures? to the lown it is ad trace to the lown s	Whate Common constated by the Chear take o	Pere	entage doptive sht Trail	00	John
	Baseball / Softball / Basketball	Playground	Walking / Jogging	Community Events	Other	I do not use this park
Wendell Smith Park (99th Street / Punceton Avenue)						
Fernwood Parkway Ugglesten Avenue Detween Doth and Tochd Steet)			Ø			
Block Park						





This project is one part of expanding Chicago's mos			the state of the s			
Name LOURDE				DILLAC TI		
Address 8236 +	LIGHTANT	E COUR	1	DB	ECE	CTIFY
City ORLAND 7	PARK		State	e IZ Zip	6046	,2
Email Address Cadill	action	mail Co	Ч			
Check here to also receive L	ipdates about of	her projects along t	he Red Line.			
What specific commen impacts, and mitigation		ns do you have	about the Re	ed Line Extension	on alternativ	es, potential
TRUCKINE		laul in	<i>E</i>			
(773) 43			9			
Have do you use the fall) (Chaola all the	* comb.)			
How do you use the foll	Baseball /	(Check all tha		- Charles and Charles		1.00
	Softball / Basketball	Playground	Walking / Jogging	Community Events	Other	I do not use this park
Wendell Smith Park (99th Street / Princeton Avenue)						
Fernwood Parkway Egyleston Avenue between 9007 and 103rd Street)						
Block Park				П		







This project is one part of expanding Chicago's mos						
Name Geral dine	0	al durin		ig your thoughts t	on the projec	St. Flease Fhilit.
	. 1	,				
Address III8 5	o. Peo	nia	ST			
City Chgo.	-		State	ZL, Zip	606	543
Email Address//	A					
Check here to also receive u	updates about ot	her projects along t	the Red Line.			
What specific commen	ts or concerr	ns do you have	about the Re	ed Line Extensio	n alternativ	res, potential
impacts, and mitigation	measures?	111	1	1 /	/	
1) How many Alary 3) are they g	nome.	5 Will	nave	to be	11501	weed
Lacar 1	1124	Peogia	- Chac	2.	0	,
3) are they q	oing L	a Aemolis	W Ced.	an PARK	Ceme	tany
100 12.7th	8 Hals	teads				
(3) Run the	Red lin.	e proje	Mer	ar the	Freigi	ht Trains
(4) De 1/ 1.	DIA	200	. +	ana ana	1	<i>y</i>
(1) Ve you na	ve Pin	ns to p	revent:	aquianta a	am a. g.	2 70
(3) Run the (4) Do you ha buildings/	gounda	itions,	<			
7						
How do you use the follo	owing parks?	? (Check all tha	it apply)			
	Baseball /	-	Walking /	Community	Aug.	I do not use
	Softball / Basketball	Playground	Jogging	Events	Other	this park
Wendell Smith Park						
199th Street / Princeton Avenue						
Fernwood Parkway	1000					
(Egyleston Avenue between 990) and 103rd Street)						
Block Park						





(103rd Sheet / Harvard Avenue)

Fernwood Parkway (Eggleston Avenue between 95th

Block Park



WE WANT YOUR INPUT

on the Red Line Extension Project

This project is one part of expanding Chicago's mos						
				-		
Address						
Name Jony Address City	Ch:	cago	State	2 11 Zip	60	628
Email Address						
Check here to also receive	updates about ot	her projects along	the Red Line.			
What specific commer impacts, and mitigation						
want to 1	more	or have	the	extrs	negativ	e
want to l	my	homa			,)	
How do you use the follow	owing parks?	? (Check all tha	at apply)			
	Baseball / Softball / Basketball	Playground	Walking / Jogging	Community Events	Other	I do not use this park
Wendell Smith Park	M	M	M	M	П	

P







expanding Chicago's most-traveled rail line. CTA is intereste	어디어를 보면 가장하는 사람이 하는데 하는데 어떻게 하는데 살이 되었다면 하면 하는데 그렇게 되었다면 하는데 그렇게 되었다.
Name Igar Stwenton	
Name Igar Stwenton Address 6165 N Windharp Ave #214	
	State I Zip 69669
Email Address igerst3@ hotmu: (,com	V 7.
Check here to also receive updates about other projects along the R	
What specific comments or concerns do you have about macts, and mitigation measures? I support the UPRR alternative—West support of it. (thousand east so two see I guess to prefer that). Astenday transfer apportunities, beta kensington station	ems to be the less J. surptive at the
How do you use the following parks? (Check all that ap	oply)

	Baseball / Softball / Basketball	Playground	Walking / Jogging	Community Events	Other	I do not use this park
Wendell Smith Park (90th Street / Princetor Avenue)						
Fernwood Parkway (Egyeston Avenue Lentreen 924) and 10240 Sheety						
Block Park (103rd Speet / Harvard Avenue)						





(103er Street / Havard Avenue)



WE WANT YOUR INPUT

This project is one part of expanding Chicago's mos		~				
Name Deceta					o,, i., o p. ojo.	
Address 1/543	5,	thro	OP			
city Chica-	50		State	IL Zip	6064	13
mail Address dwr	lming	ton 0 50	be 9/0	obal, ne	1	
Check here to also receive u					,	
What specific commen impacts, and mitigation	ts or concern			ed Line Extension	on alternativ	es, potential
State	OY	Mich,	9an	to Al	+5er	al Gor
low do you use the foll	owing parks?	? (Check all tha	t apply)			
	Baseball / Softball / Basketball	Playground	Walking / Jogging	Community Events	Other	I do not use this park
Wendell Smith Park						区
Fernwood Parkway Egylkeston Avenue between sour in 1 (Carl Sheet)						M
Block Park	2-2/		2-4		1	





Basketball

Wendell Smith Park 199th Street / Princeton Avenuel

Fernwood Parkway

(103nd-Sheet / Hursard Avenue)

Block Park



WE WANT YOUR INPUT

expanding Chicago's mo						A CONTRACTOR OF THE PARTY OF TH
Name CARLOS				57		
Address 7901	Take 1					
			State	Zip	606	20
City Chicago Email Address CNE	50N@ 90	zgdc.or)			
Check here to also receive						
What specific comme impacts, and mitigation		ns do you have	about the Re	ed Line Extensio	n alternative	es, potential
This project long overdu Accomodate it AND	t was c	lesigned	50 ye	ARS AGO	design	is ed to
Accomodate	A Rai	pid tra	asit li	Ne! C	onsi	der
IT AND I	ts in	ipact.	/			
		,				
How do you use the fo	llowing parks?	(Check all tha	t apply)			
	Baseball / Softball /	Playground	Walking / Jogging	Community Events	Other	I do not use this park







This project is one part of t expanding Chicago's most						
Name Christin	1	MARIA	ested ii i i loai ii	ig your trioughts	on the projec	5t. 1 10050 1 1 111 VI.
Address - 9750	1	125-ton				
City Chicago		(0)	Stat	e IL Zip	6662	8
Email Address						
Check here to also receive u	pdates about o	ther projects along t	the Red Line.			
What specific comment						
impacts, and mitigation	measures?	lace Was	chan.	ied to S	+ thadde	ous church
From Euclis	Par	LE vote	d there	Since 1	967) -	that
out me into	anothe	R Ward	prec	inct pu	tting	mu
impacts, and mitigation When hy po From Euclic put meinto	toa	lower	Value	, Very.	Frahl	< IU I
feel asif	I hav	ie been	bamk	poozled	2 wi	th!
your fair mo						
J)			
How do you use the follo	owing parks	? (Check all tha	at apply)			
The way ou doe the folia	Baseball /	. (oncon an ma		The state of the		Maria Caraca
	Softball / Basketball	Playground	Walking / Jogging	Community Events	Other	I do not use this park
Wendell Smith Park	П	П		П		卤
Fernwood Parkway	W 112 W 112		Walter St.	No. of the last of		
(Egglesten Avenue-between Sett) and 103d Steet)						X
Block Park (103rd Street/ Harvard Avenue)						\square







This project is one part of t expanding Chicago's most						
Name Carlos			ested ii riediii	ig your trioughts t	on the projec	t. Flease Friil VI.
Address 9517		2 4				
City Chicago			State	TL Zip	6060	43
Email Address CNE/SON	e gagek.	okg				
Check here to also receive u	pdates about ot	her projects along t	he Red Line.			
What specific comments impacts, and mitigation what ARE the 1/2 mile or The UP operation dense are Not only rewould associated the would associated the would be a second to the contract along the second to the se	measures? I mile Ition SE EA ! PEACH PHAVE The H	ems to The A large A bigg	ensity of each termina Hals popu er eco preidor	Numbers 1 station	on all	in A routes?
	Baseball / Softball / Basketball	Playground	Walking / Jogging	Community Events	Other	I do not use this park
Wendell Smith Park						d
Fernwood Parkway Eggleston Avenue between soft and 103rd Street						
Block Park (10390 Street / Harvard Avenue)						M







on the Red Line Extension Project

Block Park

103rd Street (Harvard Avenue)

This project is one part of expanding Chicago's mos						
Name Melvin	Thomps	son, Exe	cutive	Director, Th	re Ende	2 loo Instite
Address 19417 U	J. 95 H	h Street	t	,		
Chicago	5		State	TL Zip	6064	13
Email Address M_ C	thomps	on otrin	ritychi	cago, org		
Check here to also receive	updates about of	her projects along t	the Red Line.			
What specific commen		ns do you have	about the Re	ed Line Extension	n alternativ	es, potential
impacts, and mitigation The Sqlien	measures?	t of ho	the the	RedLin	0 ENLO	المحددة محتناهم
			4	in will		
^	95th s			along the	The H	ie west
Corridor at	1	11	1)	ensure	That	1111
	paid +	11		ock area	1	of the
renovated	1		T	red wo	1/Kap	16
_communit	yisde	ed come	es to t	ruition.		
How do you use the foll	owing parks?	(Check all tha	t apply)			
	Baseball /		Walking /	Community	Distant.	I do not use
	Softball / Basketball	Playground	Jogging	Events	Other	this park
Wendell Smith Park (99th Street / Princeton Avenue)						
Fernwood Parkway (Eggleston Avenue bollwoon 99))						







on the Red Line Extension Project

Fernwood Parkway

Block Park

(Eggleston Avenue between 1911)

(1/13m) Street / Enryphi Avenuel

This project is one part of expanding Chicago's mos			Marie Control of the		The second second	
Name ANGLEDA CONN						
Address DOIS 5 FG	ZRHART					
City CHICAGO			State	TL Zip	60628	
Email Address Alcono	ER@SBC	GLOBAL, NE	T			
Check here to also receive	updates about of	her projects along t	he Red Line.			
What specific comments impacts, and mitigation	n measures?					
ASO I DON'T UN						
EXTENSION DI	EYOND 957	H DAN RYA	NO ON ART	JHT OF COUNT	BEHOP	FORD TO
DHATEVER RADIL	OPTION IS	DECIDED	THE BR	T ACTERNATE	IVE SHOULD	D Go
ALDING WITH I	T. THE BU	K SERVICE	F TAHT UI	IREA IS LINDS	R SERVICE	DOW OF
How do you use the foll	owing parks?	(Check all tha	t apply)			
	Baseball / Softball / Basketball	Playground	Walking / Jogging	Community Events	Other	I do not use this park
Wendell Smith Park						\square



X

X





on the Red Line Extension Project

This project is one part of the Red Ahead Program, CTA's comprehensive initiative for maintaining, modernizing, and expanding Chicago's most-traveled rail line. CTA is interested in hearing your thoughts on the project. Please PRINT.

Name						
Address						
City			State	Zip		
Email Address						
Check here to also receive u	updates about oth	ner projects along th	ne Red Line.			
THUE ATTER THUS SHOUL PICTURES; INFO. WH SO MANY TO FOCUS	Measures? ISAPPO DED B NCH T D NOT DED VACAN ON TH	ETORE F ETORE F ECHNICAX BE A D MORE F FILTGE T LOT AT AREA .THANK	BOUT TO PROLECUSION BELLS 101 BELS 101	THIS PRODUCES AND PROSES AND PRODUCES AND PR	ESENTA T COO AS BEE! ON USIT PR TARDEN TARDEN TARDEN TARDEN TARDEN TARDEN	ATION) KNO N MADE, PRETTY CATION
	Baseball / Softball / Basketball	Playground	Walking / Jogging	Community Events	Other	I do not use this park
Wendell Smith Park (90th Street / Pinceton Avenue)						
Fernwood Parkway (Explesion Avenue beliveen viiii) and 403m/Street)						
Block Park (NOSYI Street / Harvard Averne)						





Wendell Smith Park

Fernwood Parkway

Block Park

(99th Street / Princeton Avenue)

(103rd Street / Harvard Avenue)



WE WANT YOUR INPUT

on the Red Line Extension Project

This project is one pa expanding Chicago's	s most-traveled rail I	ine. CTA is intere				
Name Hulla						
Address 310 6	ast 1075	t.				
City Chicago			State	Il zip	60628	/
Email Address						
Check here to also re	ceive updates about oti	her projects along ti	ne Red Line.			
What specific comimpacts, and mitig	gation measures?					
How do you use th		' (Check all tha	t apply)			
	Baseball / Softball / Basketball	Playground	Walking / Jogging	Community Events	Other	I do not use this park



X

X

X



Block Park

(103rd Street / Harvard Avenue)



WE WANT YOUR INPUT

on the Red Line Extension Project

This project is one part of expanding Chicago's mos	st-traveled rail	line. CTA is inter	rested in hearin	ng your thoughts	on the projec	
Name Jucio	is m	SKINN	ES	CREC		
Address 1082(O SIE	DIBROG	OKE			
City C (+ 1 c i						
Email Address Jour						
Check here to also receive						
What specific comments impacts, and mitigation T Lin INOT NEAR	n measures?	E RAI	1 IDE	A BRST	. 71	ic Halste
How do you use the foll	owing parks? Baseball / Softball / Basketball	? (Check all that Playground	at apply) Walking / Jogging	Community Events	Other	I do not use this park
Wendell Smith Park (99th Street / Princeton Avenue)						P
Fernwood Parkway						A







WE WANT YOUR INPUT

This project is one part of the Red Ahead Program, CTA's comprehensive initiative for maintaining, modernizing, and

expanding Chicago's most	-traveled rai	line. CTA is inter-	ested in hearin	ng your thoughts	on the projec	ct. Please PRINT.
Name Cynth	ia Ar	nderson				
24	- 1	chigan ;	Ave			
City Chicago		0	State	IZ zio	6061	19
201	ina 1	08 Daoi		e Zip		,
1						
Check here to also receive up	odates about o	ther projects along t	he Red Line.			
What specific comments	s or concer	ns do you have	about the Re	ed Line Extension	n alternativ	es, potential
impacts, and mitigation	measures?					
Investigate.	the 11	commod	cost a	fucina	the Sh	akore
Investigate Hts, OH rap	id tra	ncit sin	tem to	or 11 co	elona	the
proposed ex	coans	ins.	1011 10	i use	along i	
Proposes	parisi	01.07				
What would	be the	impact of	n prop	erty Val	West	for.
existing ne	ighbo	orhoods	Surro	unding	the Re	dune
What would, existing ne extension A	Herna	torves				
How do you use the follo	The Basic Street	? (Check all tha	t apply)			
	Baseball / Softball /	Playground	Walking / Jogging	Community Events	Other	I do not use this park
Wendell Smith Park	Basketball				-	
(99)) Speet / Priceton Averual						
Fernwood Parkway (Environ Alvanue between 2001) and Tugin Streat						ď
Block Park (103/11 Speed) Harvard Avenuer	П	П		П		M







Basketball Jogging Events Other this park Wendell Smith Park	roal thoughts on the project. House Thirth.	ited in ricaring	ne CTA is intere	ne Red Anead -traveled rail li	
Address 9336 So. Michigan Avenue City Chicogo Email Address Alonzoma 76 Yahou. Com Michigan Avenue Michigan Avenue State IL zip 606/9 Email Address Alonzoma 76 Yahou. Com Michigan Are yahou. Com Michigan Avenue What specific comments or concerns do you have about the Red Line Extension alternatives, potential impacts, and mitigation measures? Have CTA Considered USang Rapid Tronsit Cate Buses Attornative Line: Since Halsted Street is two lones running both North & South with a dwider, it offers prove space from Michigan Avenue for 5 well a paropasses I have to believe that it will be more Cost effective than esperating the exist red-line transfors on the Halsted Raid Afternative How do you use the following parks? (Check all that apply) Baseball/ Softball / Basketball Playground Walking / Community Events Other Ido not u this pari				0 0	11
Email Address Alon-Roma 7 & Yahoo, Com The Check here to also receive updates about other projects along the Red Line. What specific comments or concerns do you have about the Red Line Extension alternatives, potential impacts, and mitigation measures? Have CTA Considered resing Rapid Tronsit Catabases, and mitigation measures? House Station the new Halsted Rapid Alternative Line: Since Halsted Street is two lones running both North & South with a divider it offers prove space than Michigan Audine for Such a paropasse of have to felieve that it will be more Cost effective than esperating the existed fed-line trains/cars on the Halsted Rail Atternative How do you use the following parks? (Check all that apply) Baseball / Softball / Playground Walking / Community Events Other I do not us this part			1.1	Miso	Name Albridge
Email Address Alon-Roma 7 & Yahoo, Com The Check here to also receive updates about other projects along the Red Line. What specific comments or concerns do you have about the Red Line Extension alternatives, potential impacts, and mitigation measures? Have CTA Considered resing Rapid Tronsit Catabases, and mitigation measures? House Station the new Halsted Rapid Alternative Line: Since Halsted Street is two lones running both North & South with a divider it offers prove space than Michigan Audine for Such a paropasse of have to felieve that it will be more Cost effective than esperating the existed fed-line trains/cars on the Halsted Rail Atternative How do you use the following parks? (Check all that apply) Baseball / Softball / Playground Walking / Community Events Other I do not us this part	7 . 1 . 2	me_	gan Ave	ruche	Address 300 000
What specific comments or concerns do you have about the Red Line Extension alternatives, potential impacts, and mitigation measures? Have CTA Considered using Rapid Trouset Cotto Buses foot on the new Halsted Rail Alternative Line? Since Halsted Street is two lones running both North & South with a divider, it offers prove space than Michigan Avenue for 5 well a fix will be more COST - effective than operating the existed line trains/cars on the Halsted Rail Hiternative How do you use the following parks? (Check all that apply) Baseball/ Basketball Wendell Smith Park	L Zip 606/9				
What specific comments or concerns do you have about the Red Line Extension alternatives, potential impacts, and mitigation measures? Have CTA Considered using Rapid Trouset Cotto Buses foot on the new Halsted Rail Alternative Line? Since Halsted Street is two lones running both North & South with a divider, it offers prove space than Michigan Avenue for 5 well a fix will be more COST - effective than operating the existed line trains/cars on the Halsted Rail Hiternative How do you use the following parks? (Check all that apply) Baseball/ Basketball Wendell Smith Park		o, com	76 Yah	ZOMa-	Email Address 2/07
What specific comments or concerns do you have about the Red Line Extension alternatives, potential impacts, and mitigation measures? Have CTA Considered USing Rapid Tronsit Configures for the new Halsted Rail Alternative Line? Since Halsted Street is two lones running both North of South with a divider, it offers prove space than Michigan Avenuenfor 5 well a fixorfolder effective that it will be more Cost-effective than esperating the existed me trains/cars on the Halsted Rail Atternative How do you use the following parks? (Check all that apply) Baseball/ Softball/ Basketball Walking/ Community Events Other Ido not use the measures.					
Have CTA Considered USing Rapid Tronsit Cate Buses Anton the new Halsted Raal Alternative Line: Since Halsted Street is two lones running both North of South with a divider, it offers prove space than Michigan Avenue for 5 web a propose of have to felieve that it will be more Cost - effective than esperating the existed line trains/cars on the Halsted Rail Afternative How do you use the following parks? (Check all that apply) Baseball/ Softball/ Playground Walking/ Jogging Community Events Other I do not u this part		Red Line.	er projects along th	odates about oth	Check here to also receive up
Have CTA considered using Rapid Transit Capp Buses footon the new Halsted Raal Alternative Line? Since Halsted Street is two lones running both North of South with a divider, it offers prove space than Michigan Avenue for 5 well a propose a chan Michigan Avenue for 5 well a propose a chan to felieve that it will be more Cost - effective than operating the existed line trains/cars on the Halsted Rail Afternative How do you use the following parks? (Check all that apply) Baseball/ Softball/ Playground Walking/ Community Basketball Wendell Smith Park	Line Extension alternatives, potential	bout the Red	s do you have a		
Buses fitted the new Halsted Raal Alternative Line? Since Halsted Street is two lones vurner both North of South with a divider, it offers prove space than Michigan Avenue for 5 with a front of south of the fit will be more Cost - effective than esperating the existed line trains cars on the Halsted Rail Atternative How do you use the following parks? (Check all that apply) Baseball / Softball / Playground Walking / Community Events Wendell Smith Park				measures?	impacts, and mitigation
Buses fitted the new Halsted Raal Alternative Line? Since Halsted Street is two lones vurner both North of South with a divider, it offers prove space than Michigan Avenue for 5 with a front of south of the fit will be more Cost - effective than esperating the existed line trains cars on the Halsted Rail Atternative How do you use the following parks? (Check all that apply) Baseball / Softball / Playground Walking / Community Events Wendell Smith Park	apid Trouset Cond	usma R	sidered	1 cons	Have CTX
both North & South with a divider, it offers prove space than Michigan Avenue for such a paropose a have to believe that it will be more Cost - effective than sperating the exis red-line trains/cars on the Halsted Rail Atternative How do you use the following parks? (Check all that apply) Baseball/ Softball/ Basketball Walking/ Jogging Community Events Other I do not u this part	Rail Alternative	of lets	nos. 1 to	n the	Ruces Alle
both North & South with a divider, it offers prove space than Michigan Avenue for such a paropose a have to believe that it will be more Cost - effective than sperating the exis red-line trains/cars on the Halsted Rail Atternative How do you use the following parks? (Check all that apply) Baseball/ Softball/ Basketball Walking/ Jogging Community Events Other I do not u this part	two lones running	est is	Sted Stu	. Hal.	Line? Sur
prove space than Michigan Aveloue for 5 veh a project of se charle to felieve that it will be more Cost-effective than operating the existed line trains cars on the Halsted Rail Afternative How do you use the following parks? (Check all that apply) Baseball/ Softball/ Basketball Walking/ Jogging Community Events Other Ido not use the following parks	ider it reffers	a dw	the usith	& Sons	both North
a forogradue el hand to felieve that it will be more Cost-effective than exerciting the existed line trains/cars on the Halsted Rail Atternative How do you use the following parks? (Check all that apply) Baseball/ Softball/ Playground Walking/ Community Basketball Wendell Smith Park					
How do you use the following parks? (Check all that apply) Baseball / Softball / Playground Jogging Events Other I do not u this park Wendell Smith Park	ene that it will	Let	les no of	e o	1 . DNC - DNO C
How do you use the following parks? (Check all that apply) Baseball / Softball / Playground Jogging Events Other I do not u this park Wendell Smith Park	enciration the existing	Here	effective.	of the	a paro faces
How do you use the following parks? (Check all that apply) Baseball / Softball / Playground Jogging Events Other I do not u this park Wendell Smith Park	ed Raid Atternative PV	o Hals	5 on to	iskar	Cen-line trai
Baseball / Softball / Playground Walking / Community Other I do not under this park Wendell Smith Park	- The following - fre				
Softball / Playground Walking / Community Other I do not use this part Wendell Smith Park Softball / Playground Jogging Events Other this part			10 10 10 10 10 10 10 10 10 10 10 10 10 1		
Wendell Smith Park	The state of the s	Walking /	Playground	Contract of the Contract of th	
	United	Jogging			
(99th Street / Principlin Avenue)	Events Other this park	Jogging			Wendell Smith Park
Fernwood Parkway	Other	Jogging			
aris 103rd Shoel)	Events Other this park	Jogging			Fernwood Parkway
Block Park (103rd Street / Harvard Avenue)	Events Other this park	Jogging			Fernwood Parkway (Egglosfon Avenue) Avenue) (Egglosfon Avenue (************************************







on the ne	U LIII	e Lyre	1131011	Floje		
This project is one part of expanding Chicago's mos						
Name Law	rence	Moore				
Address	P.O. BO	x 87288				
City	Chica	90	State	IL Zip	60680	1
Email Address	lawren	cemoure 2	Q Vahou	· (um		
Check here to also receive u			- /			
2006, 7 would be	That the be existing rider from to so all	Hy Soles hy Conge hy Conge he South on for on for	thon be stion a v option h East less con more j	t the gst ons and e suburbs t	ternative to term teress of North	East Opti Mal, and I wast Indi Bishup For
	Baseball / Softball / Basketball	Playground	Walking / Jogging	Community Events	Other	I do not use this park
Wendell Smith Park (99th Street / Phroblem Avenue)						白
Fernwood Parkway (Egglester Avenue Behreen Odla und 100rd Street)						B
Block Park (10,000 Street of Knowled Avenue)	П	П	П	П		14







This project is one part of the Red Ahead Program, CTA's comprehensive initiative for maintaining, modernizing, and

expanding Chicago's mos		/	ested in hearir	ng your thoughts	on the projec	ct. Please PRINT
Name OLIVER	W 5	WAN				
Address 310 E.	1072	Ti				
City CAICAGO			State	E FLA Zip	6067	18
Email Address						
Check here to also receive u	ipdates about o	ther projects along t	he Red Line.			
\A/IL = 1		and the same transfer				to the offet
What specific commen impacts, and mitigation	measures?	/	about the Re	ed Line Extension	n alternativ	es, potential
I HAVE N	D CON	ICERNS,	It.	5 8 60	od 1	HING
10 HAVEA	BETTI	ER WA	X, 70	TRAVE	R.	. /
LIVE 31	OE 1	07 St 1	OR	45 XRS	150	1
liME TOR	WS	10 ge	1 Son	WE EMY	ROMen	
		U				
How do you use the follo	owing parks	? (Check all tha	t apply)			
	Baseball / Softball /	Playground	Walking /	Community	Other	I do not use
	Basketball	r layground	Jogging	Events	o and	this park
Wendell Smith Park 199th Street / Princeton Avenuel	883					
Forewood Podewsy	- A		**	Mt.		
Fernwood Parkway (Edineston Avenus between 99th and 163rd Street)						



(Eggleston Avenue between 99th)

(103rd Street / Harvard Avenue)

Block Park



WE WANT YOUR INPUT

on the Red Line Extension Project

This project is one part of expanding Chicago's mos						
Name Bhy Che			ooted ii riediii	g your thoughto	sir trio projec	7. 1 10d00 1 1 iii 1 1
Address						
City			State	Zip		
Email Address Rhy	chell_	barnes	Patt.	net		
Check here to also receive			~			
the visual Dring con try to gir them. in the	Public to minunity we up s Propie w Area,	to find to find some pro	nore Jobs perty. Upset: p	nk Hals . I hope Please So	ted Rai People ave and	will d help
How do you use the foll	Baseball / Softball / Basketball	Playground	Walking / Jogging	Community Events	Other	I do not use this park
Wendell Smith Park 199th Street / Princeton Avecage						V
Fernwood Parkway	Call (10)	See	- 31		1000	February 19



V





This project is one part of t	he Red Ahea	ad Program, CTA	s comprehen	sive initiative for n	naintaining, r	nodernizing, and
expanding Chicago's mos	t-traveled rail	line. CTA is inter	ested in hearir	ng your thoughts	on the projec	ct. Please PRINT.
Name Velvetta 1 Address 400 E.	Joung					
Address 400 E.	11/11.	Sh				
Address / CC	HITM	SPV			101	2 (/
City Chicago			Stat	e IC Zip	6062	8
City Chicago Email Address Y No.	(ag/.	COM				
/			le series			
Check here to also receive u	pdates about o	ther projects along t	the Red Line.			
What specific comment	s or concer	ns do vou have	about the Re	ed Line Extension	n alternativ	es, potential
impacts, and mitigation					11,40,811,0010	,
		110	/ 0	,	n of	1
Please pro Chivent 90 filthy AND	VIDE	A Thou	igh cl	eaning &	of the	il .
alivent 90	the St	reet Sta	HON.	The Ste	ps as	2
Lilley AND	Vhe	escalat	or MAS	broke		
Tilling mil	Proc	Cocioni.	VUR	, vivice	-	
How do you use the follo	owing parks	? (Check all tha	it apply)			
	Baseball /	1	Walking /	Community	24.14	I do not use
	Softball / Basketball	Playground	Jogging	Events	Other	this park
Wendell Smith Park	Dasketball	The same of the sa			A	
199th Smet / Princeton Averuel						
Fernwood Parkway	100	35.0		The state of the s	7.0	777 1345
It agresion Avenue between 0300 and 103rd Shuell						
Block Park	The same of the same of	- Horizon			_	/
(109rd Street / Harvari) Avengo)						





on the Red Line Extension Project

Softball /

Basketball

Wendell Smith Park

Fernwood Parkway

Block Park

(99th Stroot / Princeton Avenue)

(Estable) Avenue of Avenue of Bath

(103rd Street / Hansavi Avenue)

Playground

	ogram, CTA's comprehensive initiative for maintaining, modernizing, and CTA is interested in hearing your thoughts on the project. Please PRINT
Name Velvetta Young	on the interested in reduing year tribagine on the project in today in
Address 400 E. 1114 Str.	eet
City Chicago	State IC Zip 60628
Email Address y Tvel Caol. Co	OM .
Check here to also receive updates about other pr	
Impacts, and mitigation measures? In future OUTVEACH IN FORMATION TO THE G DISTUIDUTE, SEND NON-	o you have about the Red Line Extension alternatives, potential of Opportunities Consider Gending available AND high Schools for aces, texts AND enaics for profits in the community and information where community us Don't have home computers
How do you use the following parks? (Ch	eck all that apply)
Baseball /	Walking / Community Other I do not use

Jogging



this park

X

X

M

Other

Events





This posters in a second of	the Deal Alexan	J.D OTA	la annual annual	-1 1-101-11-15 f	- state to to so -	
This project is one part of expanding Chicago's mos						
0001	P		5EII		or the project	ot. Flodoo Frinti
Name TRA		003				
Address 10744	50UTT-	+ WA	11AcE			
city Hicago	,		Ctot	TLL Zip	6068	78-
. /	1	7.1		The Sib		
Email Address CARL	- 1053	EII AT				
Check here to also receive u	ipdates about oti	her projects along t	the Red Line.			
What specific commen	ts or concern	s do you have	about the Re	ed Line Extensio	n alternativ	es, potential
immedia and milional and						
Will CONT	RACTO	1 BE F	AIN , 1	Hilling	4	
TAININ	19.					
	0					
How do you use the follo	owing parks?	(Check all tha	it apply)			
	Baseball /	Marian Co.	Walking /	Community	100	I do not use
	Softball / Basketball	Playground	Jogging	Events	Other	this park
Wendell Smith Park	Dasketball				-	
(99th) Street / Princeton Avenue)						
Fernwood Parkway	1000	/		1	1	
(Eggloston Avenue between 1971)		Z			Ø	
and 105rd Street) Block Park		10-10-		1		
1103rd Sheet / Havayl Avenuer						





on the Red Line Extension Project

13

Block Park

(103rd Sheet / Harvard Avenue)

00

This project is one part of expanding Chicago's mos		The second secon				The state of the s
	mary	WY	che	/		
Address 322	W	101 5	treel			
City Chan	Ť		State	1 C Zip	60 6	28
Email Address K	ZWYO	CHE	Ban	perito	ch.	net
Check here to also receive u	updates about off	ner projects along	the Red Line.		1	
What specific commen impacts, and mitigation		s do you have	about the Re	d Line Extension	on alternativ	es, potential
yang-	put is to	rais	ed be	do in want	su an	paclo
		· · · · ·	,	J		
How do you use the foll	owing parks?	(Check all tha	at apply)			
	Baseball /		Walking /	Community	Other	I do not use
4	Softball / Basketball	Playground	Jogging	Events	Other	this park
Wendell Smith Park (99th Street / Princeton Avenue)				×	X	
Fernwood Parkway	HIS ENDIN	10 mars		100	HARRIST TO	







on the Red Line Extension Project

This project is one part of the expanding Chicago's most Name Peter Address 9600 City Chicago Email Address photos Check here to also receive up	Taylor S. Praic	ie are	State	ng your thoughts	on the projec	t. Please PRINT.
What specific comment impacts, and mitigation CMAP I dentify excess eqpacaccess & come the Grey Linthan the Rechter the Rechte	measures? i.ed the i.ty on i.ty on i.ty on i.ty on i.ty on i.ty i.ty i.ty i.ty i.ty i.ty i.ty i.ty	the Met. to losel d be bo and i Rapid	ra Electory Westonght on Would Transit	ect in 21 tric to p	010 ut! novide Pullman h more	CTA 8 Hedwird quickly
now do you use the folic	Baseball / Softball /	Playground	Walking /	Community	Other	I do not use
	Basketball	riayground	Jogging	Events	Other	this park
Wendell Smith Park 199th Street / Princeton Avenue)						
Fernwood Parkway (Fix) Average conversionally and fixed Second						Ø
Block Park (108rd Street / Harvard Avenual)						R





This project is one part of the Red Ahead Program, CTA's comprehensive initiative for maintaining, modernizing, and

WE WANT YOUR INPUT

on the Red Line Extension Project

expanding Unicago's mos	t-traveled rail	line. CTA is inter	ested in nearing	ig your thoughts	on the project	ct. Please PRINT
Name Willard	McKer	212				
Address 0608 S	S. Wabo	ish				
city Chicago			State	e 1(Zip	6062	8
Email Address Wilro	Imckn;	2 @ yaha	2000			
Check here to also receive u	updates about of	t her projects along t	he Red Line.			
What specific commen	ts or concern	ns do you have	about the Re	ed Line Extension	n alternativ	es, potential
impacts, and mitigation	n measures?					100000000000000000000000000000000000000
I have no	congern	5 ather	than 1	startial	noch	[2005 \
11 /		omaine			Hais	Draier
to be com			. 1	ng overal	U.P n	o buses
should be	4	for this			erwis	e l
Dersonall	" wal		1	a con	plete	and
	Pure.			oc com	1	-0.04
V 1 0						
How do you use the foll	owing parks?	(Check all tha	t apply)			
	Baseball / Softball /	Playground	Walking /	Community	Other	I do not use
	Basketball	riayground	Jogging	Events	Other	this park
Wendell Smith Park (99th Street / Princeton Avenue)						
Fernwood Parkway			1		1045	
(Egglöston Avenus birkveen 99th and 103rd Street)	U					
Block Park						18.0

11/3/d Sheet / Harvard Averusal





This project is one part of the Red Ahead Program, CTA's comprehensive initiative for maintaining, modernizing, and expanding Chicago's most-traveled rail line. CTA is interested in hearing your thoughts on the project. Please PRINT.

WE WANT YOUR INPUT

on the Red Line Extension Project

Name MARGUERO	KE SACO	65	.,,,,,,,,,,,,,,,,,,,,,,,,,,,,,,,,,,,,,,			
Address 755	110	Place				
City Chicago			State	I (Zip	608	27
Email Address MARGL	LERITE 1	1550 VA				,
Check here to also receive u		- 1				
What specific commen impacts, and mitigation		ns do you have			n alternativ	es, potential
	BE GRE	I of DA	E0 15 1	Neluded.	THE !	DIAGRAMS
WAS A GRAAT	- IVEA.	Good V	ISION.	NOW IN		Ail Would
help the	WES +	hat 15	NONE	BELIEVERS.		
130th -						
* Not Down	N HALS	ited				
PACIFIC	c (YES					
,	1	/				
		Section 1 min				
How do you use the foll		? (Check all tha	t apply)			
	Baseball / Softball /	Playground	Walking /	Community	Other	I do not use
	Basketball		Jogging	Events		this park
Wendell Smith Park (V9th Street / Princeton Avenue)	A					
Fernwood Parkway	X					
nen Historisticet	A					
Block Park	/				4	1940

(Tutsral Street / Harvatri Avenuer





on the Red Line Extension Project

This project is one part of the Red Ahead Program, CTA's comprehensive initiative for maintaining, modernizing, and expanding Chicago's most-traveled rail line. CTA is interested in hearing your thoughts on the project. Please PRINT.

lame	eled rail line. CTA is interested in hearing your tho	
Address		
City	State	_ Zip
mail AddressCNE/SON	egagde-org	
	about other projects along the Red Line.	
	concerns do you have about the Red Line Ex	tension alternatives, potential
impacts, and mitigation mea	sures?	
The FAR SOLH	h side AN South Subur	65 ARE SOME
of the most	economically disadvantegion with little to	taged AREAS IN
jobs. All e	other AREAS of the	city has rapid
transit to be	eyoud the city limits.	Halsted
this! wou	ild be the closes	t to Accomplish
low do you use the following	parks? (Check all that apply)	
	eball /	

	Baseball / Softball / Basketball	Playground	Walking / Jogging	Community Events	Other	I do not use this park
Wendell Smith Park (99th Street / Proceton Avenue)						
Fernwood Parkway (Egylestor Avenue helyeen some (avt. taskid Street)						
Block Park (Ed3rd Sheet / Renard Average)						4







This project is one part of the expanding Chicago's most						
	A /	serly				
Address		- 1				
City			State	Zip		
Email Address						
Check here to also receive up	odates about of	her projects along t	he Red Line.			
What specific comment impacts, and mitigation	measures?					
How m	any	black	Cor	trac	Tors	5
and bus	ines	smer	n Wi	11 wo	rkc	on
this 2	bill	ion de	ollar	proje	ct?	
95700	ofth	e bus	iness	show	ild	be
How do you use the follo	O V I wing parks	Check all tha	ntrac tapply)	tors		
	Baseball / Softball / Basketball	Playground	Walking / Jogging	Community Events	Other	I do not use this park
Wendell Smith Park (99th Street / Philoetain Avenue)						
Fernwood Parkway (Eggesten Avenus between Suth) and 103 rd. Street						
Block Park (1) 3rd Street / Harvard Avenue)						







This project is one part of the Red Ale expanding Chicago's most-traveled in			
Name			
Address			
City	St	ate Z	ip
Email Address			
Check here to also receive updates about	It other projects along the Red Line.		
is a disc	rale so ca grace to to f. Where the meeten	tled'heb	set-ups lack the
Baseball Softball	Walking	Community	Other I do not use









This project is one part of expanding Chicago's mos						
Name Math	The second secon	ly lkar		ig your triougnito	orrano proje	0111100001111111
	63 S	Vernon	Apt	3		
city _ Ghirago			Stat	e _ IL _ Zip	60628	
mail Address/	MATWAL	HER8 00 0	policom			
Check here to also receive u	ipdates about ot	her projects along t	the Red Line.			
What specific commen		ns do you have	about the R	ed Line Extension	n alternativ	ves, potential
impacts, and mitigation	measures?	that dem	olition	will be giv	but	no extensi
will take	01414	in the	foresee	will begin	yre,	
						-
low do you use the foll	owing parks?	(Check all tha	t apply)			
	Baseball / Softball /	Playground	Walking /	Community	Other	I do not use
Wendell Smith Park	Basketball		Jogging	Events		this park
199th Street / Princeton Avenue			X	A		
Fernwood Parkway Egyleston Avenue hetween 99th and 103rd Street			Ø		A	
Block Park 103irt Street (Harvard Avenue)		П	M	П		





This project is one part of the expanding Chicago's most-		•				
Name ROBERT C						
Address 9191 5,	BURNSI	DE AVE.	CHICAG	u ,		
City CHICAGO			State	IL Zip	6061	9
Email Address						
Check here to also receive up	odates about ot	ther projects along th	he Red Line.			
What specific comments impacts, and mitigation	measures?					
WHERE I LIVE	+ L AM	CENERA	ABOUT ,	HE TO -	51 31	AT PON,
A SAFE CLE	1 Par	MUILT - L	to Go	AUTOS &	PINES	1105, 05 95 th
STREET STAT	TAN.	CRIN 20	13 POR	AUTOS	DIRES	AI 10 =
3777						
How do you use the follow	wing parks'	? (Check all tha	t apply)			
Bereloven.	Baseball /	Tall Mark	Walking /	Community	dian.	I do not use
	Softball / Basketball	Playground	Jogging	Events	Other	this park
Wendell Smith Park (99th Street / Princeton Avenue)						V
Fernwood Parkway (Eggleston Ävenue beliveen 99th and 108rd Street)						
Block Park (103rd Street / Harvard Avenue)						U







This project is one part of the expanding Chicago's most-						
Name Cynthia +	()	EVOU GR	1			
Address 10505	5. GRE	EN STRE	it			
City CHICAGO			State	Zip Zip	60643	
Email Address <u> </u>	vite o.	sbc globa	l,net			
Check here to also receive up	dates about otl	ner projects along th	ne Red Line.			
What specific comments		s do you have	about the Re	ed Line Extension	n alternative	es, potential
the Hulsted k	measures?	ternative	Should.	not bear	option	2.
				Halsfed is		with
rush hour traff		he a.m.	1	1 A	. /	the vail
line Would be	awful,	the tra	Cn //	12 1	un stop	s would
be awful as w	ellas.	the look	of the	Overhead	2 trade	Si
Ilive one Street	t West.	of Halsf	uland	, Would !	definal	dy not
Want the ext	enmon	to runc	down H	alstid,	Econon	ic developmen
15 always good to	or a lo	munity,	but hou) do we Ki	10w the E	extension
		EALLY		r Commu	nity?	
How do you use the follow		(Check all that	apply)		V	
	Baseball / Softball / Basketball	Playground	Walking / Jogging	Community Events	Other	l do not use this park
Wendell Smith Park (99th Street / Princeton Avenue)						X
Fernwood Parkway (Eggleston Avenue between 95th and 103rd Street)				Ø	D	
Block Park (103rd Street / Harvard Avenue)						M







on the Red Line Extension Project

This project is one part of the Red Ahead Program, CTA's comprehensive initiative for maintaining, modernizing, and expanding Chicago's most-traveled rail line. CTA is interested in hearing your thoughts on the project. Please PRINT.

expanding Chicago's most	-traveled rail	ine. CTA is intere	ested in hearing	g your thoughts	on the projec	t. Please PRINT.
Name						
Address						
City	t+160m	ivory =	State	zip	· CON	
Check here to also receive up	odates about ot	her projects along to	ne Red Line.			
What specific comment impacts, and mitigation		s do you have	about the Re	d Line Extensio	n alternative	es, potential
1) DOS C	cquire	3 a 1	natch	7ur	Juna	15. Han
addition	91 70	nois ?	Zi) u	Dill th	e ad	ditional
3. What is	lded 5 the	Dudge	t for	this J	projee	t ?
Without a	Clear	Finar	for ag	proval	pres	me publication
How do you use the follow	owing parks	? (Check all tha	t apply)			
LIKE THIS	Baseball / Softball / Basketball	Playground	Walking / Jogging	Community Events	Other	I do not use this park
Wendell Smith Park (99th Street / Princeton Avenue)		A		Ø		
Fernwood Parkway (Eggleston Avenue between 99th and 103rd Street)						
Block Park (103rd Street / Harvard Avenue)						



Additional Commen						
The	entir	o Dla	M 51	harled.	So 50	bmitted Thephry-out p
be Fire	e ant	eronial	9.5 0	Stumo	da	Trophy
Shorto	1 harro	4/10	Cinz	th 25 th	M 2 a	1-017
Jina	1000	Luder 4	1 01	2000	, ca	y corp
Aran	icial i	Duger	45	well	•	
-						
-						
						-
-						

Thank you for attending this CTA Red Line Extension Project open house.

Comments may also be submitted via mail or e-mail to: Chicago Transit Authority, Strategic Planning, 10th Floor, 567 W. Lake Street, Chicago, IL 60661-1465



RedExtension@transitchicago.com



transitchicago.com/redeis



facebook.com/thecta



@cta

Para informacion en Espanol, llame al (312) 681-2807 Customer Information: (888) YOUR-CTA (888 968-7282)





on the Red Line Extension Project

(103rd Street / Harvard Avenue)

This project is one part of expanding Chicago's mos					0.	
Name Clinnette	Cain	United	1 1/01 6	OR.		
Address 727 U). Very	ont	J			
city (hicago			State	TZ Zip	6062	2
Email Address annette	caindy	mail. con	1			
Check here to also receive u	pdates about otl	ner projects along t	he Red Line.			
What specific comment impacts, and mitigation he hark	measures? No iou	IN Mak	5 th d . C.	od Line Extension	-1	es, potential
	Baseball / Softball / Basketball	Playground	Walking / Jogging	Community Events	Other	I do not use this park
Wendell Smith Park (99th Street / Princeton Avenue)						-
Fernwood Parkway (Eggleston Avenue between 99th and 103rd Street)						
Block Park					100	1000







on the Red Line Extension Project

This pro	ject is one part of the R	Red Ahead Program, CTA	s comprehensive initiativ	ve for maintaining, modernizing, a	nd
expand	ing Chicago's most-trav	veled rail line. CTA is intere	ested in hearing your tho	oughts on the project. Please PRIN	VT.
Nama	Lenhardo	GILLONT			

Leonardo	Glibert			
11200	Peorla			
CHG-0		TI MANAGE COM	State IL Zip	60643
ddress lead	eegilbert	-@ ao1	com	
	•			
ts, and mitigation me	asures?			n alternatives, potential
T DOWN	Halsted	option)	
lease in	vestigate	any	other	
UP option	35	l		
· · · · · · · · · · · · · · · · · · ·				
-	k here to also receive update specific comments or ets, and mitigation me	cttoo cttoo ddress leadeegilbert k here to also receive updates about other projects a specific comments or concerns do you ets, and mitigation measures?	ctto-O ddress leadegilbert along the Red Line specific comments or concerns do you have about the sts, and mitigation measures?	CHGO State IL Zip charges leadeegilberto aol. com k here to also receive updates about other projects along the Red Line. specific comments or concerns do you have about the Red Line Extensions, and mitigation measures?

How do you use the following parks? (Check all that apply)

	Baseball / Softball / Basketball	Playground	Walking / Jogging	Community Events	Other	I do not use this park
Wendell Smith Park (99th Street / Princeton Avenue)						Z
Fernwood Parkway (Eggleston Avenue between 99th and 103rd Street)						Z
Block Park (103rd Street / Harvard Avenue)						2





Fernwood Parkway
(Eggleston Avenue between 99th)

(103rd Street / Harvard Avenue)

and 103rd Street) Block Park



WE WANT YOUR INPUT

This project is one part of expanding Chicago's mos						
Name GWEND		SCEEN				
Address MO134	South	MAY	Shreet			
city Chicago			State	e / Zip	60	443
Email-Address						
Check here to also receive	updates about oth	ner projects along i	the Red Line.			
What To age of	Increased The reased The jobs concer Lee herry	Stream in ship? What traffic is will from the field from the for out	to those of Tis the vis ntroduces this par of the cam	winurities (Ma disme of Juder increased ex	s experte ols. What I will Up	Had will this Dato while Fare ey be Hitzated M as well
How do you use the foll	Baseball /		Walking /	Community		l do not use
	Softball / Basketball	Playground	Jogging	Events	Other	this park
Wendell Smith Park (99th Street / Princetori Avenue)						P



MAY 12, 2014 (MONDAY) : NT EMEN: 1) PLEASE KEEP MY NAME ON YOUR AILING LIST FOR PROGRESS AND UPDATES ON HE 2014 RED LINE EXTENSION. 1) I AM A REGULAR RIDER ON THIS BRANCH ND HAVE FOLLOWED THE CITY'S PROGRESS FOR NO YEARS. THE EXTENSION IS A LONG-NEEDED, UCH OVERDUE CONVENIENCE FOR ALL RIDERS. 3.) ANY FURTHER MAILINGS, PLEASE INFORM 1E THROUGH REGULAR TINITED STATES POSTAL YELLVERY SERVICE. I AM A RETIRED U.S. JITIZEN AND CONCERNED ABOUT IMPROVED RANSPERTATION SERVICE IN THE CITY AND SUBURBS. Mr. Victor Barr

From: Carolyn Dellutri [mailto:cdellutri@downtownevanston.org]

Sent: Monday, May 12, 2014 8:45 AM

To: Red Extension

Subject: Happy New Year

Thank you for your e-mail. I no longer work for Downtown Evanston.

Please contact Matt DiNello at 847-866-6319 (mdinello@downtownevanston.org) Carolyn Dellutri

Sent: Tuesday, May 13, 2014 1:07 PM

To: WheelerGrange, Robyn

Subject: RE: Please add me to the project mailing list. Thank you.

Thank you for your interest in the Red Line Extension Project. We will add you to our contact list and make sure you receive all future communications.

RedExtension@transitchicago.com

Strategic Planning & Policy Chicago Transit Authority 567 W. Lake Street Chicago, IL 60661-1465

From: WheelerGrange, Robyn [mailto:Robyn.WheelerGrange@mail.house.gov]

Sent: Tuesday, May 13, 2014 3:01 PM

To: Red Extension

Subject: Please add me to the project mailing list. Thank you.

robyn.wheelergrange@mail.house.gov

Sent: Wednesday, May 14, 2014 12:17 PM

To: ifiworld2.

Subject: RE: CTA Red Line Extension Open House

Martin,

Thank you for your interest in the Red Line Extension Project.

We appreciate your input and thank you for taking the time to provide comments. We will take your comments into consideration as we develop the Draft Environmental Impact Statement. Please visit our webpage at www.transitchicago.com/Redeis to learn more about the project and to follow the progress of the Draft Environmental Impact Statement.

RedExtension@transitchicago.com

Strategic Planning & Policy Chicago Transit Authority 567 W. Lake Street Chicago, IL 60680-1465 Fax: (312) 681-4297

From: ifiworld2 . [mailto:ifiworld@gmail.com]
Sent: Tuesday, May 13, 2014 4:17 PM

To: Red Extension

Subject: CTA Red Line Extension Open House

Sirs:

Although I will not be able to attend the public hearing, I suggest the CTA expand its plan for the Red Line Extension to include the line to extend to just north of I-80 in Lansing with a terminus, triple-decker garage parking area (Kiss n' Ride) with bicycle racks, and rail yard there for all south suburban rides to get to the Loop, with a stop at 159th Street near the River Oaks Mall in Calumet City and one stop at Sibley Boulevard.

Sincerely,

Martin Edward Lewis ifiworld@gmail.com

Sent: Wednesday, May 14, 2014 12:16 PM

To: Jon Samuel

Subject: RE: Red Line Extension

Jon,

Thank you for your interest in the Red Line Extension Project.

We appreciate your input and thank you for taking the time to provide comments. We will take your comments into consideration as we develop the Draft Environmental Impact Statement. Please visit our webpage at www.transitchicago.com/Redeis to learn more about the project and to follow the progress of the Draft Environmental Impact Statement.

RedExtension@transitchicago.com

Strategic Planning & Policy Chicago Transit Authority 567 W. Lake Street Chicago, IL 60680-1465 Fax: (312) 681-4297

From: Jon Samuel [mailto:jonsamuel32@yahoo.com]

Sent: Tuesday, May 13, 2014 9:47 PM

To: Red Extension

Subject: Red Line Extension

I'm open to just about every option except for the Halsted option because that will go to Halsted & 127th, but it won't serve Altgeld Gardens, as residents there feel isolated from the rest of Chicago. I think that the existing #34 South Michigan should be served with articulated buses. I'd go with you purchasing whole new articulated buses or purchasing and refurbishing articulated buses previously used by another transit agency (as well as if your final decision is to implement the BRT route).

Sent: Wednesday, May 14, 2014 12:15 PM

To: Judy Hartmann

Subject: RE: red line expansion

Judy,

Thank you for your interest in the Red Line Extension Project. We will add you to our contact list and make sure you receive all future communications.

RedExtension@transitchicago.com

Strategic Planning & Policy Chicago Transit Authority 567 W. Lake Street Chicago, IL 60661-1465

From: Judy Hartmann [mailto:judy@integritywallpanel.com]

Sent: Wednesday, May 14, 2014 12:37 AM

To: Red Extension

Subject: red line expansion

Please put me on the list my factory is to he west of the tracks on 109th street. I have a facility of 10,000 feet where we fabricate panels for high rise construction

Judy Hartmann judy@integritywallpanel.com

Sent: Wednesday, May 14, 2014 12:14 PM

To: NANCY WIMBERLY

Subject: RE: Request for Newsletters

Nancy,

Thank you for your interest in the Red Line Extension Project. We will add you to our contact list and make sure you receive all future communications.

RedExtension@transitchicago.com

Strategic Planning & Policy Chicago Transit Authority 567 W. Lake Street Chicago, IL 60661-1465

From: NANCY WIMBERLY [mailto:9137psnw@sbcqlobal.net]

Sent: Wednesday, May 14, 2014 2:07 PM

To: Red Extension
Cc: NANCY WIMBERLY

Subject: Request for Newsletters

5/14/14

To Whom It May Concern:

Please put me on the list to receive Newsletters and other bulletins and information from CTA. My E-mail is 9137psnw@sbcglobal.net

Thanks.

Nancy Wimberly

Sent: Monday, May 19, 2014 6:25 AM

To: Claire Williams

Subject: RE: add me to email list

Thank you for your interest in the Red Line Extension Project. We will add you to our contact list and make sure you receive all future communications.

RedExtension@transitchicago.com

Strategic Planning & Policy Chicago Transit Authority 567 W. Lake Street Chicago, IL 60661-1465

From: Claire Williams [mailto:sag19@sbcglobal.net]

Sent: Wednesday, May 14, 2014 4:40 PM

To: Red Extension

Subject: add me to email list

please add me to the emailing list for the CTA red line extension.

Sent: Monday, May 19, 2014 6:25 AM

To: Tondelya Subject: RE: Informed

Tonya,

Thank you for your interest in the Red Line Extension Project. We will add you to our contact list and make sure you receive all future communications.

RedExtension@transitchicago.com

Strategic Planning & Policy Chicago Transit Authority 567 W. Lake Street Chicago, IL 60661-1465

----Original Message-----

From: Tondelya [mailto:tondelya@aol.com] Sent: Wednesday, May 14, 2014 10:18 PM

To: Red Extension Subject: Informed

Please keep me informed with the red extension process due to the fact I might get affected my this change.

Tonya McDonald 99th and Yale Ave

Sent from my iPad

From: Red Extension

Sent: Monday, May 19, 2014 10:09 AM

To: 'Kara Mitchell' **Subject:** RE: Red Line

Thank you for your interest in the Red Line Extension Project.

We appreciate your input and thank you for taking the time to provide comments. Please visit our webpage at www.transitchicago.com/Redeis to learn more about the project and to follow the progress of the Draft Environmental Impact Statement.

RedExtension@transitchicago.com

Strategic Planning & Policy Chicago Transit Authority 567 W. Lake Street Chicago, IL 60680-1465 Fax: (312) 681-4297

From: Kara Mitchell [mailto:Kara.Mitchell@EEOC.GOV]

Sent: Thursday, May 15, 2014 11:48 AM

To: Red Extension **Subject:** Red Line

I hope the extension is better constructed than the 87th street station which has dripping overhead now it is both the north and side steps) and puddles of water coming in from the coves (north and side).

----Original Message-----

From: North Red & Purple Modernization Sent: Tuesday, May 20, 2014 1:26 PM

To: Red Extension; Feedback

Subject: FW: Contact List For Meetings

Sending this to you for other transit projects.

Best, Steve

-----Original Message-----

From: Dominic Morris [mailto:tnnfpen1@icloud.com]

Sent: Tuesday, May 20, 2014 12:31 PM To: North Red & Purple Modernization Subject: Contact List For Meetings

Please add me to the list for future public meetings relating to all transit projects.

Regards,

Dominic Morris dominicmorris2013@gmail.com

From: Red Extension [mailto:redextension@transitchicago.com]

Sent: Wednesday, May 21, 2014 7:09 AM

To: Jennifer Cobb

Subject: RE: Mailing List

Jennifer,

Thank you for your interest in the Red Line Extension Project. We will add you to our contact list and make sure you receive all future communications.

RedExtension@transitchicago.com

Strategic Planning & Policy Chicago Transit Authority 567 W. Lake Street Chicago, IL 60661-1465

From: Jennifer Cobb [mailto:randomuser1105@gmail.com]

Sent: Tuesday, May 20, 2014 10:08 PM

To: Red Extension **Subject:** Mailing List

Hello, I would like to be added to the mailing list. Thank you.

-Jennifer Cobb

----Original Message-----

From: Red Extension [mailto:redextension@transitchicago.com]

Sent: Wednesday, May 21, 2014 7:20 AM

To: Arlene Echols

Subject: RE: Comments on the Red Line Extension

Arlene,

Thank you for your interest in the Red Line Extension Project.

We appreciate your input and thank you for taking the time to provide comments. We will take your comments into consideration as we develop the Draft Environmental Impact Statement. Please visit our webpage at www.transitchicago.com/Redeis to learn more about the project and to follow the progress of the Draft Environmental Impact Statement.

RedExtension@transitchicago.com

Strategic Planning & Policy Chicago Transit Authority 567 W. Lake Street Chicago, IL 60661-1465 Fax: (312) 681-4297

----Original Message-----

From: Arlene Echols [mailto:aechols1979@gmail.com]

Sent: Tuesday, May 20, 2014 11:08 PM

To: Red Extension

Cc: ctc-tribletter@tribune.com

Subject: Comments on the Red Line Extension

Chicago Transit Authority, Strategic Planning 567 W Lake St, 10th Fl Chicago, IL 60661-1465

May 20, 2014

Dear Madam or Sir,

I attended the Open House for the Red Line extension on May 13, and I have several concerns about the project. The overriding issue is that inadequate funds are being committed to such a major project, and because of the inadequacy of the funding, the options for and the scope of the extension are severely limited to the point that the finished product will be a solution that disrupts many, and adequately serves the transportation needs of few.

A subway is needed. Any train that travels above ground will cast a pall on any throughway that it is over or near. The support posts and the overhead structure will be intrusive to the street scape, and the clamor of the train and the announcements from the train will be a permanent noise nuisance to people blocks away.

The Halsted overhead alternative is not likely to appeal to anyone with property along the route. What business would welcome an overhead transit structure in front of it? What household would want the noise of an above ground train anywhere within hearing? What pedestrian would choose to walk along a street covered by a set of train tracks? An above Halsted train will take a throughway that needs to be lifted up, and turn it into a street that upstanding members of the community try to avoid. Not so for the less upstanding members. The structure and support posts will provide many opportunities for graffiti and for thieves and lawbreakers to hide behind to the detriment of any pedestrians unwise enough to walk down the street.

The Michigan Avenue Bus Rapid Transit is rapid in name only. While the route would serve many, the bus will not be rapid, and will do little more than give true BRT a bad name. I learned at the open house that the BRT will be only 5 minutes faster than the present #34 Michigan. This, as you well know, is nothing like Bus Rapid Transit.

The locally preferred alternative is preferable only because it is the least disruptive to businesses and homes along and near Halsted. The train stations do not seem to serve areas populated by any significant population, and the while the end of the line is nicely located to serve Indianans and suburbanites who want to park and ride, the main purpose of the line should be to serve south siders whose rapid transit needs have been long ignored.

The scope and permanency of any rapid transit project is great enough that accommodation for the future success of the neighborhood should be taken into account before abandoning an option because it's too expensive. If the project cannot be done right, then increased and timely bus service should be added to the affected streets, and the funds should be banked until such time as a commitment to adequate funding can be made. Please do not impose this permanent, noisy, unsightly, and potential crime haven on a thoroughfare that needs a subway.

Sincerely,
Arlene Echols
11329 St Lawrence
Chicago, IL 60628
AEchols1979@gmail.com
773-821-1637

From: Red Extension [mailto:redextension@transitchicago.com]

Sent: Wednesday, June 18, 2014 1:42 PM

To: 고두종

Subject: RE: inquiries for project schedule and condition of eligibility

Thank you for your interest in the Red Line Extension Project.

CTA is currently preparing the Draft Environmental Impact Statement. Future phases of the project, which include the Final Environmental Impact Statement, Engineering, and Construction are currently not funded and project schedule is dependent on federal reviews and approvals and funding availability.

Please visit our webpage at www.transitchicago.com/Redeis to learn more about the project and to follow the progress of the Draft Environmental Impact Statement. We will continue to update the webpage with new information as it becomes available.

RedExtension@transitchicago.com

Strategic Planning & Policy Chicago Transit Authority 567 W. Lake Street Chicago, IL 60680-1465 Fax: (312) 681-4297

From: 고두종 [mailto:doojong@hyundai-rotem.co.kr]

Sent: Tuesday, June 17, 2014 5:13 AM

To: Red Extension

Subject: inquiries for project schedule and condition of eligibility

Dear Sir/Madam:

This is Doojong KOH, working for Hyundai-Rotem Company (train and railway system provider) and got informed this project today.

I will be appreciated if you inform its project schedule and qualifications for joining this bidding.

Best regards,

Doojong KOH

GQR- 2015 Global Quality Rotem

고두종 Koh Doojong

철도시스템영업팀 | 과장 | PMP

Railway System Sales & Marketing Team | Manager | PMP

Hyundai Rotem Company T 02 3464 7237 M 016 265 4546 doojong@hyundai-rotem.co.kr

상기 메일은 지정된 수신인만을 위해 발송되는 것으로서 보안을 유지해야 하는 정보 및 관련 법령에 따라 보호되는 영업비밀 등을 포함하고 있을 수 있습니다. 본 메일에 포함된 정보를 권한 없이 보유, 전송, 공개, 배포, 복사 또는 사용하는 것은 엄격하게 금지되어 있습니다. 만약 귀하가 지정된 수신인이 아닌 경우 회신메일로 발신자에게 연락하여 주시고, 원본 및 사본과 첨부 문서를 모두 삭제하여 주시기 바랍니다. 협조하여 주셔서 감사합니다.

The above message is intended solely for the named addresses and may contain trade secret or privileged and confidential information otherwise protected under applicable law. Any unauthorized dissemination, distribution, copying or use of the information contained in this e-mail is strictly prohibited. If you have received this e-mail in error, please immediately notify the sender by e-mail and destroy any and all electronic or other copies of the original message and attachments. Thank you for your cooperation.

From: Red Extension

Sent: Wednesday, June 18, 2014 3:43 PM

To: 'Rod Muir'

Subject: RE: Opening Year of the Red Line extension

Rod,

Thank you for your interest in the Red Line Extension Project.

CTA is currently preparing the Draft Environmental Impact Statement. Future phases of the project, which include the Final Environmental Impact Statement, Engineering, and Construction are currently not funded and project schedule is dependent on federal reviews and approvals and funding availability.

Please visit our webpage at www.transitchicago.com/Redeis to learn more about the project and to follow the progress of the Draft Environmental Impact Statement. We will continue to update the webpage with new information as it becomes available.

RedExtension@transitchicago.com

Strategic Planning & Policy Chicago Transit Authority 567 W. Lake Street Chicago, IL 60680-1465 Fax: (312) 681-4297

From: Rod Muir [mailto:rodmuir@sympatico.ca]
Sent: Wednesday, June 18, 2014 9:08 AM

To: Red Extension

Subject: Opening Year of the Red Line extension

Dear Madam or Sir; Can you tell me plse the current anticipated opening Year of operation of the Red Line extension all the way down to 130st I expect it's 2020 or beyond? Thanks Rod Muir