


Chicago Transit Authority

Community Meeting #1

Lawrence to Bryn Mawr Under 'L' Activation



Community Meeting #1 Run-through



Introduction Alderperson Welcome Activation Overview Site Design Overview Schedule

Site Site Analysis Ideation

cta

Next Steps Engagement Explanation • Goal of Today:

Capture your feedback regarding use, aesthetics, concerns, and opportunities

Speakers

cta.

Alderperson

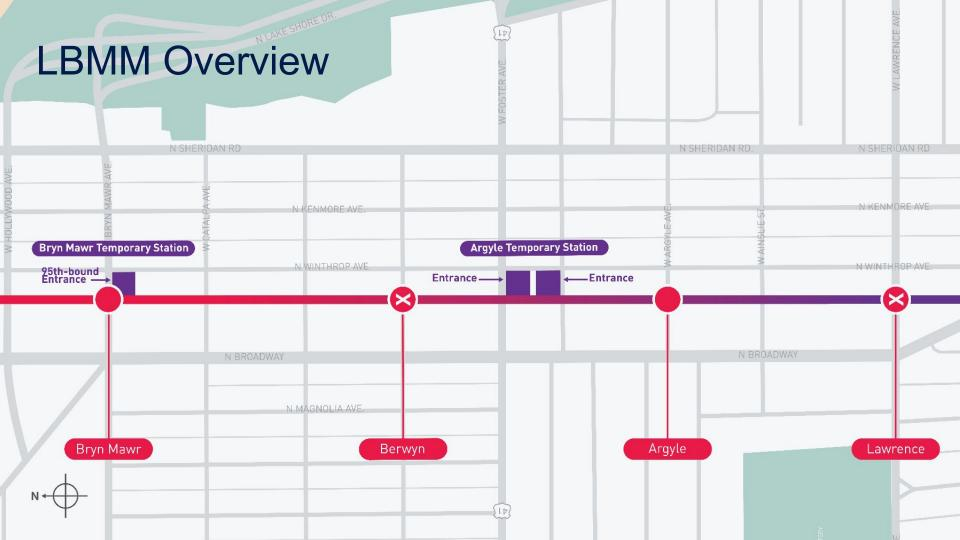
CTA

Emily Ryan - RPM Project Manager Jeff Wilson - RPM Director of Government and Community Relations


• Site Design Group

3

Brenda Kiesgen - Project Manager Samantha Shui - Designer



Activation Overview




Activation Goals

- Take advantage of this rare and historic opportunity to create a vision for more than a mile of new, open space under CTA tracks
 - Hold a truly interactive community process: Neighbors and customers tell us what they would like to see block by block
 - Create a blueprint that illustrates the block-by-block vision and framework that will benefit the community while protecting CTA track infrastructure



New CTA Red and Purple Line Track Structure 0 cta.

New CTA Red and Purple Line Track Structure



Fun Facts:

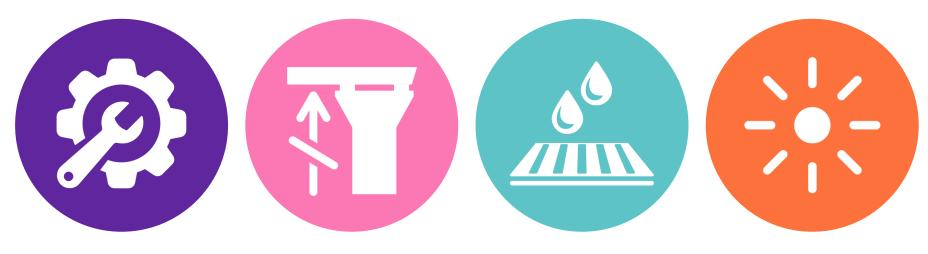
1,555 segments

Depth of caissons - 65'

Length of new structure - 16,021' about 3 miles

Height of new structure +/- 14'-9" above the roadway

Site Constraints



Ensure CTA equipment access is maintained

CE.

No attachments to the elevated track

Protect underground stormwater and utility systems Limited sunlight

Safety and Security

- New lighting will be installed under the new structure to increase visibility
 - Attention to sight lines and promotion of active uses
 - Ongoing coordination with the Chicago Police Department, elected officials, and social service agencies



Schedule

Ideation

- Site Analysis & Precedent Studies
- Public Meeting #1

January 2024

Concept Development

- Block by Block Concept
- Public Meeting #2

Spring 2024

Framework Plan

- Final Report
- Public Meeting #3

Summer 2024


Build

Completion of Demonstration Site

Late 2025



site design group, Itd. (site) Overview








site design group, Itd. (site) Overview



Henry Palmisano Park, Bridgeport



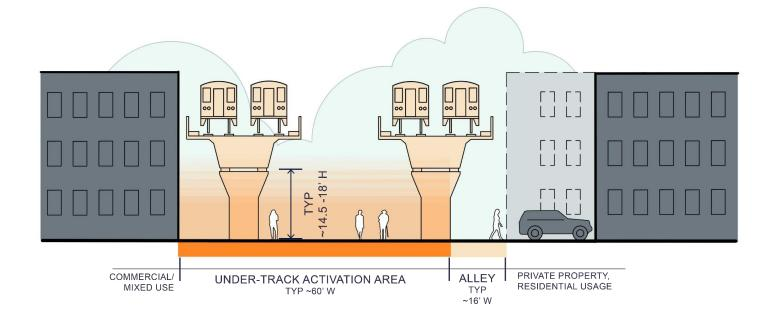
site design group, Itd. (site) Overview



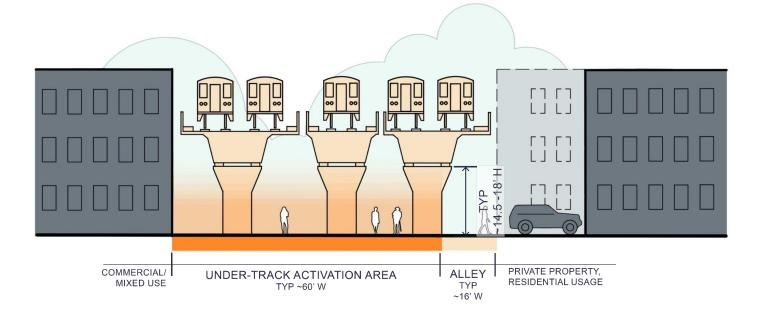


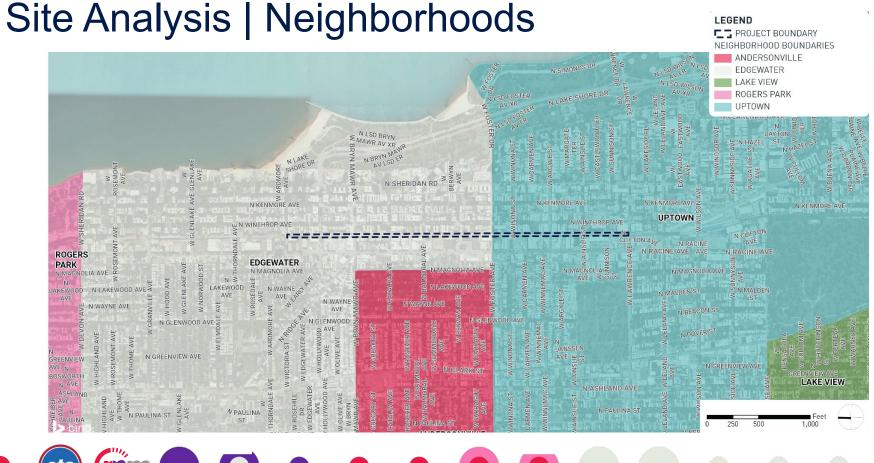
Site Analysis

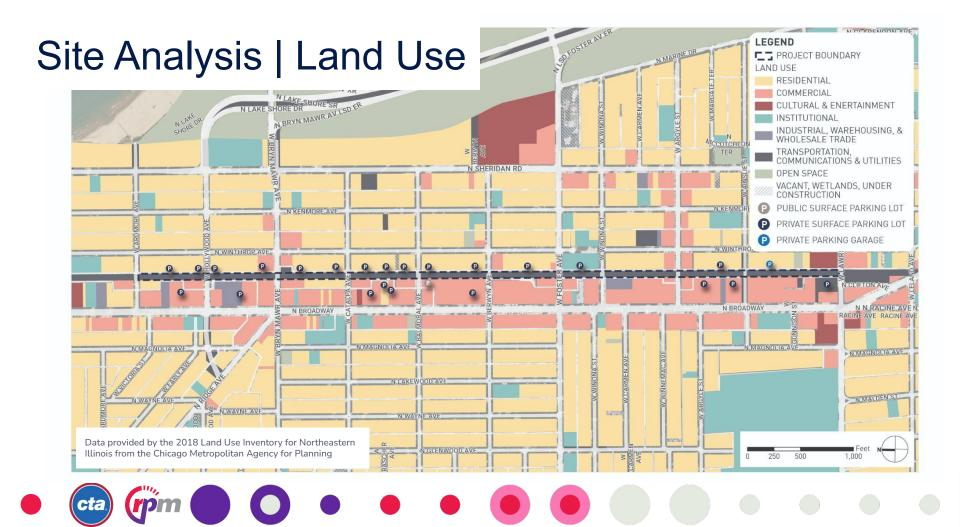
New CTA Red and Purple Line Track Structure

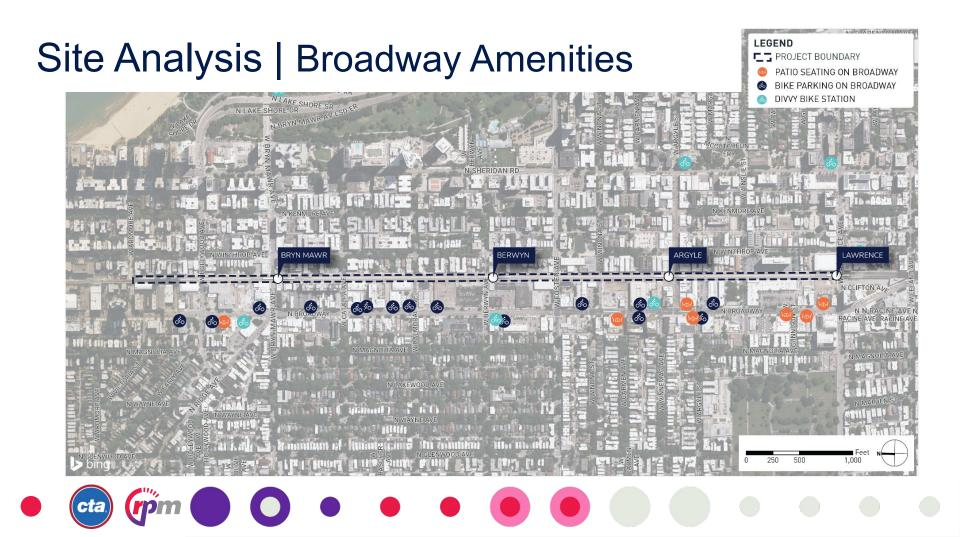


New CTA Red and Purple Line Track Structure



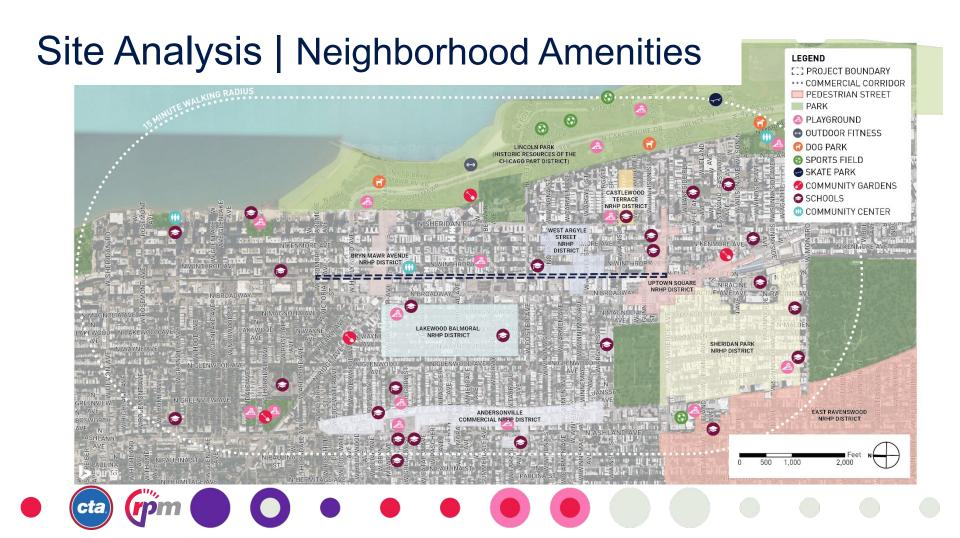






Site Analysis| Transit / Traffic





Case Studies 0 cta. m

The Underline | Miami, FL



Cta
Image: Cta</ta

The Underline | Miami, FL





I-5 Underpass Activation | Seattle, WA



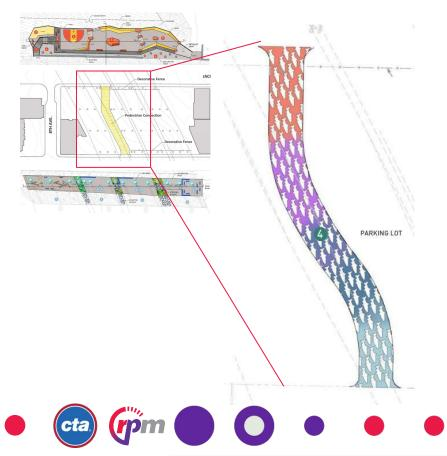
SAFETY







I-5 Underpass Activation | Seattle, WA



CULTURAL INSPIRATION



Otowa Children's Park | Tokyo, Japan





Otowa Children's Park Tokyo, Japan



Garden Zone

cta

Wellness Zone

Play Zone

Underground Ink Block | Boston, MA



Underground Ink Block | Boston, MA

cta



Seart-Sylvia Park | Auckland, New Zealand



(Extra)Ordinary Arboretum | Seoul, South Korea





(Extra)Ordinary Arboretum | Seoul, South Korea





Mood Options 0 cta. m

Mood 1







Warm, Textural, Welcoming, Contemporary



GE.















Rustic, Natural, Peaceful, Green Space

(mm/

cta








37





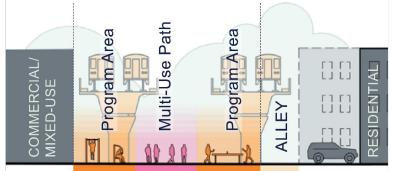
Mood 3

cta



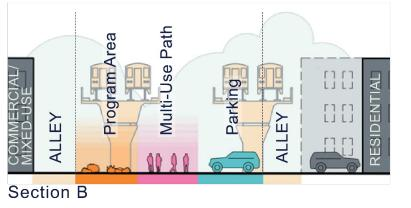


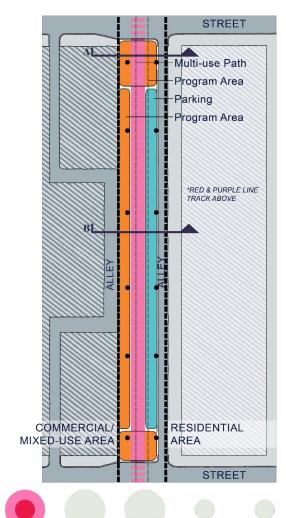




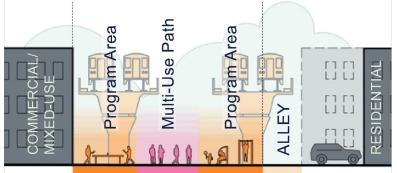
Section A

cta

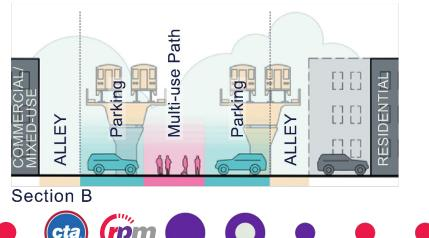


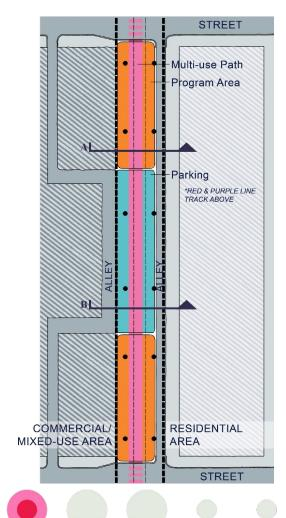




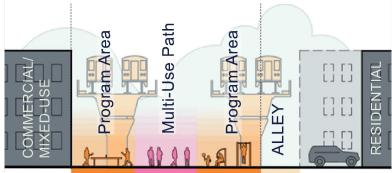


Section A

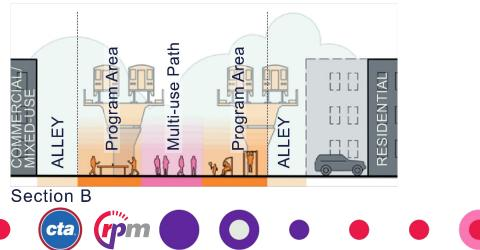


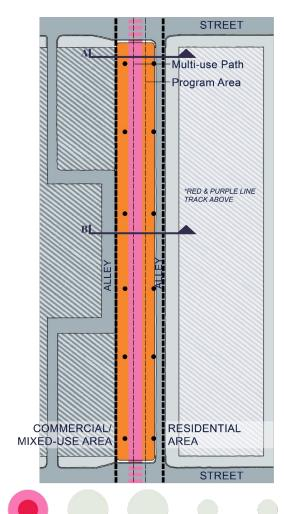


Layout Condition | 3



Section A






42

Tonight's Activities 0 $\bullet \quad \bullet$ cta.) m

Feedback and Next Steps | Handout



Cla

Sign in & Questionnaire

Please sign in and complete the questionnaire handout if you have not done so already!



Mood Board


With the provided sticky notes, please jot down any thoughts you have regarding each direction and put them on the board!



Program Elements & Layout

A variety of potential programs for this site have been identified. Please use the provided program stickers to identify where you would like to see these programs within the ten blocks of the site.

Don't see a program you would like to see? Please use the blank sticker and write in what program you would like to suggest.




Site Relationships

We want to know how you will access and use the site.

Please use the provided arrow stickers to show us how you plan to most often access the site.

Please use the provided sticky notes to share current uses and events in your neighborhood around the site.



Layout Conditions

These boards lay out the different options for the location of parking, program areas, pathways and bike ways.

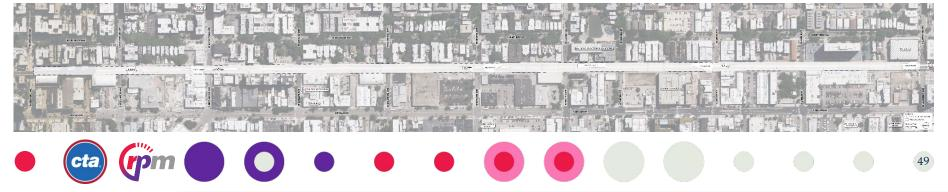
Please use the provided stickers to let us know your thoughts! *Place your dot on the sliding scale*: Strongly Disagree, Disagree, No Opinion, Agree, Strongly Agree

Feedback and Next Steps | Roll Plot



The large map shows each of the blocks within the modernization project.

Please use sticky notes and let us know where you think are areas of concern, opportunity or connection.



Stay Informed

Red & Purple Line Service Updates transitchicago.com/updates

Website: transitchicago.com/rpm

General Information: **RPM@transitchicago.com**

Construction Alerts @ Virtual Office Hours: transitchicago.com/rpmalerts



Email us: RPM@transitchicago.com

Call us: 331-303-2499 for a call back or CTA Customer Service: 888-YOUR-CTA

Visit us: 5137 N. Broadway -Monday - Thursday, 10 a.m. - 4 p.m.



