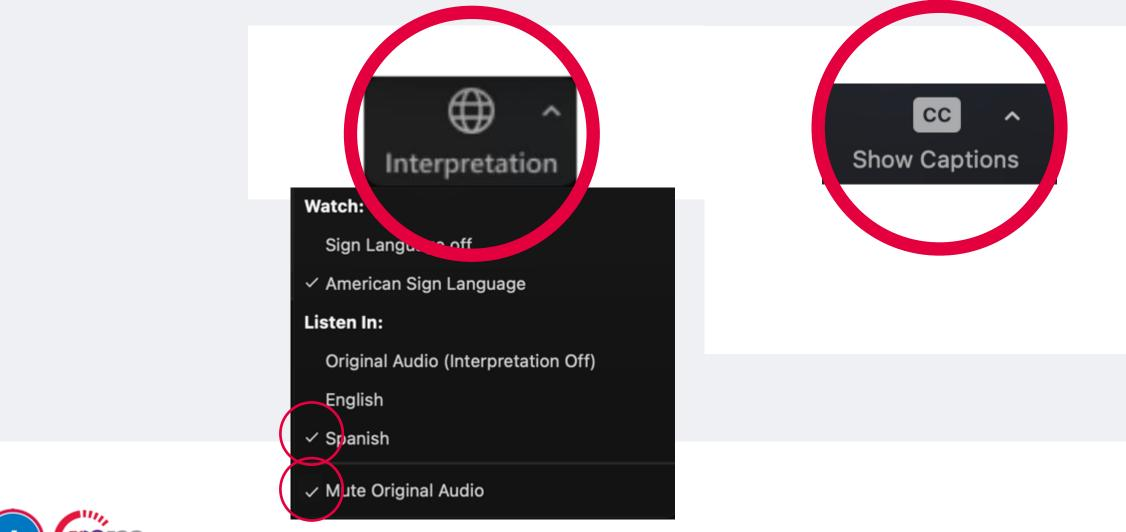


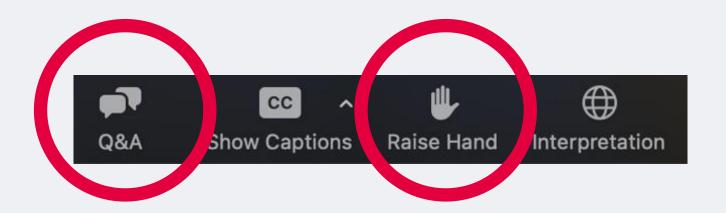
SETTINGS: Interpretation + Captioning



REMINDERS: Questions + Tech

Ask questions via Q&A panel


For tech support, click "Raise Hand"

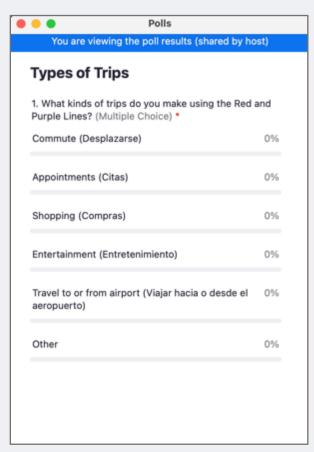






HOW TO: Zoom Polls





Sample Poll Window

Sample Results Window



PROJECT TEAM INTRODUCTIONS

Project Team Presenters



Leah Dawson Mooney
CTA
Director of Strategic
Planning and Policy



Sonali Tandon CTA Senior Manager, Strategic Planning



Christina Bader
CTA
Project Manager



Marissa Strassel

MUSE Community + Design
Senior Associate



Jacki Murdock **CDM Smith**Planner

MEETING PURPOSE

We are discussing how CTA is *investing in the future* of the Red and Purple Lines.

The purpose of this meeting is to:

- Share information
- Discuss study elements and outcomes
- Share our approach to engagement
- Gather feedback

Meeting the Moment, CTA's postpandemic action plan

transitchicago.com/meetingthemoment/



AGENDA

Overview & Timeline

Existing Conditions

Study Elements

Outreach & Engagement

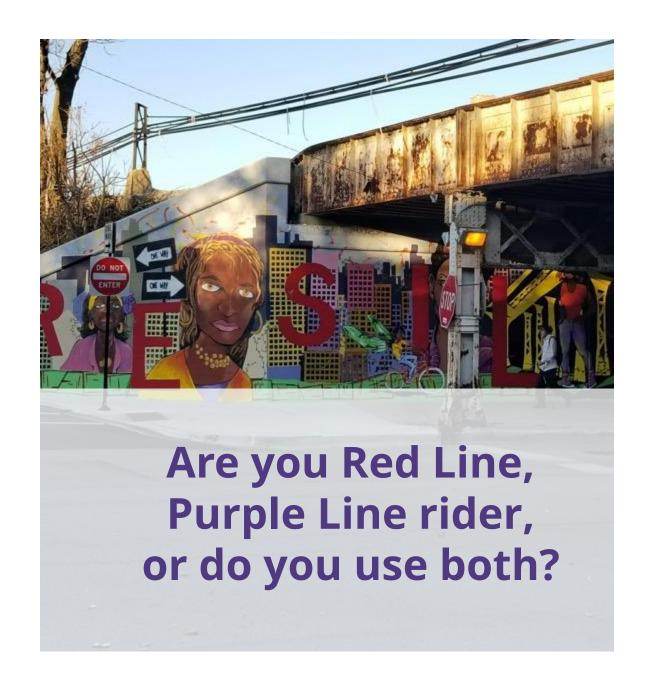
Questions + Answers

Next Steps









Overview



WHAT IS THE NEXT PHASES PLANNING STUDY?

- A program of Red Ahead
- Planning work to determine improvements focusing on three segments:

Evanston Branch

Thorndale to Howard

Addison to Sheridan

Concurrent with Phase One construction





Evanston Branch Thorndale to Howard Addison to Sheridan Metra Line & Stations CTA Bus Routes Pace Routes Municipalities

RED AHEAD PROGRAM

RED AHEAD

SUMMARY

A comprehensive initiative for modernizing and expanding Chicago's most-traveled rail line

GEOGRAPHY

Includes three major improvement projects on the Red and Purple Lines between Linden to 130th Street

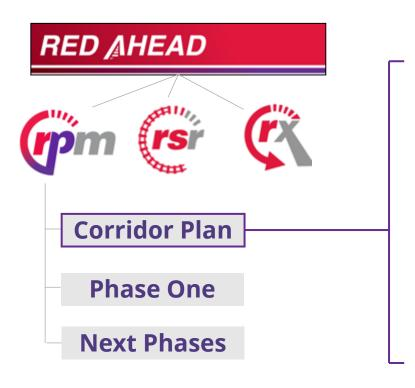
OUTCOMES

Projects are **mutually beneficial**—an improvement in one area of the Red Line benefits the entire Red Line.





RPM CORRIDOR PLANNING



Visioning

2009-2010: Identified the project's purpose and need for full RPM Corridor; community outreach

Environmental Review

2011-2013: Drafted documentation to apply for federal funding including community outreach

Outcome

Full modernization was determined as the preferred alternative, but the project would need to be broken up into phases

Goals – RPM Vision Study (2010)

Expand capacity

More trains with less crowding

Speed service

Fewer curves and better infrastructure

Improve reliability

More trains on-time

Improve accessibility

All stations accessible to people with disabilities

Build modern facilities

New wider stations, reliable infrastructure for future

Support economic development

More jobs and new development opportunities

Improve customer experience

Modern, quiet, and smooth ride

RPM PHASE ONE







Corridor Plan

Phase One

Next Phases




Largest capital improvement project in CTA history (\$2.2B)

 Completely rebuilding sections of the line to modernize and meet capacity demands

Currently under construction, project completion in 2025

- Red and Purple Bypass at Belmont completed in 2021
- Station and track reconstruction underway
- New signal system from Belmont to Howard



FTA CORE CAPACITY FUNDING

Federal funding opportunity aimed at increasing capacity of transit lines by at least 10%

CTA successfully **secured Core Capacity funding** for RPM Phase One

This study is necessary to support a successful pursuit of these funds







PLANNING FOR THE FUTURE

- We are planning for the next 100 years, not the current state
- Ridership trends
 demonstrate a need for
 increasing capacity and
 supporting investment
 and maintenance

October 2022 saw the biggest ridership in two years!



Throughout 2022, ridership has continued to climb as Chicagoans return to the office, events, and daily routines. This month we had our biggest ridership week of the year.

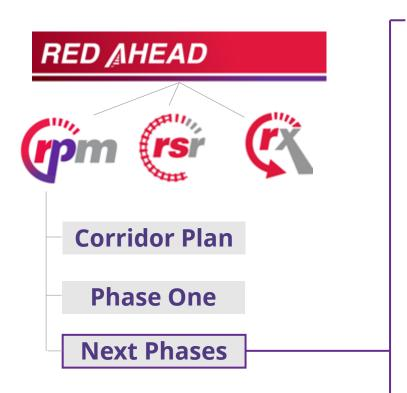
We appreciate your support and we continue to work on improvements to provide convenient, reliable service.





OVERVIEW AND GOALS





SUMMARY

A **planning study** that picks up where RPM Phase One leaves off and builds off previous planning

GEOGRAPHY

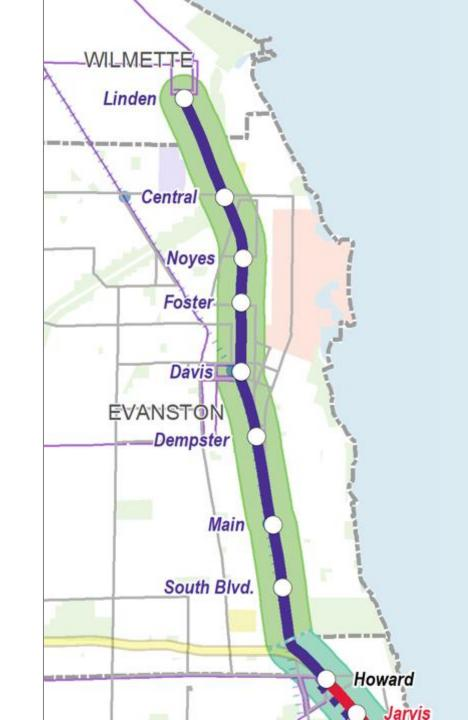
Evaluating the RPM corridor north of Addison station, excluding the Phase One segment

OUTCOMES

Include specific improvement recommendations for the next phases of RPM

STUDY AREA EVANSTON BRANCH

Evanston Branch





STUDY AREA THORNDALE to HOWARD

Thorndale to Howard





STUDY AREA ADDISON to SHERIDAN

Addison to Sheridan





WHY IT'S NEEDED

Red and Purple Lines run on structures built more than 90 years ago and are beyond their useful life = higher maintenance cost and slow travel speeds

Serves customers in stations built in the 1920's = cramped and not ADA accessible

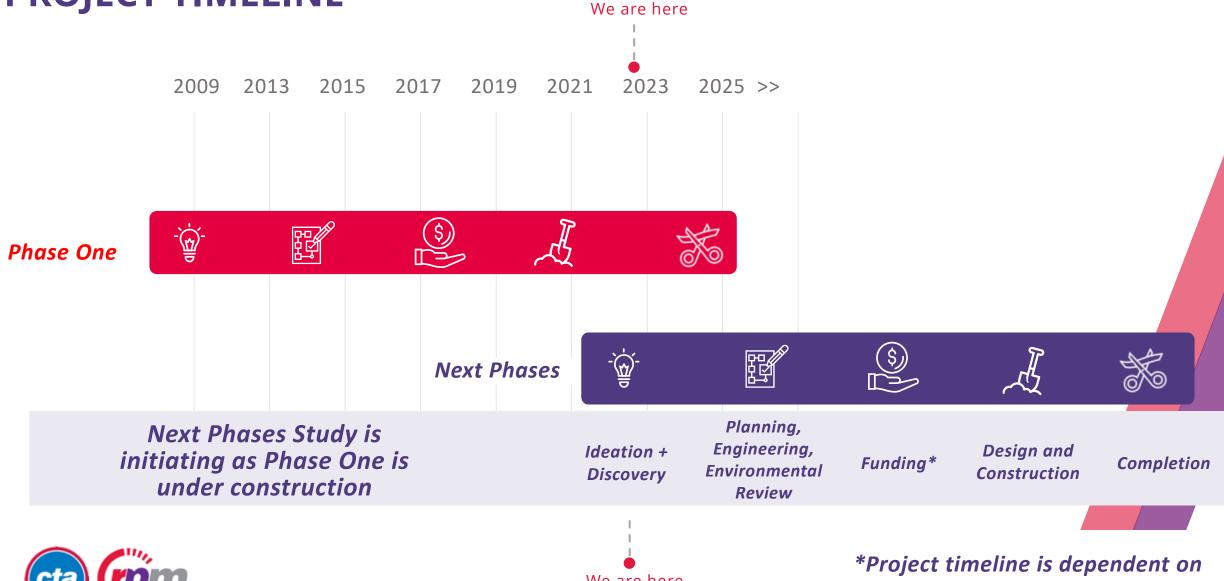
In the 5 years prior to COVID-19, there was a 40% increase in morning and evening ridership = crowding and less reliability

Provide 1 out of every 5 CTA train rides = great potential!



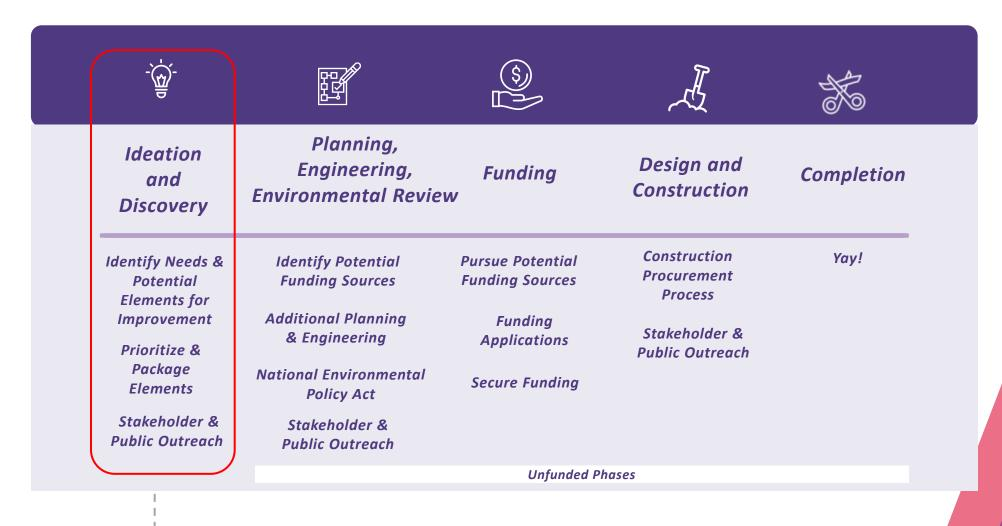


PROJECT TIMELINE





NEXT PHASES PROCESS









What kinds of trips do you make using the Red and Purple Lines?




Existing Conditions



EXISTING CONDITIONS

Evanston Branch

- With exception of a few stations, the Red and Purple Line stations and support structures in the study area are 90-100 years old.
- Most stations need complete reconstruction to lessen maintenance issues, provide modern amenities, and be more accessible
- Much of the infrastructure is at the end of its useful lifespan







Outcomes and Considerations



PROJECT ELEMENT TYPES

The outcome of the study will be a set of recommendations for improvements within the study area.



YARD CAPACITY

Available area for train storage



TERMINALS

Number of terminal tracks

Switch and track geometry



STATIONS

Modernization

Implementation of All Stations Accessibility Program (ASAP)

10-car (Red) and 8-car extensions (Purple)



SIGNALS

Type of system

System design



SPEED

Curve geometry
Infrastructure
condition



TRACTION POWER

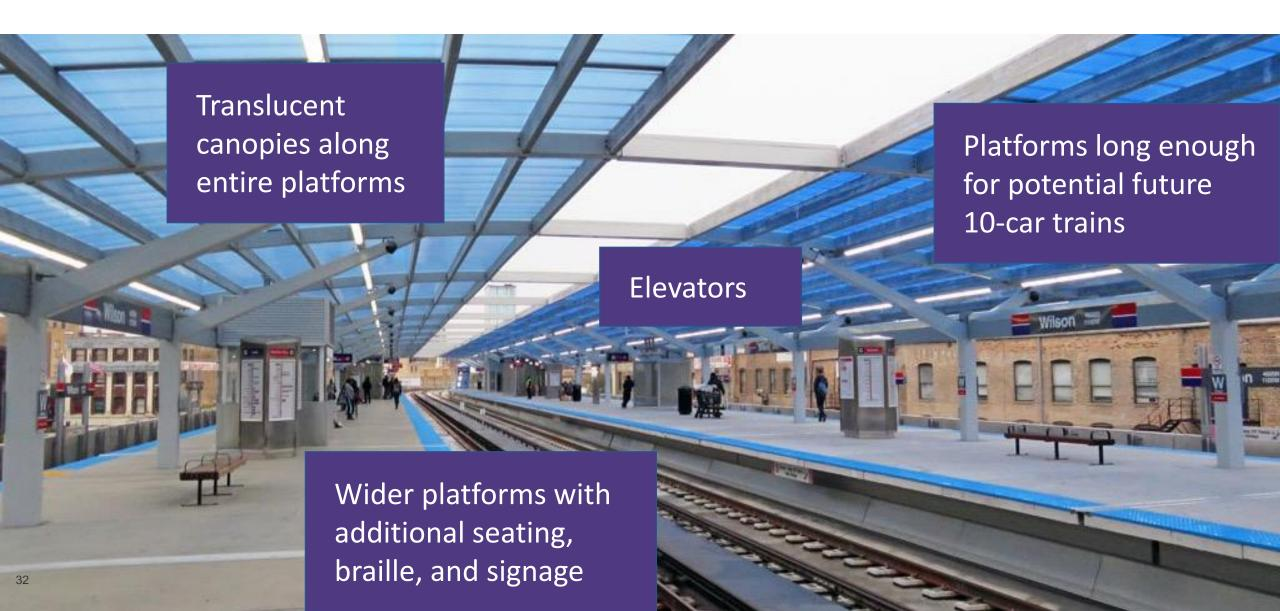
Upgrades



PREVIOUS EXAMPLE: WILSON STATION



EXAMPLE: WILSON STATION



PROJECT ELEMENTS Examples

Evanston Branch

Future improvements are carefully considered as they need to be done under a variety of constraints





CONSTRAINTS

- Managing three lines
- Station is surrounded by historic buildings





CONSTRAINTS

- Station physical conditions make accessibility upgrades infeasible without full station renovation.
- Historic elements to be considered.



Engagement



ENGAGEMENT TOUCHPOINTS



Stakeholder Meetings

January, February 2023



Virtual public meetings

March 2023

Round One Engagement



SurveySurvey to gather broader feedback



WebsiteRegular website updates





NEXT STEPS

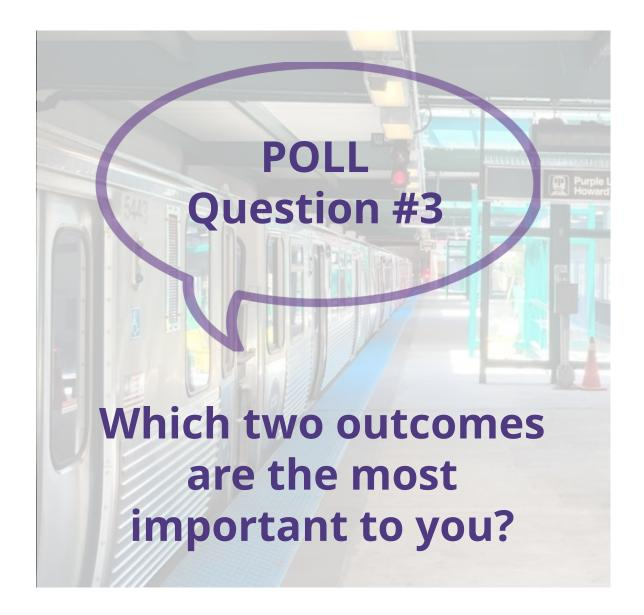


- Public input, along with technical analysis, will help inform potential study element improvements
- We will keep you informed as the project moves forward



Please share survey link!

www.transitchicago.com/rpm/next-phases/



Reliability

Speed of Trip

Frequency

Transfer Points between Red and Purple

Pedestrian and Cycling Paths Near Stations

Bus-to-Train Connections

Questions & Answers



STAY CONNECTED

Website and Survey

transitchicago.com/rpm/next-phases/

Email

rpmnextphases@transitchicago.com

For all things RPM

transitchicago.com/rpm

Social Media

@ctarpm

THANK YOU!

