




Red Line Extension Virtual Community Meeting December 2020

Thank you for joining us! The meeting will begin promptly at 6 pm.

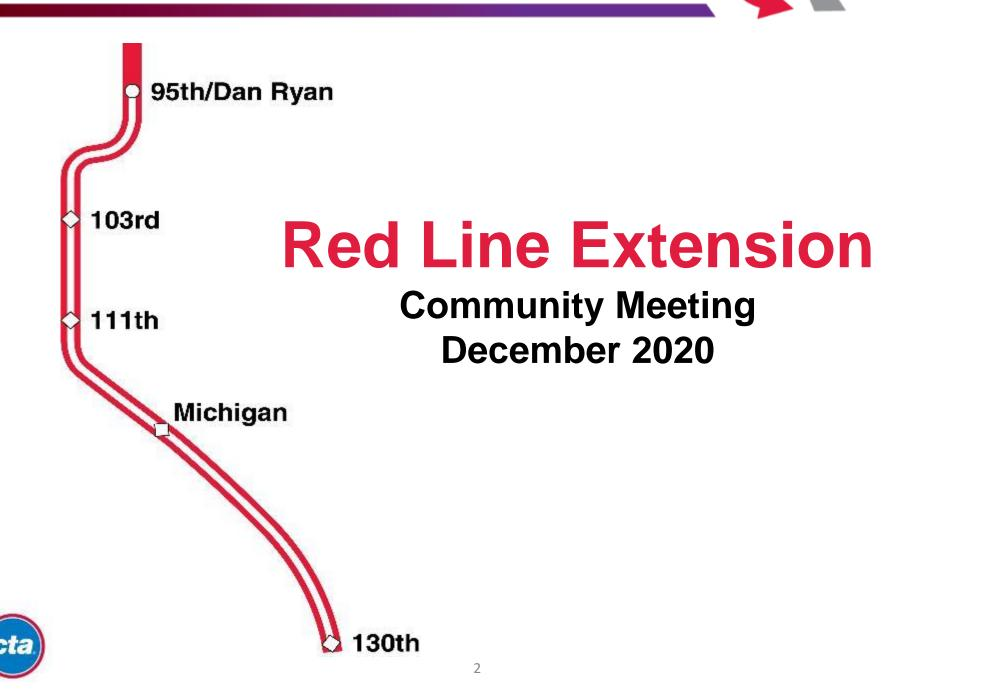
This meeting will be recorded and available online after the meeting at www.transitchicago.com/RLE and www.Facebook.com/CTARedExt



To switch to Spanish Audio, you <u>must</u> join the webinar through Zoom. Look for the interpretation icon in the toolbar.

Audio de la presentación disponible en español <u>solamente</u> con asistencia por Zoom. Busque el icono de interpretación.





Red Line Extension



To turn on captioning, click the icon in the Zoom toolbar



Audio de la presentación disponible en español

- 1. Busque el icono de interpretación en la barra de webinar de Zoom. Le mostramos el icono en esta diapositiva para ayudar a reconocerlo.
- 2. Haga clic en el icono y seleccione "Spanish" para escuchar al intérprete en la reunión.

Para escuchar al intérprete en español usted debe ingresar a la reunión a través del webinar de Zoom, no a través de Facebook o por teléfono.



Our Presenters

RED AHEAD





Barbara Stubblefield **Red Line** Outreach



Lilliane Webb **Red Line** Outreach



Marlise Fratinardo **CTA** Planning



Sonali Tandon **CTA Planning**



Melody Carvajal **Red Line** Outreach



Ammar Elmajdoub CTA Planning



Jasmine Gunn **Department of Planning and Development**



Teresa Fourcher Transit Supportive Development Plan



Mark Payne Transit Supportive Development Plan





- Virtual Meeting Format
- Project Overview and Benefits
- Recent Progress
- Federal Environmental Process
- Community Touchpoints
- Transit Supportive Development (TSD) Plan
- Engagement Website
- Questions & Answers

This meeting will be recorded and available online after the meeting at www.transitchicago.com/RLE and www.Facebook.com/CTARedExt



Michigan & 116th Station Conceptual Rendering



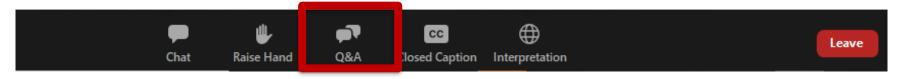
Red Line

Over Email:

<u>RedExtension@transitchicago.com</u>

If Joining by Zoom, use Q&A:

- At the bottom of the window, click **Q&A**.
- When you click on Q&A, a window will appear where you can type a question and see others' questions. A response will also be provided in the Q&A.



Questions left on Facebook or in the Zoom chat will **NOT** be responded to directly. CTA will view them but if you want an official response, **please use the project email or Q&A function.**

Answers will be posted to www.transitchicago.com/RLE/whats-new by the end of next week.



RED AHEAD

- Virtual Meeting Format
- Project Overview and Benefits
- Recent Progress
- Federal Environmental Process
- Community Touchpoints
- Transit Supportive Development (TSD) Plan

7

- Engagement Website
- Questions & Answers

This meeting will be recorded and available online after the meeting at www.transitchicago.com/RLE and www.Facebook.com/CTARedExt







Red Line Extension

- 5.6-mile extension
- Four new stations :
 - 103rd Street (near Eggleston)
 - 111th Street (near Eggleston)
 - Michigan Avenue (near 116th Street), and
 - 130th Street
- Park & Ride and bus connections at each new station
- Elevated tracks from 95th Street to 119th Street, then tracks run along the ground from 119th Street to 130th Street



Red Line Extension Preferred Alignment





Project Benefits

Equity by providing affordable rapid transit to historically underserved communities and improving mobility for transit-dependent residents and people with disabilities.

Connectivity and access to the entire city via the CTA network.



Conceptual rendering of what a Red Line Extension elevated station could look like.



RED AHEAD

Graphic of CTA's existing rail network along with four new proposed stations

Project Benefits

RED AHEAD





Conceptual renderings of what the new elevated station could look like.

Economic opportunity through connections to jobs, educational opportunities, housing and other services, as well as economic development on the City's Far South Side.

Frequent rail service will reduce commute times.

Sustainable transportation that helps contribute to improved air quality, reduces greenhouse gas emissions, and saves energy.



- Virtual Meeting Format
- Project Overview and Benefits
- Recent Progress
- Federal Environmental Process
- Community Touchpoints
- Transit Supportive Development (TSD) Plan
- Engagement Website
- Questions & Answers

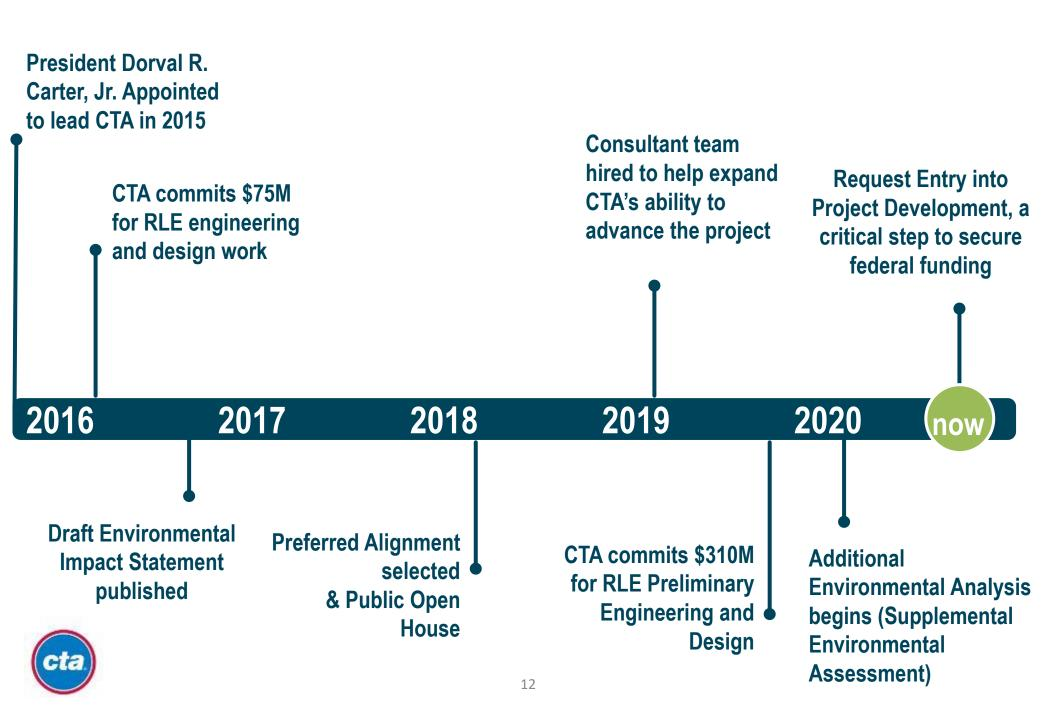
This meeting will be recorded and available online after the meeting at www.transitchicago.com/RLE and www.Facebook.com/CTARedExt



Michigan & 116th Station Conceptual Rendering







Design & Engineering Activities **RED** AHEAD

- Initiated project design and continued inter-agency and railroad coordination.
- Field survey work began along the proposed alignment in the fall of 2019 and will continue through late fall of 2020.
- Includes traffic counts, boundary surveys, noise/vibration measurements, archeological and historical surveying, and traffic observations.



Pictured: Field survey work near the Historic Roseland Pumping Station.





- Virtual Meeting Format
- Project Overview and Benefits
- Recent Progress
- Federal Environmental Process
- Community Touchpoints
- Transit Supportive Development (TSD) Plan
- Engagement Website
- Questions & Answers

This meeting will be recorded and available online after the meeting at www.transitchicago.com/RLE and www.Facebook.com/CTARedExt



Michigan & 116th Station Conceptual Rendering





130th Station Update



- 130th station proposed for north of 130th Street in 2016
- In 2017, a Chicago Housing Authority (CHA) demolition resulted in a new opportunity to locate the station south of 130th Street



- Prior to pursing the south location, CTA met with several partner agencies and community and resident stakeholder groups for input
- All were supportive of studying the location south of 130th Street



Altgeld Gardens



RED AHEAD

Forest Preserves of Cook County Beaubien Woods



Carver Military Academy





Supplemental Environmental Assessment (EA)

- Began in April 2020 to study new south location of the 130th station
- Completing additional data collection and environmental analysis
- Designing concepts and preliminary plans
- Assessing potential impacts and required mitigation measures

Public Hearing to present Supplemental EA

- Anticipated Fall 2021
- 30-day comment period

Final Environmental Impact Statement (EIS) and Record of Decision (ROD)



130th Station South Location



Traffic and Access Analysis

- 130th Street and Ellis Avenue intersection study
- Internal Altgeld Gardens roadways



Historic and Cultural Resources

- Altgeld Gardens Historic District
- Archaeological Reconnaissance Survey



Public Parks and Recreational Areas

• Beaubien Woods (Forest Preserves of Cook County)



Noise and Vibration

• Detailed analysis with field measurements



Environmental studies will determine the potential impacts and facilitate consideration of measures to mitigate those impacts

Red



- Project Overview and Benefits
- Recent Progress
- Federal Environmental Process
- Community Touchpoints



- Transit Supportive Development (TSD) Plan
- Engagement Website
- Questions & Answers




Michigan & 116th Station Conceptual Rendering



Potential Property Impacts

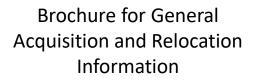
- Potentially impacted renters and property owners have already been contacted
 - Impacted people can email RedExtension@transitchicago.com with name, address and phone number for individual follow up
 - CTA does not plan to pursue acquisition of private property for the RLE Project until the environmental review is complete and project funding is secured
 - Information and resources at www.transitchicago.com/RLE/potential-propertydisplacements/
 - Customer service hotline: 1-888-YOUR-CTA Hearing Impaired/TTY: 1-888-CTATTY1 or 711 (relay)





FEDERAL TRANSIT

THE BACK PANEL OF THIS BROCHURE FOR





RED AHEAD

Sharing Project Updates







CTA staff sharing information at INVEST South/West kickoff event

An image from the Red Line Extension Project video released in August



ansitchicago.com/redext (cta)



An RLE Newsletter



The Red Line Extension Project Facebook page

New Engagement Site

RED AHEAD

Sign In | Register

Red Line Extension

Home About Engage Contact us



RLE will bring access, equity, and economic opportunity to the Far South Side by connecting people to direct and sustainable rail transit.



Welcome to CTA's Red Line Extension (RLE) community engagement site!

We're glad you're here. Please use this page to provide feedback, ask questions, and interact with your fellow community members about the ongoing RLE project initiatives!

If you're new to the RLE Project, we encourage you to click here to learn more.

At this time, we're currently your seeking input on the following two RLE initiatives:

Transit-Supportive Development Plan

Now through summer 2021, we're developing a Comprehensive Plan to help guide future development around the four new RLE rail stations. The Plan's development will rely on **YOUR** input as a community member to help determine the needs and priorities of the project area.

Not familiar with the plan? <u>Click here</u> to learn more. Share your thoughts and ideas on the TSD Plan using any of the feedback options listed below.

Environmental Analysis

At the same time, we're also completing the next phase of the RLE environmental review process, a Supplemental Environmental Assessment (EA). To learn more about the environmental review process and Supplemental EA, <u>click here</u>.

You can learn about both of these initiatives during our upcoming station area meetings in January & February 2021. Be sure to sign up by clicking on the meeting date links on this page! If you have a comment or question regarding the Supplemental EA, please submit using *only* the <u>Sond</u> <u>Us A Message</u> or <u>Ask Us A Question</u> options below.

Your voice is important, and we look forward to hearing from you!

sign	up for upcoming meetings!
Jan 27	130th Station Meeting
Feb	111th Station Meeting
Feb	103rd Station Meeting
Feb ××	Michigan Station Meeting
TSD	Plan Timeline

1st Community Meeting



Planning for Jobs & Training

- CTA is proactively engaging in how the project will support training and career opportunities
- Currently reviewing a comprehensive written workforce plan
- Planning future workforce outreach events:
 - career readiness
 - trades workshops
 - career information

23



Pictured: Workers in hard hats



Pictured: Workers preparing drawings



RED AHEAD





- Project Overview and Benefits
- Recent Progress
- Federal Environmental Process
- Community Touchpoints
- Transit Supportive Development (TSD) Plan
- Engagement Website
- Questions & Answers

This meeting will be recorded and available online after the meeting at www.transitchicago.com/RLE and www.Facebook.com/CTARedExt



Michigan & 116th Station Conceptual Rendering



• CTA working collaboratively with:





Red Line

• With funding from the Federal Transit Administration (FTA)









Transit-Oriented Development

 TOD places housing, businesses, and amenities, close to transit to create walkable communities and reduce reliance on cars.

What is *equitable* Transit-Oriented Development

• Ensures that a more vibrant, prosperous, healthy, and resilient community may be enjoyed by all residents, and in particular, those in disinvested communities.

Transit-Supportive Development

 Broader in scope and geographic area than TOD. Includes developing a vision for the whole project area to encourage development as part of a transit investment.




RED AHEAD

Red Line Extension

Every Chicagoan, no matter what side of the City they reside on, should have access to both our world-class transportation system and the recreational, housing, and environmental benefits that come with it. ..."

-Mayor Lori E. Lightfoot, City of Chicago





Plan can be found at: <u>chi.gov/etod</u>.

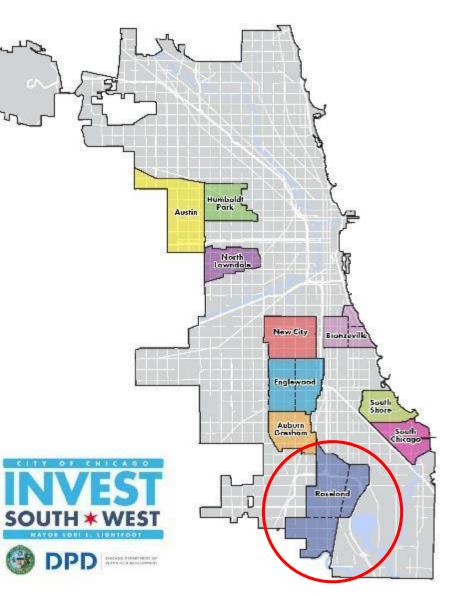




\$750 million in public funding over three years, seeking to leverage funding for new investment

Focus on **12 key commercial corridors** in 10 communities on the South and West Sides including the Greater Roseland and Pullman Neighborhoods

ISW supports infrastructure development, improved programming for residents and businesses, and policies that impact each of the community areas surrounding these corridors to create **lasting impact**.



RED AHEAD



RLE Transit-Supportive Development Plan**

INVEST South/West **

Riverdale CA Multimodal Transportation

Roseland LISC Quality-of-Life Planning

Roseland Medical District Planning**

Historic Preservation Study (Michigan Ave)**

Illinois Port District Master Plan

Metra Electric Station Upgrades

South Halsted Bus Corridor Enhancement Project

****** Department of Planning & Development Involvement







Transit-Supportive Development



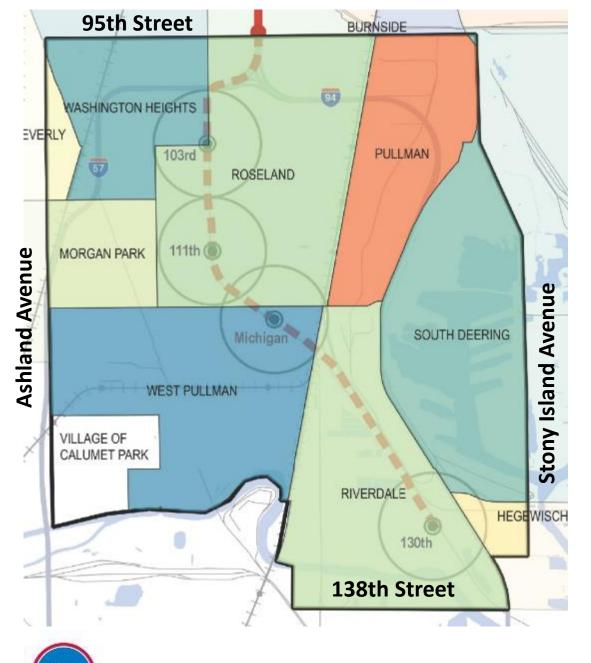


Transit-Supportive Development Plan Mini-Agenda

- Plan's goals and objectives
- Interactive polling questions.
- Four question on strengths, weakness, opportunities and constraints.
- Four questions on housing, commercial, retail, and jobs.
- Introduce the four "station areas"







The Plan will identify opportunities to:

RED AHEAD

- Encourage economic development
- Ensure continued affordability
- Engage private sector investment
- Foster multimodal connectivity and bike/pedestrian access

Transit-Supportive Development RED AHEAD





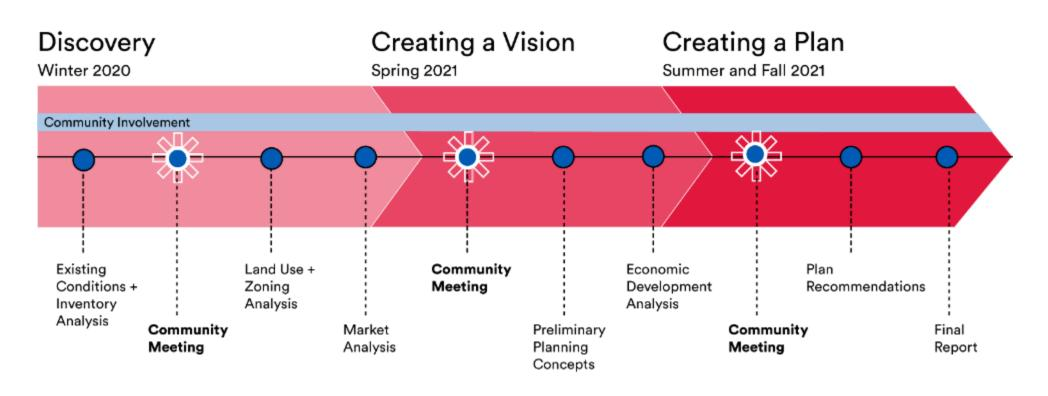
Outcomes of the Plan

- Create a community vision for redevelopment
- Identify potential funding sources and tools for future development
- Develop policy recommendations in collaboration with
 City of Chicago agencies (Planning and Development, Housing, Transportation, and others)
- Support a stronger ask for federal funding for the transit project



Red Line Extension

The planning process will include significant and continuous stakeholder engagement and public outreach in partnership with Department of Planning and Development





NOW: We want to hear from you.

Red Line Extension



Transit-Supportive Development **RED** AHEAD



What are the community's greatest strengths / mayores fortalezas from a development perspective? Pick up to 3.



Transit-Supportive Development **RED** AHEAD



What are the community's greatest needs / mayores necesidades from a development perspective?

Pick up to 3.





What discourages development/ desanima el desarrollo in your community? Pick up to 3.






What can help attract new investment / atraer nuevas inversiones and encourage development?

Pick up to 3.







Tell us more!

The next four questions will ask about the types of housing, commercial, retail, jobs, you would like to see in your community?





Housing

- 43,700 housing units
- 89% Single family homes and small multi-family buildings (up to 4 units)
- **11%** Buildings with 5+ units

Ownership

- 48% Owner Occupied
- 35% Renter Occupied
- 17% Vacant



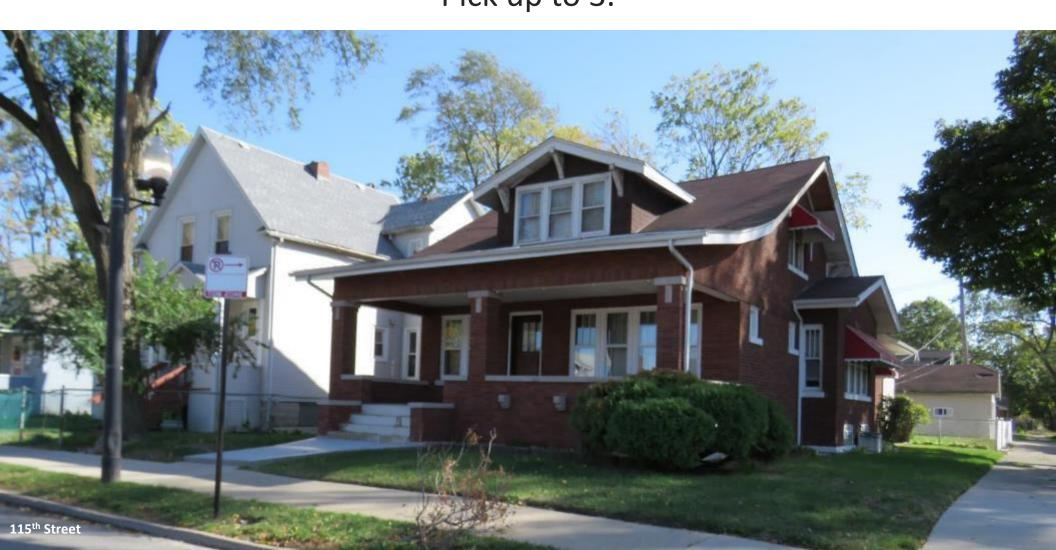
What type of housing / vivienda is most needed?

Pick up to 3.



Red Line Extension

What scale of housing / tamaño de la vivienda is desired? Pick up to 3.









Commercial Corridors

- 95th Street
- 103rd Street
- 111th Street
- 119th Street
- Michigan Avenue
- Halsted Street

Job Centers

43

- Manufacturing/Pullman Park
- Illinois International Port District

Red Line Extension

What types of businesses / negocios would you like to see?

Pick up to 3.



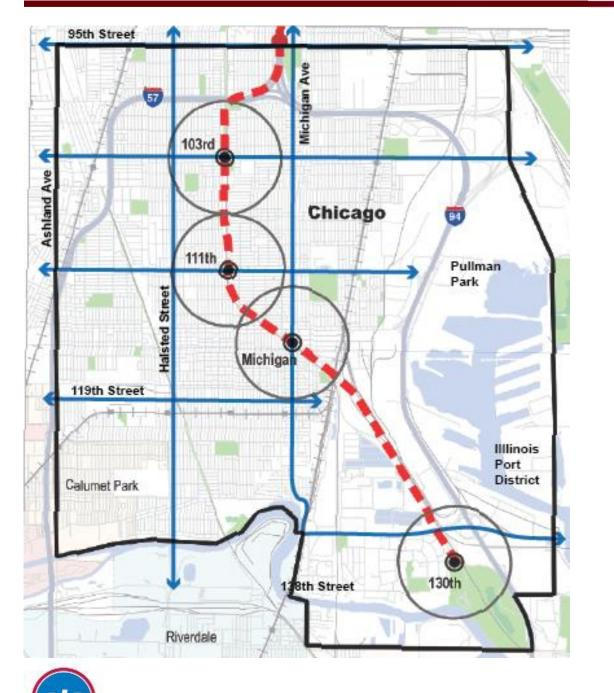


What types of jobs / tabajos are needed? Pick up to 3.







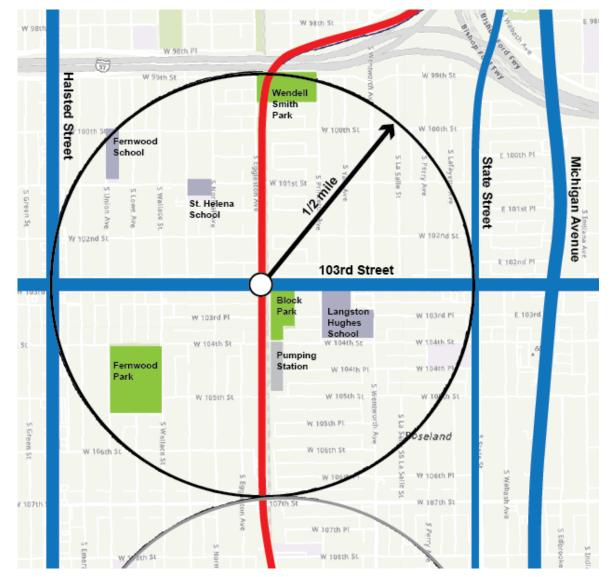


46

Station Areas

In mid to late January the CTA will host individual public meetings for each station area. These meetings will be open to the public. Individuals with vested interest in the areas will be strongly encouraged to attend and agenda for each meeting will be clear, that topics will focus on the specific station are.





103rd Street Station Area

- Commercial Corridors
 - Halsted Avenue
 - Michigan Avenue
 - 103rd Street
- Land Uses
 - Mostly Single-Family
 Homes
- Amenities
 - Langston Hughes
 Elementary School
 - Fernwood Park



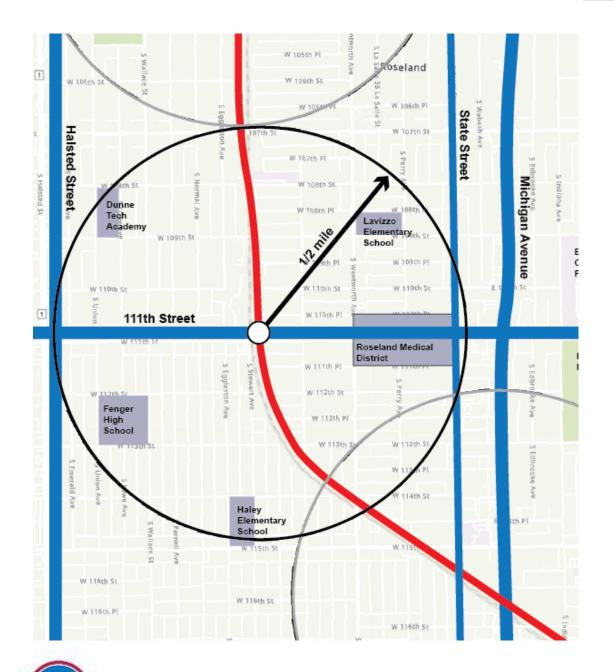


Red Line Extension

Ê







111th Street Station Area

- Commercial Corridors
 - Halsted Avenue
 - Michigan Avenue
 - 111th Street
 - Connections to Pullman
 Park and Pullman National
 Monument
- Land Uses
 - Mostly Single-Family
 Homes with a mix of light
 industrial and institutional
- Amenities
 - Roseland Medical District
 - Fenger High School
 - Several elementary schools



Red Line Extension



Transit-Supportive Development

RED AHEAD






Michigan Avenue Station Area

- Commercial Corridors
 - Michigan Avenue
 - 115th Street
 - 119th Street
- Land Uses
 - Commercial and civic corridors and nodes
- Amenities
 - Palmer Park
 - Roseland Health Center
 - Curtis Elementary School
 - Senior Housing

Transit-Supportive Development



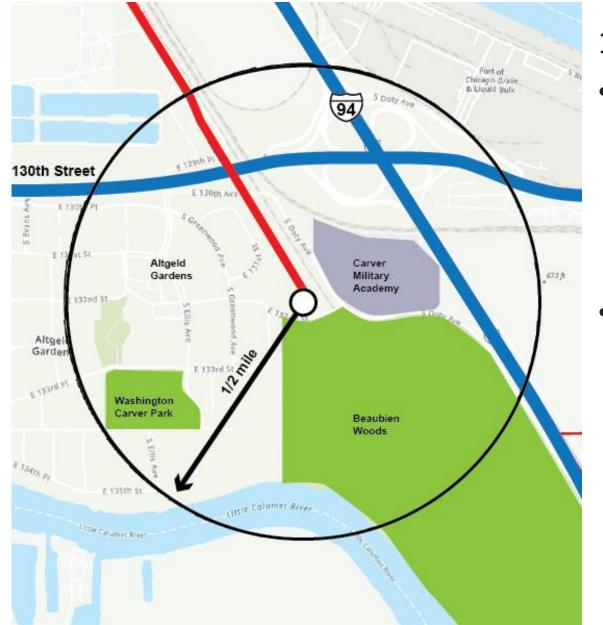












130th Street Station Area

- Land Uses
 - Multi-family Housing
 - Forest Preserve
 - Industrial and Metropolitan
 Water Reclamation District
- Amenities
 - Beaubien Woods
 - Washington Carver Park
 - Carver Military Academy
 - Altgeld Gardens and new
 Family Resource Center
 - TCA Health Clinic

53

Transit-Supportive Development



Red Line Extension





What is your vision for Transit-Supportive Development in your community?

Please type your response in the chat box.

¿Cuál es su <mark>visión</mark> para el desarrollo de apoyo al tránsito en su comunidad?

Escriba su respuesta en la sección de comentarios.





- Virtual Meeting Format
- Project Overview and Benefits
- Recent Progress
- Federal Environmental Process
- Community Touchpoints
- Transit Supportive Development (TSD) Plan
- Engagement Website



Questions & Answers

This meeting will be recorded and available online after the meeting at www.transitchicago.com/RLE and www.Facebook.com/CTARedExt



Michigan & 116th Station Conceptual Rendering



New Engagement Site

RED AHEAD

Sign In | Register

Red Line Extension

Home About Engage Contact us



RLE will bring access, equity, and economic opportunity to the Far South Side by connecting people to direct and sustainable rail transit.



Welcome to CTA's Red Line Extension (RLE) community engagement site!

We're glad you're here. Please use this page to provide feedback, ask questions, and interact with your fellow community members about the ongoing RLE project initiatives!

If you're new to the RLE Project, we encourage you to click here to learn more.

At this time, we're currently your seeking input on the following two RLE initiatives:

Transit-Supportive Development Plan

Now through summer 2021, we're developing a Comprehensive Plan to help guide future development around the four new RLE rail stations. The Plan's development will rely on **YOUR** input as a community member to help determine the needs and priorities of the project area.

Not familiar with the plan? <u>Click here</u> to learn more. Share your thoughts and ideas on the TSD Plan using any of the feedback options listed below.

Environmental Analysis

At the same time, we're also completing the next phase of the RLE environmental review process, a Supplemental Environmental Assessment (EA). To learn more about the environmental review process and Supplemental EA, <u>click here</u>.

You can learn about both of these initiatives during our upcoming station area meetings in January & February 2021. Be sure to sign up by clicking on the meeting date links on this page! If you have a comment or question regarding the Supplemental EA, please submit using *only* the <u>Sond</u> <u>Us A Message</u> or <u>Ask Us A Question</u> options below.

Your voice is important, and we look forward to hearing from you!

JIEN	up for upcoming meetings!
Jan 27	130th Station Meeting
Feb	111th Station Meeting
Feb	103rd Station Meeting
Feb	Michigan Station Meeting
TSD	Plan Timeline

1st Community Meeting





For a tutorial on how to use the engagement site, please view the video on the RLE Facebook page at the following link:

facebook.com/CTARedExt/



New Engagement Site

How to access:

- RLE webpage on CTA website: transitchicago.com/RLE
- Directly: transitchicago.com/RLE/engage

Contact us: RedExtension@transitchicago.com



RED AHEAD





- 130th Station: January 27, 2021
- 111th Station: February 2, 2021
- 103rd Station: February 9, 2021
- Michigan Station: February 16, 2021

*All meetings will be held from 6:00 pm – 7:30 pm *Please sign up at <u>transitchicago.com/RLE/engage</u>



RED AHEAD



- Virtual Meeting Format
- Project Overview and Benefits
- Recent Progress
- Federal Environmental Process
- Community Touchpoints
- Transit Supportive Development (TSD) Plan
- Engagement Website
- Questions & Answers



This meeting will be recorded and available online after the meeting at www.transitchicago.com/RLE and www.Facebook.com/CTARedExt



Michigan & 116th Station Conceptual Rendering







95th/Dan Ryan

103rd

111th

Michigan

Thank you! #RLEReady

Facebook.com/CTARedExt transitchicago.com/RLE/engage <u>RedExtension@transitchicago.com</u>

Customer service hotline: 1-888-YOUR-CTA Hearing Impaired/TTY: 1-888-CTATTY1 or 711 (relay)



130th